

New Query

Transfer History Value Map **Glossary**

Parcel Number: 70-196-25 Inactive:Y Lien Date:01/01/2009 Owner: ALAMEDA BRIDGESIDE SHOPPING

CENTER LLC

Property Address: 2523 BLANDING AVE, ALAMEDA, CA 94501-1505 💑




Economic Unit | Parcel History

Mailing Name		Historical Mailing Address	Document Date	Document Number	Parcel Count	Use
ALAMEDA BRIDGESIDE SHOPPING CENTER LLC c/o PROPERTY TAX DEPARTMENT	<u>List</u> <u>Owners</u>	P.O.BOX 790830 , SAN ANTONIO, TX 78279	11/10/2005	ASSR- 893875	<u>8</u>	3700
ALAMEDA BRIDGESIDE SHOPPING CENTER LLC	<u>List</u> <u>Owners</u>	950 W MALL SQ STE 215, ALAMEDA, CA 94501-7596	02/03/2004	2004- 47995	1	3700
ALAMEDA BRIDGESIDE SHOPPING CENTER LLC	<u>List</u> <u>Owners</u>	950 W MALL SQ STE 215, ALAMEDA, CA 94501-7596	02/03/2004	2004- 47993	1	3700
ALAMEDA BRIDGESIDE SHOPPING CENTER LLC c/o DEVELOPMENT SVCS DIR	<u>List</u> <u>Owners</u>	950 W MALL SQ STE 215, ALAMEDA, CA 94501-7596	12/31/2003	2003- 748870	2	3700
COMMUNITY IMPROVMENT COMM OF THE CITY OF ALAMEDA c/o ZENDA JAMES	<u>List</u> <u>Owners</u>	2263 SANTA CLARA AVE , ALAMEDA, CA 94501-4477	07/22/2003	2003- 425119	2	3700
IRES CALIFORNIA INC c/o 4264 ROCKRIDGE PLACE	<u>List</u> <u>Owners</u>	W VANCOUVER BC V7W 2Y4 CANADA FORGN	10/31/1991	1991- 292026	2	3700
TAYLOR WOODROW OF CALIFORNIA c/o FIXED ASSETS DEPT	<u>List</u> <u>Owners</u>	180 GRAND AVE , OAKLAND, CA 94612-3741	03/01/1975	TRAN- 91785	1	3700

All information on this site is to be assumed accurate for property assessment purposes only, and is based upon the Assessor's knowledge of each property. Caution is advised for use other than its intended purpose.

> The Alameda County Intranet site is best viewed in Internet Explorer Version 5.5 or later. Click here for more information regarding supported browsers.



New Query

History Value Transfer Map Glossary

Parcel Number:70-196-26 Inactive:Y Lien Date:01/01/2009 Owner:ALAMEDA BRIDGESIDE SHOPPING

CENTER LLC

Property Address: 2741 BLANDING AVE, ALAMEDA, CA 94501 💑


Economic Unit | Parcel History

Mailing Name		Historical Mailing Address	Document Date	Document Number	Parcel Count	Use
ALAMEDA BRIDGESIDE SHOPPING CENTER LLC c/o PROPERTY TAX DEPARTMENT	<u>List</u> <u>Owners</u>	P.O.BOX 790830 , SAN ANTONIO, TX 78279	11/10/2005	ASSR- 893875	<u>8</u>	<u>3700</u>
ALAMEDA BRIDGESIDE SHOPPING CENTER LLC c/o DEVELOPMENT SVCS DIR	<u>List</u> <u>Owners</u>	950 W MALL SQ STE 215, ALAMEDA, CA 94501-7596	12/31/2003	2003- 748870	2	3700
COMMUNITY IMPROVEMENT COMM OF THE CITY OF ALAMEDA c/o ZENDA JAMES	<u>List</u> <u>Owners</u>	2263 SANTA CLARA AVE , ALAMEDA, CA 94501-4477	07/22/2003	2003- 425119	2	3700
IRES CALIFORNIA INC c/o 4264 ROCKRIDGE PLACE	<u>List</u> <u>Owners</u>	W VANCOUVER BC V7W 2Y4 CANADA FORGN	10/31/1991	1991- 292026	2	3700
TAYLOR WOODROW OF CALIFORNIA	<u>List</u> <u>Owners</u>	333 3RD ST , SAN FRANCISCO, CA 94107-1240	03/01/1975	TRAN- 91786	1	3700

All information on this site is to be assumed accurate for property assessment purposes only, and is based upon the Assessor's knowledge of each property. Caution is advised for use other than its intended purpose.

The Alameda County Intranet site is best viewed in Internet Explorer Version 5.5 or later.

Click here for more information regarding supported browsers.



New Query

History	Value	Transfer	Мар	Glossary
---------	-------	----------	-----	----------

Parcel Number:70-196-27-1 Inactive:Y Lien Date:01/01/2009 Owner:ALAMEDA BRIDGESIDE SHOPPING

CENTER LLC

Property Address: TILDEN WAY, ALAMEDA, CA 94501


Parcel History

Mailing Name		Historical Mailing Address	Document Date	Document Number	 Parcel Count	Use
ALAMEDA BRIDGESIDE SHOPPING CENTER LLC c/o PROPERTY TAX DEPARTMENT	<u>List</u> <u>Owners</u>	P.O.BOX 790830 , SAN ANTONIO, TX 78279	11/10/2005	ASSR- 893875	<u>8</u>	3000
ALAMEDA BRIDGESIDE SHOPPING CENTER LLC c/o REGENCY CENTERS	<u>List</u> <u>Owners</u>	1850 MT DIABLO BLVD STE 225, WALNUT CREEK, CA 94596-4491	12/30/2003	2003- 744088	1	3000

All information on this site is to be assumed accurate for property assessment purposes only, and is based upon the Assessor's knowledge of each property. Caution is advised for use other than its intended purpose.

The Alameda County Intranet site is best viewed in Internet Explorer Version 5.5 or later.

Click <u>here</u> for more information regarding supported browsers.



New Query

History Value Transfer Map Glossary

Parcel Number:70-196-28 Inactive:Y Lien Date:01/01/2009 Owner:ALAMEDA BRIDGESIDE SHOPPING

CENTER LLC

Property Address: BLANDING AVE, ALAMEDA, CA 94501


Parcel History

Mailing Name		Historical Mailing Address	Document Date	Document Number	 Parcel Count	Use
ALAMEDA BRIDGESIDE SHOPPING CENTER LLC c/o REGENCY CENTERS	<u>List</u> <u>Owners</u>	P.O. BOX 790830 , SAN ANTONIO, CA 78279	11/10/2005	ASSR- 893875	<u>8</u>	3700
ALAMEDA BRIDGESIDE SHOPPING CENTER LLC c/o REGENCY CENTERS	<u>List</u> <u>Owners</u>	1850 MT DIABLO BLVD STE 225, WALNUT CREEK, CA 94596-4491	03/19/2004	2004- 117970	1	<u>3700</u>
CITY OF ALAMEDA c/o CITY MANAGER	<u>List</u> <u>Owners</u>	2263 SANTA CLARA AVE , ALAMEDA, CA 94501-4477	02/03/2004	2004- 47996	1	<u>3700</u>
CITY OF ALAMEDA c/o CITY MANAGER	<u>List</u> <u>Owners</u>	2263 SANTA CLARA AVE , ALAMEDA, CA 94501-4477	02/03/2004	2004- 47994	1	<u>3700</u>
CITY OF ALAMEDA c/o CITY MANAGER	<u>List</u> <u>Owners</u>	2263 SANTA CLARA AVE , ALAMEDA, CA 94501-4477	10/15/1975	1975- 150487	<u>2</u>	3700

All information on this site is to be assumed accurate for property assessment purposes only, and is based upon the Assessor's knowledge of each property. Caution is advised for use other than its intended purpose.

The Alameda County Intranet site is best viewed in Internet Explorer Version 5.5 or later.

Click here for more information regarding supported browsers.



New Query

History Value Transfer Map Glossary

Parcel Number:70-196-45 Inactive:N Lien Date:01/01/2009 C

Owner: CREA BRIDGESIDE LLC

Property Address: 2523 BLANDING AVE, ALAMEDA, CA 94501

Current Mailing Address as of 02/01/2010: CREA BRIDGESIDE LLC, c/o MARVIN F. POER & CO., 18818 TELLER AVE STE 277, IRVINE, CA 92612

Parcel History

Mailing Name	_	Historical Mailing Address	Document Date	Document Number	Parcel Count	Use
CREA BRIDGESIDE LLC	<u>List</u> <u>Owners</u>	100 WILSHIRE BLVD # 700, SANTA MONICA, CA 90401- 3602	05/14/2007	2007- 186050	<u>3</u>	3700
ALAMEDA BRIDGESIDE SHOPPING CENTER LLC c/o PROPERTY TAX DEPARTMENT	<u>List</u> <u>Owners</u>	P.O.BOX 790830 , SAN ANTONIO, TX 78279-0830	11/10/2005	ASSR- 893875	<u>8</u>	3700

All information on this site is to be assumed accurate for property assessment purposes only, and is based upon the Assessor's knowledge of each property. Caution is advised for use other than its intended purpose.

The Alameda County Intranet site is best viewed in Internet Explorer Version 5.5 or later.

Click here for more information regarding supported browsers.

ALPHA BETA 3/26/10 10:19 AM

Activities Report	t	Go	KER HOME MANAGE PROJE	CTS REPORTS SEARCH LOGOUT
ALPHA BETA (T	0600100060) - MAP TH	S SITE		OPEN - SITE ASSESSMENT
2691 BLANDING ALAMEDA , CA ALAMEDA COU VIEW PRINTABLE C	94501 A	CTIMTIES REPORT PUBLIC WEBPAGE SITE	CLEANUP OVERSIGHT AG ALAMEDA COUNTY LOP (SAN FRANCISCO BAY RW	
ACTIVITIES RE	PORT ACTIVITY TYP	E FILTER: Show All Activities	Go	* INDICATES A REVISED DUE DATE
SCHEDULE I	NEW REGULATORY ACTIO	N SCHEDULE NE	W COMPLIANCE RESPONSE	SCHEDULE RECURRING
ACTION TYPE	ACTION	ACTION DATE	RECEIVED / ISSUE DATE	ACTION DESCRIPTION
LEAK ACTION	Leak Discovery	12/28/1987		
LEAK ACTION	Leak Reported	12/28/1987		
LEAK ACTION	Leak Stopped	12/28/1987		

LOGGED IN AS PKHATRI CONTACT GEOTRACKER HELP

ALPHA BETA 3/26/10 10:21 AM

Facility / Site Address	Go	GEOTRACKER HOME MANAGE PROJECT	TS REPORTS SEARCH LOGOUT
ALPHA BETA (T0600100060) - MAP THIS SITE			OPEN - SITE ASSESSMENT
2691 BLANDING AVE ALAMEDA, CA 94501 ALAMEDA COUNTY VIEW PRINTABLE CASE SUMMARY FOR THIS SITE	ACTIVITIES REPORT PUBLIC WEBPAGE	CLEANUP OVERSIGHT AGENCIE: ALAMEDA COUNTY LOP (LEAD) · SAN FRANCISCO BAY RWQCB (R	- CASE #: 01-0066
FACILITY / SITE ADDRESS			✓ Save Changes
THIS IS A "TEST PROJE	ECT" (WILL BE EXCLUDED FROM P.	JBLIC SEARCH / REPORTS AND REGULATOR F	REPORTS)
PROJECT NAME ALPHA BETA			THE PROFEST IS A DECIDENCE
			THIS PROJECT IS A RESIDENCE
2691 STREET NAME / LOCATION BLANDING AVE			BUILDING #
CITY ALAMEDA		CA 2IP 94501	COUNTY Alameda
CROSS STREET NAME			
FIELDS CALCULATED BASED ON LATITUDE /	ONOTUDE		
GW BASIN NAME		RSHED NAME	COUNTY
Santa Clara Valley - East Bay Plain (2-9.04		Bay - East Bay Cities (20420)	Alameda
	SPELL CH	<u>ECK</u>	

LOGGED IN AS PKHATRI

ALPHA BETA 3/26/10 10:22 AM

Project Information	Go	GEOTRACKER HOME MANAGE PROJECTS REPORTS SEARCH LOGOU
ALPHA BETA (T0600100060) - MAP THIS SITE		OPEN - SITE ASSESSMENT
2691 BLANDING AVE ALAMEDA , CA 94501 ALAMEDA COUNTY VIEW PRINTABLE CASE SUMMARY FOR THIS SITE	ACTIVITIES REPORT PUBLIC WEBPAGE	CLEANUP OVERSIGHT AGENCIES ALAMEDA COUNTY LOP (LEAD) - CASE #: 01-0066 SAN FRANCISCO BAY RWQCB (REGION 2) - CASE #: 01-0066
PROJECT INFORMATION	PROJECT STATUS HISTORY	✓ Save Changes
SITE TYPE LUST Cleanup Site FUNDING FOR CLEANUP	STATUS Open - Site Assessment FILE LOCATION	STATUS DATE 11/4/1987 RP IDENTIFICATION RP ID DATE
HUMAN HEALTH EXPOSURE - INFO CONTROLLED? DATE	GROUNDWATER MIGRATION - INFO CONTROLLED? DATE	FINAL REMEDY FOR CLEANUP SELECTED? DATE IMPLEMENTED? DATE
SITE HISTORY (PUBLIC)		
CLEANUP OVERSIGHT AGENCIES CASE NUMB 01-0066 01-0066	ER CLEANUP OVERSIGHT AGENCY ALAMEDA COUNTY LOP SAN FRANCISCO BAY RWQCB (REGION 2)	LEAD LEAD DATE END DATE 11/4/1987
	ATTTUDE/LONGITUDE INFORMATION MUST BE IN THE LATITUDE 37.76857 CLICK HERE TO RE-POSITION THIS	9 50
	SPELL CHE	CK

LOGGED IN AS PKHATRI CONTACT GEOTRACKER HELP

ALPHA BETA 3/26/10 10:20 AM

Project Summary Go GEOTRACKER HOME | MANAGE PROJECTS | REPORTS | SEARCH | LOGOUT ALPHA BETA (T0600100060) - MAP THIS SITE OPEN - SITE ASSESSMENT 2691 BLANDING AVE **CLEANUP OVERSIGHT AGENCIES ACTIVITIES REPORT** ALAMEDA, CA 94501 ALAMEDA COUNTY LOP (LEAD) - CASE #: 01-0066 ALAMEDA COUNTY **PUBLIC WEBPAGE** SAN FRANCISCO BAY RWQCB (REGION 2) - CASE #: 01-0066 VIEW PRINTABLE CASE SUMMARY FOR THIS SITE PROJECT INFO SITE TYPE LUST CLEANUP SITE **STATUS** STATUS DATE OPEN - SITE ASSESSMENT 11/4/1987 CONTACTS THERE ARE CURRENTLY NO CONTACTS ASSOCIATED WITH THIS PROJECT

LOGGED IN AS PKHATRI

CONTACT GEOTRACKER HELP

ALPHA BETA 3/26/10 10:23 AM

Risk Information	Go	GEOTRACKER HOME	E MANAGE PROJECTS REPORTS SEARCH LOGOUT
ALPHA BETA (T0600100060) - MAP THIS SITE			OPEN - SITE ASSESSMENT
2691 BLANDING AVE ALAMEDA , CA 94501 ALAMEDA COUNTY VIEW PRINTABLE CASE SUMMARY FOR THIS SITE	ACTIMITIES REPORT PUBLIC WEBPAGE	ALAMEDA CO	ERSIGHT AGENCIES UNTY LOP (LEAD) - CASE #: 01-0066 CO BAY RWQCB (REGION 2) - CASE #: 01-0066
RISK INFORMATION			✓ Save Changes
	TAMINANT(S) OF CONCERN OLINE		<u>INTERNAL PRIORITY</u> (OPTIONAL)
REDEVELOPMENT PLANNED - INFO YES NO BENEFICIAL USE NONE SPECIFIED MEDIA OF CONCERN NONE SPECIFIED YULNERABILITY BASIS		CURRENT LAND USE NONE SPECIFIED	
ADDITIONAL RISK DESCRIPTION (IF NEEDED)			
# IMPACTED DRINKING WATER WELLS WELL IMPACT DESCRIPTION	DRINKING WATER SUPPLY SHUT D YES NO	THERE ARE 0	DHS SUPPLY WELLS WITHIN 1/2 MILE OF THIS SITE (INCLUDING SITE BUFFER)
12/28/1987		RELEASE DESCRIPTION	
STOP DATE 12/28/1987 DISCHARGE DATE STOP METHOD DISCHARGE CAUSE STRUCTURAL FAILURI	<u>DISCHARGE SOURCE</u> E TANK	DISCHARGE DESCRIPTION	
DISCOVERED DATE 12/28/1987 HOW DISCOVERED TANK CLOSURE		HOW DISCOVERED DESCRIPT	ion .
QUANTITY (GALLONS) HAZMAT INC	IDENT FILED WITH OES?		IS A VAPOR RELEASE?
	SPELL	CHECK	

LOGGED IN AS PKHATRI CONTACT GEOTRACKER HELP

DELETE 04/08 10600100060

132 Pierpont Avenue Suite 200 Salt Lake City, Utah 84:01 Tel 801 521-6186

Consulting Founder Ropert A. Fowler, AIA

Frank in T. Ferguson, FAIA Edward Joe Ruben, AIA Kenneth E. Louder, AIA Kip K. Harris, A.A. M Louis Ulrich, AIA Christopher R. Neison, AlA Jeffrey L Fisher, AIA

CALIFORNIA REGIONAL WATER Frankin I. rengosam.

Pay Kingston, Ala

Re:

Alpha Beta Store #541 Alameda, California Project No. 8755

California Water Quality Control Board

Dear Robin:

December 23, 1987

Ms. Robin Bruer

San Francisco Bay Region

Oakland, California 94607

1111 Jackson Street, Room 6000

We are an Architectural Firm in Salt Lake City, Utah doing an expansion of an existing business located northeast of the intersection of Blanding Avenue and Broadway in the City of Alameda. After completing a foundation investigation and a soils testing program, it has come to our attention that there is a high content of petroleum hydrocarbons in a small area of our site. Our client has secured further testing to determine the extent of the hydrocarbons and whether the ground water has indeed been contaminated. We hope to receive this report around the first of the year.

Atran EDA

Enclosed is a copy of the Preliminary Soil Testing Program completed by Kaldveer Associates.

We would request a copy of "Guidelines for Addressing Fuel Leaks" so we can become aware of some possible options for remediation.

Please call if you have any questions.

Thank you,

David Giles, Project Manager FFKR Architects/Planners II

DG/dy

Gordon Powers cc: Ronald Bajuniemi

Lavid Dilos

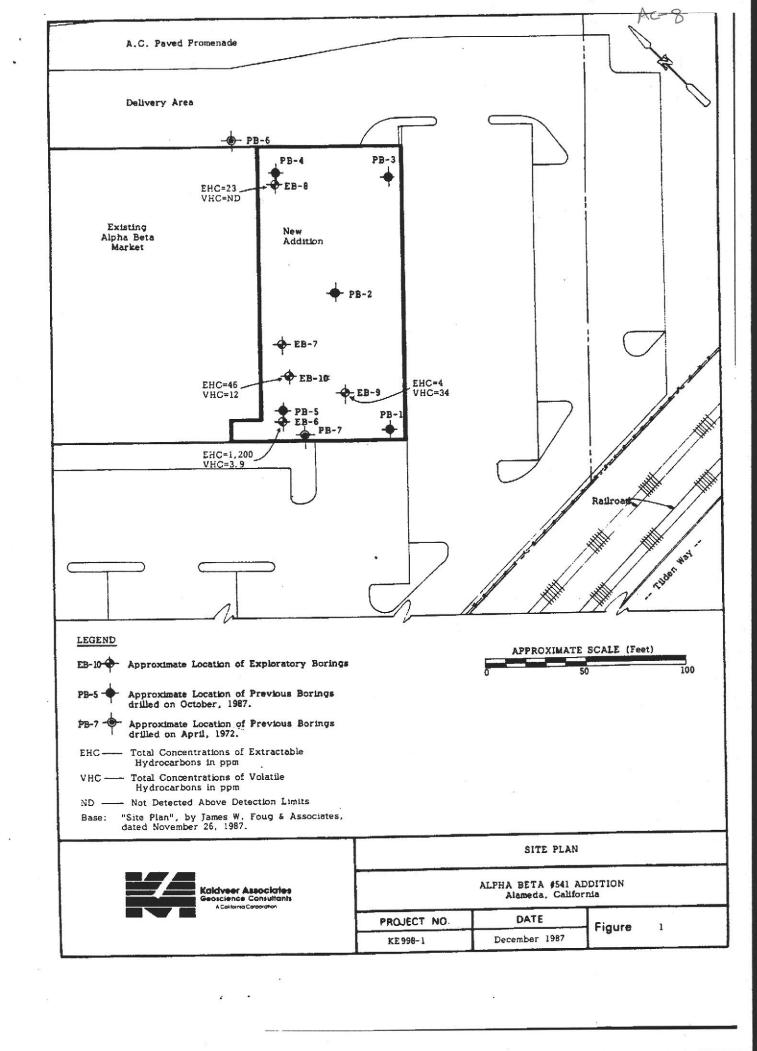
Nic Dempsey Jeff Fisher

BJ CSS

2/18/25

* Date corresponds to date "Leak Discovery," Leak Reported, & "Leaked stopped"

Et 12/28/1987





80 Swan Way, #200 Oakland, CA 94621 (415) 271-4320

Hazardous Materials Division Inspection Form חחח

	Site	ID# 1211	Site Nam	10 Class	ic Clea	uers		Today's	Date	11,2,93
	Site	Address	2631	Blanding	Ave.			EPA		CAP982 414971
	CIty	Haw	der			Zip _94;	501	Phone	814.	-9100
-	Hazard	nt. Stored > 5001 ous Waste genera rked Items repres	ated per mont	h?	II. Busine	Mat/Waste ess Plans, A rground To	Acute Haz anks	TOR/TRANSPO ardous Mater	lals	
-			TOTAL VIOLENCE		di ili isiidiloi C	OGB (CAC) Of the He	adın & sarety	Code (H5&C)
1.5	2 3. 4.	ATOR (Title 22) . Waste ID 2. EPA ID > 90 days Label dates Biennial	* 66471 66472 66508 66508 66493	Comments:	is less	L ei	~ +b	en dry	Sy.	Residen
Manifest		Records Copy sent Exception Coples Recid	66492 66484 66492 66484 66492	oporala 2.	on. Wi	Suus Suus	o Lo	e sto	al o	en'
Misc.	12.	Treatment On-site Disp. (H.S.&C.) Ex Haz, Waste	66371 26189.5 66570	Saple	Eleon.	1000	1900	D-41.17	1	
Prevention	15. 16. 17.	. Communications Atsle Space Local Authority Maintenance Training	67121 67124 67126 67120 67105	0 /						
gency	20.	Prepared Name Ust Coples Emg. Coord, Trng.	67140 67141 67141 67144							
Confainers, Tanks	24. 25. 26. 27. 28. 29. 30.	Condition Compatibility Maintenance Inspection Buffer Zone Tank Inspection Containment Safe Storage Freeboard	67241 67242 67243 67244 67244 67259 67245 67261 67257							
l.B	TRANSPO	RTER (Title 22)	F		•					
	33.	Applic./Insurance Comp. Cert./CHP thsp, . Containers	66428 66448 66465							
Manifest	36. 37. 38.	. Vehicles PA ID #s . Correct HW Delivery . Records	66465 66531 66541 66543 66544							
Confra		Name/ Covers Recyclables	66545 66800			***				
ev 6/1			_							Ī
		ontact:	O- 1 - 41 :				Λ	of -	, ,	
		tle:a gnature:	m/s			spector: nature:	- Lasp	Job Z	n Ark	about down
							1			

Alameda County Environmental Health

CASE CLOSURE SUMMARY SPILLS, LEAKS, INVESTIGATION, AND CLEANUP PROGRAM

I. AGENCY INFORMATION

Date: November 30, 2006

Agency Name: Alameda County Environmental Health	Address: 1131 Harbor Bay Parkway
City/State/Zip: Alameda, CA 94502-6577	Phone: (510) 567-6791
Responsible Staff Person: Jerry Wickham	Title: Hazardous Materials Specialist

II. CASE INFORMATION

Site Facility Name: Bridgeside Sl	nopping Center		
Site Facility Address: 2523-2691	Blanding Avenue, Alameda, CA 94501		
RB Case No.:	Local Case No.:	LOP Case No.: RO0002738	
URF Filing Date: 08/18/2004	SWEEPS No.:	PN: 070-0196-044 and -045	
Responsible Parties	Addresses	Phone Numbers	
Regency Centers, 1850 Mt. Diablo Scott Kyman Boulevard, Suite 225, Walnut Creek, CA 94596		925-279-1775	

Tank I.D. No	Size in Gallons	Contents	Closed In Place/Removed?	Date
1	Not reported	Fuel	Removed	1974
•••				

				* <u></u>
	Piping		Removed	1974

III. RELEASE AND SITE CHARACTERIZATION INFORMATION

Cause and Type of Release: Two releases occurred at the site. Fuel was detected in soil and groundwater in an area where an underground fuel tank was removed and volatile organic compounds (VOCs) were detected in soil and groundwater in the area of a former dry cleaning facility that operated between 1974 and 1993. The causes and types of releases in each area are unknown.				
Site characterization complete? Yes	Date Approved By Oversight Agency:			