Detterman, Mark, Env. Health

From: Sami Malaeb [s.malaeb@comcast.net] Sent: Monday, April 30, 2012 4:26 PM To: Detterman, Mark, Env. Health

Cc: rbatiste@eec-corp.com; britpete@aol.com; colisa@me.com

Subject: Update on the Subsurface Investigation at Salisbury Avenue, Associates, LLC Site, 2145

35th Avenue, Oakland, California

Attachments: Figure 3 Borings Drilled in 2012.PDF: Figure 4 Depiction of the Hydrocarbons in Groundwater

(2012).PDF; Figure 5 (Petroleum Hydrocarbons in Groundwater and Proposed Wells).PDF

Hi Mark:

I hope all is well with you. The drilling and Sampling of all fifteen boreholes have been completed according to the approved workplan and its addendum. I uploaded all the field points, analytical data, and a new site plan into the Geotracker. Also, I tabulated all the soil and groundwater analytical results. I created new 11 " X 17" Figures for clarity. The first attached figure shows the location of all the sampling locations and drilled borings to date. The second figure depicts the petroleum hydrocarbons in groundwater. The third Figure shows the estimated hydrocarbon plume and the location of the proposed monitoring wells. The next email will contain all the Tables. In short the following is noted:

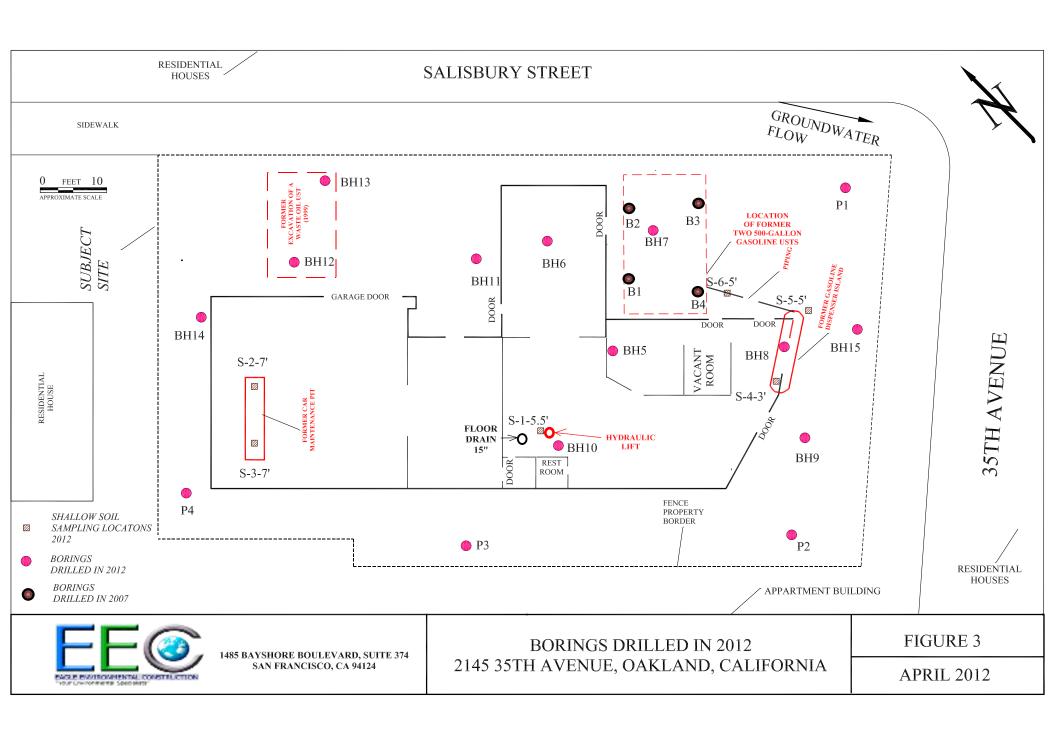
- The soil is mainly impacted below the water table. Spotty contamination in the shallow soil. Surface lead is not an issue. No lead concentration was detected above 400 mg/kg (The HUD Level).
- All borings were drilled to approximately 18 to 20 feet below surface grade. Three borings BH5, BH9, and BH12 were drilled by using dual casing to 30 feet below surface grade. Shallow groundwater was encountered between approximately 12 and 15 feet below grade. No second water bearing zone was encountered in borings BH9 and BH12 (soil from 16 feet of depth to the bottom of the borings was moist, but not wet to yield water). However, a small lense containing water was encountered between 25 to approximately 27 feet of depth in boring BH5 and it was sampled.
- It appears the petroleum hydrocarbon plume is split into two. It is likely that the plume extends offsite. See the attached Figure 5.
- I proposed the location of the monitoring wells. I proposed shorter wells to avoid driving contamination deeper into the ground. Please see the attached proposed Figure 8 next email (Well diagram).

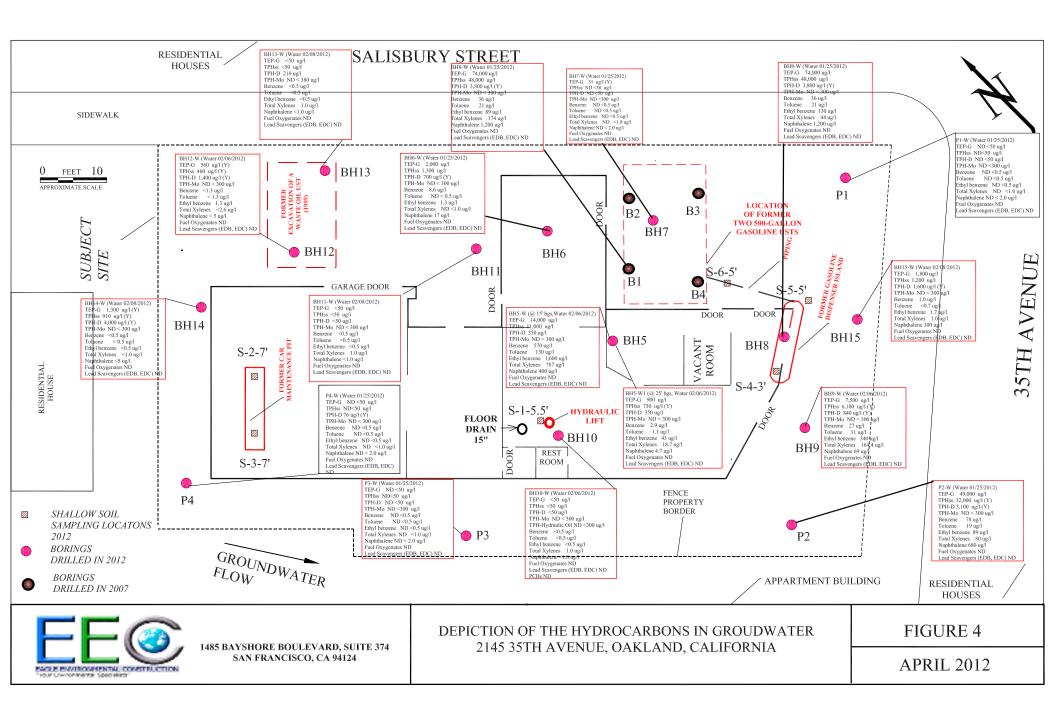
I will call you to discuss the rational of the well locations.

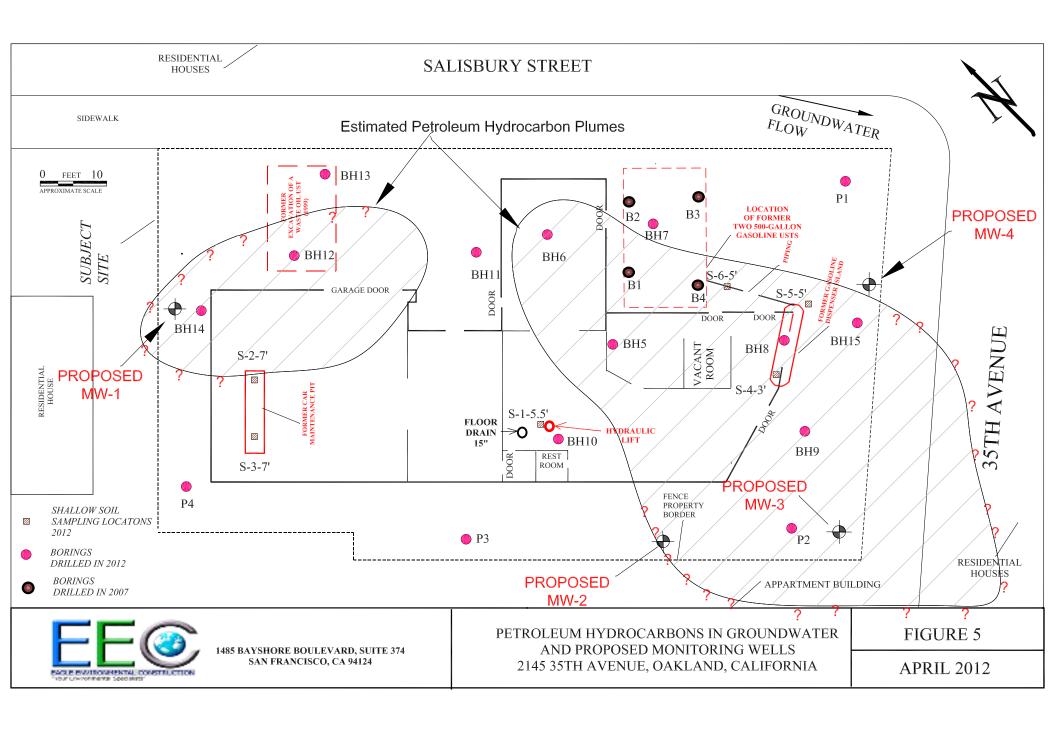
Best Regards,

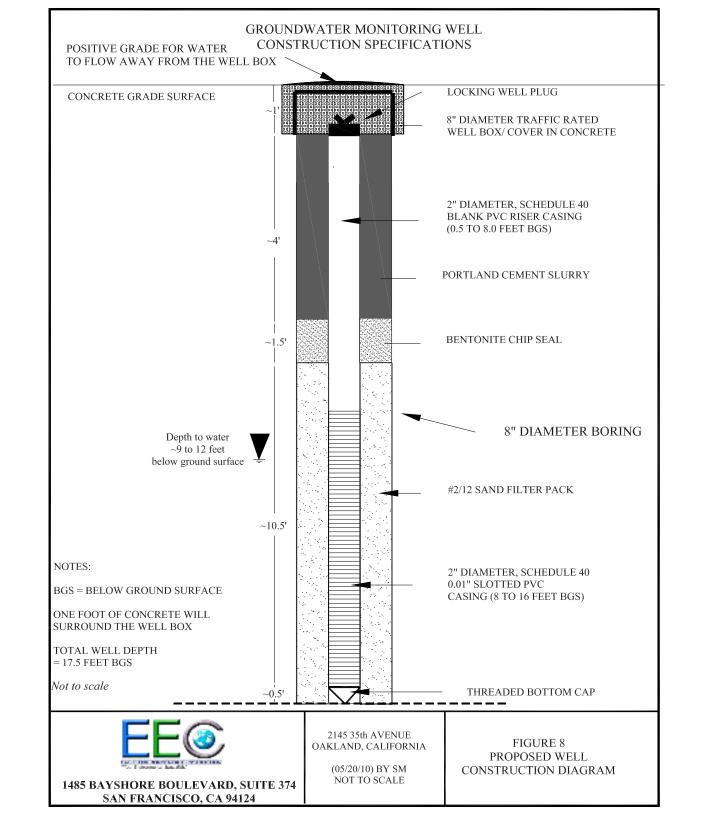
Sami Malaeb, P.E., R.E.A. TEL: (925) 858-9608

Email: s.malaeb@comcast.net









SUMMARY OF CHEMICAL ANALYSES FOR TPH, TEPH, PCBs, AND BTEX SOIL SAMPLES COLLECTED FROM THE LOCATIONS OF FORMER HYDRAULIC LIFT, CAR MAINTENANCE PIT, DISPENSER ISLAND, AND PIPING

2145 35th Avenue Oakland, California

Sample ID	Description	Date Sampled	TPH (1) as Gasoline	TPH as Stoddard Solvent	Benzene	Toluene	Ethyl benzene	Total Xylenes	TEPH ⁽³⁾ as Diesel	TEPH as Motor Oil	TEPH as Hydraulic Fluid	PCBs
			(mg/kg) (2)	(mg/kg)	(mg/kg)	(mg/kg)	(mg/kg)	(mg/kg)	(mg/kg)	(mg/kg)	(mg/kg)	(mg/kg)
S-1-5.5'	Soil sample collected at 5.5 feet bgs ⁽⁴⁾ from the hydraulic lift excavation	01/11/12	NA	NA (5)	<0.0047	<0.0047	<0.0047	<0.0094	47 (Y) ⁽⁶⁾	260	330	0.027 (7)
S-2-7.0	Soil sample collected at 7.0 feet bgs from under the former maintenance pit (east side)	01/13/12	<1.0	<1.0	<0.0048	<0.0048	<0.0048	<0.0096	<1.0	<5.0	NA	NA
S-3-7.0	Soil sample collected at 7.0 feet bgs from under the former maintenance pit (west side)	01/13/12	<1.0	<1.0	<0.0047	<0.0047	< 0.0047	<0.0094	<1.0	<5.0	NA	NA
S-4-3.0	Soil sample collected at 3.0 feet bgs from under the former dispenser island and piping	01/13/12	5.7 (Y)	2.5 (Y)	<0.25 (8)	<25 (8)	<0.25 (8)	<0.5 (8)	12 (Y)	<5.0	NA	NA
S-5-5.0	Soil sample collected at 5.0 feet bgs from under the former dispenser island and piping	01/13/12	<1.1	<1.1	<0.0047	<0.0047	<0.0047	<0.0094	<0.99	<5.0	NA	NA
S-6-5.0	Soil sample collected at 5.0 feet bgs from under the former dispenser island and piping	01/13/12	<1.1	<1.1	<0.01	<0.01	<0.01	<0.02	3.7 (Y)	8.2	NA	NA
Resider	ntial land use shallow soil, drinking wa	ter ⁽⁹⁾	83	83	0.044	2.9	2.3	2.3	83	370	370	0.22
Residentia	al land use shallow soil, non-drinking v	vater ⁽¹⁰⁾	100	100	0.12	9.3	2.3	11	100	370	370	0.22

 $TPH^{(1)} =$ Total volatile petroleum hydrocarbons by EPA Method 8015B

milligrams per kilogram

Total extractable petroleum hydrocarbons by EPA Method 8015B

 $mg/kg^{(2)} = TEPH^{(3)} = bgs^{(4)} = NA^{(5)} =$ Below ground surface

Not applicable or sample not analyzed for the specific indicated compound $(Y)^{(6)} =$ Sample exhibits chromatographic pattern which does not resemble standard

- ND $^{(7)}$ = Non-detected or below the laboratory respective detection limit for all the Aroclors; except Aroclor-1268 was detected at 0.027 mg/kg (below ESL) = Reporting limit is above ESL
- (9) = Tier 1 Environmental Screening Levels (ESLs), Shallow Soils (<3m bgs), Groundwater is Current or Potential Source of Drinking Water (mg/kg) (Table A-1), Screening for Environmental Concerns at Sites with Contaminated Soil and Groundwater, Prepared by: California Regional Water Quality Control Board, San Francisco Bay Region, 1515 Clay Street, Suite 1400, Oakland, California 94612, Interim Final November 2007, (Revised May 2008).
- Tier 1 Environmental Screening Levels (ESLs), Shallow Soils (<3m bgs), Groundwater is not Current or Potential Source of Drinking Water (mg/kg) (Table B-1), Screening for Environmental Concerns at Sites with Contaminated Soil and Groundwater, Prepared by: California Regional Water Quality Control Board, San Francisco Bay Region, 1515 Clay Street, Suite 1400, Oakland, California 94612, Interim Final November 2007, (Revised May 2008).

SUMMARY OF CHEMICAL ANALYSES FOR FUEL OXYGENATES AND LEAD SCAVENGERS SOIL SAMPLES COLLECTED FROM THE LOCATIONS OF FORMER HYDRAULIC LIFT, CAR MAINTENANCE PIT, DISPENSER ISLAND, AND PIPING

2145 35th Avenue Oakland, California

Sample ID	Description	Date Sampled	tert-Butyl Alcohol (TBA)	Isopropyl Ether (DIPE) (µg/kg)	Ethyl tert- Butyl Ether (ETBE)	Methyl tert- Amyl Ether (TAME) (µg/kg)	Methyl tert- Butyl Ether (MTBE) (µg/kg)	Ethylene Dibromide (EDB)	1,2,dichloro ethane (DCA) (µg/kg)
S-1-5.5'	Soil sample collected at 5.5 feet bgs (2) from the hydraulic lift excavation	01/11/12	NA	NA	NA	NA	<4.7	<4.7	<4.7
S-2-7.0	Soil sample collected at 7.0 feet bgs from under the former maintenance pit (east side)	01/13/12	<96	<4.8	<4.8	<4.8	<4.8	<4.8	<4.8
S-3-7.0	Soil sample collected at 7.0 feet bgs from under the former maintenance pit (west side)	01/13/12	<97	<4.7	<4.7	<4.7	<4.7	<4.7	<4.7
S-4-3.0	Soil sample collected at 3.0 feet bgs from under the former dispenser island and piping	01/13/12	<5,000	<250	<250	<250	<250	<250	<250
S-5-5.0	Soil sample collected at 5.0 feet bgs from under the former dispenser island and piping	01/13/12	<95	<4.7	<4.7	<4.7	<4.7	<4.7	<4.7
S-6-5.0	Soil sample collected at 5.0 feet bgs from under the former dispenser island and piping	01/13/12	<200	<10	<10	<10	<10	<10	<10
Reside	ntial land use shallow soil, drinking wa	ter (3)	75				23	0.33	4.5
Residenti	al land use shallow soil, non-drinking v	water (4)	10,0000			-	8,400	19	220

 $\mu g/kg^{(1)} =$ Microgram per kilogram bgs $^{(2)} =$ Below ground surface

Tier 1 Environmental Screening Levels (ESLs), Shallow Soils (<3m bgs), Groundwater is Current or Potential Source of Drinking Water (mg/kg), (Table A-1), Screening for Environmental Concerns at Sites with Contaminated Soil and Groundwater, Prepared by: California Regional Water Quality Control Board, San Francisco Bay Region, 1515 Clay Street, Suite 1400, Oakland, California 94612, Interim Final November 2007, (Revised May 2008).

- (4) = Tier 1 Environmental Screening Levels (ESLs), Shallow Soils (<3m bgs), Groundwater is not Current or Potential Source of Drinking Water (mg/kg), (Table B-1), Screening for Environmental Concerns at Sites with Contaminated Soil and Groundwater, Prepared by: California Regional Water Quality Control Board, San Francisco Bay Region, 1515 Clay Street, Suite 1400, Oakland, California 94612, Interim Final November 2007, (Revised May 2008).
- (--) Not determined or not available

Note: reporting limits of some compounds listed in the above table are higher than their respective ESLs

SUMMARY OF CHEMICAL ANALYSES FOR PURGEABLE ORGANICS BY GC/MS SOIL SAMPLES COLLECTED FROM THE FORMER HYDRAULIC LIFT, CAR MAINTENANCE PIT,

DISPENSER ISLAND AND PIPING 2145 35TH Avenue

Sample ID	Date Sampled	Description	Freon 12 (ug/kg) ⁽¹⁾	Chloro- methane (ug/kg)	Vinyl Chloride (ug/kg)	Bromoethane (ug/kg)	Chloro- ethane (ug/kg)	Trichloro- Fluoro- methane (ug/kg)	Acetone (ug/kg)	Freon 113 (ug/kg)	1,1-Dichloroethene (ug/kg)	Mehylene Chloride (ug/kg)
S-1-5.5	01/11/12	Soil sample collected at 5.5 feet bgs ⁽¹⁾ from the hydraulic lift excavation	<9.4	<9.4	<9.4	<9.4	<9.4	<4.7	<19	<4.7	<4.7	<19
S-2-7.0	01/13/12	Soil sample collected at 7.0 feet bgs from under the former maintenance pit (east side)	<9.6	<9.6	<9.6	<9.6	<9.6	<4.8	<19	<4.8	<4.8	<19
S-3-7.0	01/13/12	Soil sample collected at 7.0 feet bgs from under the former maintenance pit (west side)	<9.4	<9.4	<9.4	<9.4	<9.4	<4.7	<19	<4.7	<4.7	<19
S-4-3.0	01/13/12	Soil sample collected at 3.0 feet bgs from under the former dispenser island and piping	<500	<500	<500	<500	<500	<250	<1,000	<250	<250	<1,000
S-5-5.0	01/13/12	Soil sample collected at 5.0 feet bgs from under the former dispenser island and piping	<9.5	<9.5	<9.5	<9.5	<9.5	<4.7	210	<4.7	<4.7	<19
S-6-5.0	01/13/12	Soil sample collected at 5.0 feet bgs from under the former dispenser island and piping	<20	<20	<20	<20	<20	<10	270	<10	<20	<40
Direct F		Screening Levels (Residential sure Scenario) (3)		6,400	22	390	850		500		1,000	77

SUMMARY OF CHEMICAL ANALYSES FOR PURGEABLE ORGANICS BY GC/MS SOIL SAMPLES COLLECTED FROM THE FORMER HYDRAULIC LIFT, CAR MAINTENANCE PIT,

DISPENSER ISLAND AND PIPING 2145 35TH Avenue

Sample ID	Date Sampled	Description	Carbon Disulfide (ug/kg)	MTBE (ug/kg)	Trans-1,2- Dichloroethene (ug/kg)	Vinyl Acetate (ug/kg)	1,1- Dichloroethane (ug/kg)	2- Butanone (ug/kg)	Cis-1,2- Dichloroethene (ug/kg)	2,2- Dichloropropane (ug/kg)	Chloroform (ug/kg)	Bromo- chloromethane (ug/kg)
S-1-5.5	01/11/12	Soil sample collected at 5.5 feet bgs, from the hydraulic lift excavation	<4.7	<4.7	<4.7	<47	<4.7	<9.4	<4.7	<4.7	<4.7	<4.7
S-2-7.0	01/13/12	Soil sample collected at 7.0 feet bgs, from under the former maintenance pit (east side)	<4.8	<4.8	<4.8	<48	<4.8	<9.6	<4.8	<4.8	<4.8	<4.8
S-3-7.0	01/13/12	Soil sample collected at 7.0 feet bgs, from under the former maintenance pit (west side)	<4.7	<4.7	<4.7	<47	<4.7	<9.4	<4.7	<4.7	<4.7	<4.7
S-4-3.0	01/13/12	Soil sample collected at 3.0 feet bgs, from under the former dispenser island and piping	<250	<250	<250	<2,500	<250	<500	<250	<250	<250	<250
S-5-5.0	01/13/12	Soil sample collected at 5.0 feet bgs, from under the former dispenser island and piping	<4.7	<4.7	<4.7	<47	<4.7	<9.5	<4.7	<4.7	<4.7	<4.7
S-6-5.0	01/13/12	Soil sample collected at 5.0 feet bgs, from under the former dispenser island and piping	<10	<10	<10	<100	<10	<20	<10	<10	<10	<10
Direct Expos		ning Levels (Residential Exposure cenario)		23	670		4.5	3,900	190	120	680	570

SUMMARY OF CHEMICAL ANALYSES FOR PURGEABLE ORGANICS BY GC/MS SOIL SAMPLES COLLECTED FROM THE FORMER HYDRAULIC LIFT, CAR MAINTENANCE PIT, DISPENSER ISLAND AND PIPING 2145 35TH Avenue

Sample ID	Date Sampled	Description	1,1,1- Trichloroethane (ug/kg)	1,1- Didchloro propene (ug/kg)	Carbon Tetrachloride (ug/kg)	1,2- Dichloroethane (ug/kg)	Benzene (ug/kg)	Trichloro ethene (ug/kg)	1,2- Dichloropropane (ug/kg)	Bromodichloro -methane (ug/kg)	Dibromo- methane (ug/kg)
S-1-5.5	01/11/12	Soil sample collected at 5.5 feet bgs, from the hydraulic lift excavation	<4.7	<4.7	<4.7	<4.7	<4.7	<4.7	<4.7	<4.7	<4.7
S-2-7.0	01/13/12	Soil sample collected at 7.0 feet bgs, from under the former maintenance pit (east side)	<4.8	<4.8	<4.8	<4.8	<4.8	<4.8	<4.8	<4.8	<4.8
S-3-7.0	01/13/12	Soil sample collected at 7.0 feet bgs, from under the former maintenance pit (west side)	<4.7	<4.7	<4.7	<4.7	<4.7	<4.7	<4.7	<4.7	<4.7
S-4-3.0	01/13/12	Soil sample collected at 3.0 feet bgs, from under the former dispenser island and piping	<250	<250	<250	<250	<250	<250	<250	<250	<250
S-5-5.0	01/13/12	Soil sample collected at 5.0 feet bgs, from under the former dispenser island and piping	<4.7	<4.7	<4.7	<4.7	<4.7	<4.7	<4.7	<4.7	<4.7
S-6-5.0	01/13/12	Soil sample collected at 5.0 feet bgs, from under the former dispenser island and piping	<10	<10	<10	<10	<10	<10	<10	<10	<10
Direct Expos		oning Levels (Residential Exposure Scenario)	7,800	59	20	200	44	460	120	570	

SUMMARY OF CHEMICAL ANALYSES FOR PURGEABLE ORGANICS BY GC/MS SOIL SAMPLES COLLECTED FROM THE FORMER HYDRAULIC LIFT, CAR MAINTENANCE PIT, DISPENSER ISLAND AND PIPING 2145 35TH Avenue

Sample ID	Date Sampled	Description	4-Methyl-1- 2-pentanone (ug/kg)	Cis-1,3- Dichloropropene (ug/kg)	Toluene (ug/kg)	Trans-1,3- Dichlopropene (ug/kg)	1,1,2- Trichloroethane (ug/kg)	2- Hexanone (ug/kg)	1,3- Dichlopropane (ug/kg)	Tetra- chloroethene (ug/kg)	Dibromochloro- methane (ug/kg)
S-1-5.5	01/11/12	Soil sample collected at 5.5 feet bgs, from the hydraulic lift excavation	<9.4	<4.7	<4.7	<4.7	<4.7	<9.4	<4.7	<4.7	<4.7
S-2-7.0	01/13/12	Soil sample collected at 7.0 feet bgs, from under the former maintenance pit (east side)	<9.6	<4.8	<4.8	<4.8	<4.8	<9.6	<4.8	<4.8	<4.8
S-3-7.0	01/13/12	Soil sample collected at 7.0 feet bgs, from under the former maintenance pit (west side)	<9.4	<4.7	<4.7	<4.7	<4.7	<9.4	<4.7	<4.7	<4.7
S-4-3.0	01/13/12	Soil sample collected at 3.0 feet bgs, from under the former dispenser island and piping	<250	<250	<250	<250	<250	<500	<250	<250	<250
S-5-5.0	01/13/12	Soil sample collected at 5.0 feet bgs, from under the former dispenser island and piping	<9.5	<4.7	<4.7	<4.7	<4.7	<9.4	<4.7	<4.7	<4.7
S-6-5.0	01/13/12	Soil sample collected at 5.0 feet bgs, from under the former dispenser island and piping	<10	<10	<10	<10	<10	<20	<10	<10	<10
Direct Exposu	re Soil Screen	ing Levels (Residential Exposure Scenario)	2,800	59	2,900	590	70		120	370	7,600

SUMMARY OF CHEMICAL ANALYSES FOR PURGEABLE ORGANICS BY GC/MS SOIL SAMPLES COLLECTED FROM THE FORMER HYDRAULIC LIFT, CAR MAINTENANCE PIT,

DISPENSER ISLAND AND PIPING 2145 35TH Avenue

Sample ID	Date Sampled	Description	1,2- Dibromo ethane (ug/kg)	Choloro benzene (ug/kg)	1,1,1,2- Tetrachlo ethane (ug/kg)	Ethyl- benezene (ug/kg)	m,p- Xylenes (ug/kg)	o-Xylenes (ug/kg)	Styrene (ug/kg)	Bromoform (ug/kg)	Isopropyl- benzene (ug/kg)	1,1,2,2- Tetrachloethane (ug/kg)
S-1-5.5	01/11/12	Soil sample collected at 5.5 feet bgs ⁽²⁾ from the hydraulic lift excavation	<4.7	<4.7	<4.7	<4.7	<4.7	<4.7	<4.7	<4.7	<4.7	<4.7
S-2-7.0	01/13/12	Soil sample collected at 7.0 feet bgs from under the former maintenance pit (east side)	<4.8	<4.8	<4.8	<4.8	<4.8	<4.8	<4.8	<4.8	<4.8	<4.8
S-3-7.0	01/13/12	Soil sample collected at 7.0 feet bgs from under the former maintenance pit (west side)	<4.7	<4.7	<4.7	<4.7	<4.7	<4.7	<4.7	<4.7	<4.7	<4.7
S-4-3.0	01/13/12	Soil sample collected at 3.0 feet bgs from under the former dispenser island and piping	<250	<250	<250	<250	<250	<250	<250	<250	<250	<250
S-5-5.0	01/13/12	Soil sample collected at 5.0 feet bgs from under the former dispenser island and piping	<4.7	<4.7	<4.7	<4.7	<4.7	<4.7	<4.7	<4.7	<4.7	<4.7
S-6-5.0	01/13/12	Soil sample collected at 5.0 feet bgs from under the former dispenser island and piping	<10	<10	<10	<10	<10	<10	<10	<10	<10	<10
Direct Expos	ure Soil Scree Exposure S	ening Levels (Residential Scenario)	0.33	1,500	24	2,300	1,150	1,150	1,500	2,200		18

SUMMARY OF CHEMICAL ANALYSES FOR PURGEABLE ORGANICS BY GC/MS SOIL SAMPLES COLLECTED FROM THE FORMER HYDRAULIC LIFT, CAR MAINTENANCE PIT,

DISPENSER ISLAND AND PIPING 2145 35TH Avenue

Sample ID	Date Sampled	Description	1,2,3- Trchloro propane (ug/kg)	Propyl benzene (ug/kg)	Bromo benzene (ug/kg)	1,3,5- Trimethylbezene (ug/kg)	2-Chrotoluene (ug/kg)	4- Chrotoluene (ug/kg)	tert- butylbenzene (ug/kg)	1,2,4- Trimethyl- benzene (ug/kg)	sec- Butyl benzene (ug/kg)	Para- Isopropyl Toluene (ug/kg)
S-1-5.5	01/11/12	Soil sample collected at 5.5 feet bgs ⁽²⁾ from the hydraulic lift excavation	<4.7	<4.7	<4.7	<4.7	<4.7	<4.7	<4.7	<4.7	<4.7	<4.7
S-2-7.0	01/13/12	Soil sample collected at 7.0 feet bgs from under the former maintenance pit (east side)	<4.8	<4.8	<4.8	<4.8	<4.8	<4.8	<4.8	<4.8	<4.8	<4.8
S-3-7.0	01/13/12	Soil sample collected at 7.0 feet bgs from under the former maintenance pit (west side)	<4.7	<4.7	<4.7	<4.7	<4.7	<4.7	<4.7	<4.7	<4.7	<4.7
S-4-3.0	01/13/12	Soil sample collected at 3.0 feet bgs from under the former dispenser island and piping	<250	<250	<250	<250	<250	<250	<250	<250	<250	<250
S-5-5.0	01/13/12	Soil sample collected at 5.0 feet bgs from under the former dispenser island and piping	<4.7	<4.7	<4.7	<4.7	<4.7	<4.7	<4.7	<4.7	<4.7	<4.7
S-6-5.0	01/13/12	Soil sample collected at 5.0 feet bgs from under the former dispenser island and piping	<10	<10	<10	<10	<10	<10	<10	<10	<10	<10
Direct Expos	sure Soil Scree Exposure S	ening Levels (Residential Scenario)										

SUMMARY OF CHEMICAL ANALYSES FOR PURGEABLE ORGANICS BY GC/MS SOIL SAMPLES COLLECTED FROM THE FORMER HYDRAULIC LIFT, CAR MAINTENANCE PIT, DISPENSER ISLAND AND PIPING $2145\ 35^{\mathrm{TH}}$ Avenue

2145 35TH Avenue Oakland, California

Sample ID	Date Sampled	Description	1,3- Dichloro- benzene (ug/kg)	1,4- Dichloro- benzene (ug/kg)	n-Butyl benzene (ug/kg)	1,2- Dichlorobenzene (ug/kg)	1,2- Dibromo-3- Chloropropane (ug/kg)	1,2,4- Trichloro benzene (ug/kg)	Hexa- Chloro- butadiene (ug/kg)	Naphtalene (ug/kg)	1,2,3- Tricholoro- benzene
S-1-5.5	01/11/12	Soil sample collected at 5.5 feet bgs, from the hydraulic lift excavation	<4.7	<4.7	<4.7	<4.7	<4.7	<4.7	<4.7	<4.7	<4.7
S-2-7.0	01/13/12	Soil sample collected at 7.0 feet bgs, from under the former maintenance pit (east side)	<4.8	<4.8	<4.8	<4.8	<4.8	<4.8	<4.8	<4.8	<4.8
S-3-7.0	01/13/12	Soil sample collected at 7.0 feet bgs, from under the former maintenance pit (west side)	<4.7	<4.7	<4.7	<4.7	<4.7	<4.7	<4.7	<4.7	<4.7
S-4-3.0	01/13/12	Soil sample collected at 3.0 feet bgs, from under the former dispenser island and piping	<250	<250	<250	<250	<250	<250	<250	<250	<250
S-5-5.0	01/13/12	Soil sample collected at 5.0 feet bgs, from under the former dispenser island and piping	<4.7	<4.7	<4.7	<4.7	<4.7	<4.7	<4.7	<4.7	<4.7
S-6-5.0	01/13/12	Soil sample collected at 5.0 feet bgs, from under the former dispenser island and piping	<10	<10	<10	<10	<10	<10	<10	<10	<10
Direct Exposure	Soil Screening	ng Levels (Residential Exposure Scenario)	7,400	590		1,100	4.5	1,500	2,200	1,300	-

⁽¹⁾ug/kg = Microgram per kilogram or part per billion

⁽²⁾ bgs = Below ground surface

⁽³⁾ Screening for Environmental Concerns at Sites with Contaminated Soil and Groundwater, Table A-1, Prepared by: California Regional Water Quality Control Board, San Francisco Bay Region, Interim Final - November 2007, (Revised May 2008)

^{-- =} No established value listed.

SUMMARY OF CHEMICAL ANALYSES FOR THE 5 LEAKING UNDERGROUND STORAGE TANK (LUFT) METALS

SOIL SAMPLES COLLECTED FROM THE LOCATIONS OF FORMER HYDRAULIC LIFT, CAR MAINTENANCE PIT, DISPENSER ISLAND, AND PIPING

2145 35th Avenue Oakland, California

Sample ID	Description	Date Sampled	Cadmium (Cd) (mg/kg) ⁽¹⁾	Chromium (Cr) (mg/kg)	Lead (Pb) (mg/kg)	Nickel (Ni) (mg/kg)	Zinc (Zn) (mg/kg)
S-1-5.5	Soil sample collected at 5.5 feet bgs (2) from the hydraulic lift excavation	01/11/12	0.45	32	51	53	84
S-2-7.0	Soil sample collected at 7.0 feet bgs from under the former maintenance pit (east side)	01/13/12	<0.24	130	3.5	260	44
S-3-7.0	Soil sample collected at 7.0 feet bgs from under the former maintenance pit (west side)	01/13/12	<0.24	120	2.9	270	43
S-4-3.0	Soil sample collected at 3.0 feet bgs from under the former dispenser island and piping	01/13/12	<0.25	110	5.7	360	39
S-5-5.0	Soil sample collected at 5.0 feet bgs from under the former dispenser island and piping	01/13/12	<0.25	95	3.3	130	36
S-6-5.0	Soil sample collected at 5.0 feet bgs from under the former dispenser island and piping	01/13/12	<0.27	160	4.0	260	40
Reside	ntial land use shallow soil, drinking wa	ter (3)	1.7		200	150	600
Residenti	al land use shallow soil, non-drinking v	water 📆	1.7		200	150	600

 $mg/kg^{(1)} = milligrams per kilogram$ $bgs^{(2)} = Below ground surface$

- (3) = Tier 1 Environmental Screening Levels (ESLs), Shallow Soils (<3m bgs), Groundwater is Current or Potential Source of Drinking Water (mg/kg), (Table A-1), Screening for Environmental Concerns at Sites with Contaminated Soil and Groundwater, Prepared by: California Regional Water Quality Control Board, San Francisco Bay Region, 1515 Clay Street, Suite 1400, Oakland, California 94612, Interim Final November 2007, (Revised May 2008).
- Tier 1 Environmental Screening Levels (ESLs), Shallow Soils (<3m bgs), Groundwater is not Current or Potential Source of Drinking Water (mg/kg), (Table B-1), Screening for Environmental Concerns at Sites with Contaminated Soil and Groundwater, Prepared by: California Regional Water Quality Control Board, San Francisco Bay Region, 1515 Clay Street, Suite 1400, Oakland, California 94612, Interim Final November 2007, (Revised May 2008).

Bold = Concentration presented in bold where such a value is at or exceeds one of the environmental screening levels (ESLs) listed

TABLE 5 SUMMARY OF CHEMICAL ANALYSES FOR TPH, TEPH, PCBs, AND BTEX SOIL SAMPLES COLLECTED FROM BOREHOLES 2145 35th Avenue

Sample ID	Description	Date Sampled	TPH ⁽¹⁾ as Gasoline (mg/kg) ⁽²⁾	TPH as Stoddard Solvent (mg/kg)	Benzene (mg/kg)	Toluene (mg/kg)	Ethyl benzene (mg/kg)	Total Xylenes (mg/kg)	TEPH ⁽³⁾ as Diesel (mg/kg)	TEPH as Motor Oil (mg/kg)	TEPH as Hydraulic Oil (mg/kg)
P1-5	Soil sample collected at 5' from boring P1	01/25/2012	<0.93	<0.93	<0.0048	<0.0048	<0.0048	<0.0096	<1.0	<5.0	NA ⁽⁴⁾
P1-14	Soil sample collected at 14' from boring P1	01/25/2012	<1.0	<1.0	< 0.0048	<0.0048	<0.0048	< 0.0096	<1.0	<5.0	NA
P2-8	Soil sample collected at 8' from boring P2	01/25/2012	1.1 (Y)	<1.0	< 0.0049	< 0.0049	< 0.0049	< 0.0098	17 (Y) ⁽⁵⁾	<5.0	NA
P2-12	Soil sample collected at 12' from boring P2	01/25/2012	NA	630	<1.0	<1.0	<1.0	<2.0	140 (Y)	26	NA
P2-16	Soil sample collected at 16'from boring P2	01/25/2012	<1.0	<1.0	< 0.005	< 0.005	< 0.005	< 0.010	<1.0	< 5.0	NA
P2-20	Soil sample collected at 20' from boring P2	01/25/2012	<1.0	<1.0	< 0.0048	< 0.0048	< 0.0048	< 0.0096	<1.0	< 5.0	NA
P3-8	Soil sample collected at 8' from boring P3	01/25/2012	<1.0	<1.0	< 0.0048	< 0.0048	< 0.0048	< 0.0096	< 0.99	< 5.0	NA
P3-12	Soil sample collected at 12' from boring P3	01/25/2012	< 0.98	< 0.98	< 0.0047	< 0.0047	< 0.0047	< 0.0094	<1.0	< 5.0	NA
P4-8	Soil sample collected at 8' from boring P4	01/25/2012	< 0.93	< 0.93	< 0.0048	< 0.0048	< 0.0048	< 0.0096	< 0.99	< 5.0	NA
P4-12	Soil sample collected at 12' from boring P4	01/25/2012	<1.0	<1.0	< 0.0048	< 0.0048	< 0.0048	< 0.0096	<1.0	< 5.0	NA
BH5-5	Soil sample collected at 5' from boring BH5	02/06/2012	120	82	< 0.049	< 0.049	0.360	0.280	25	< 5.0	NA
BH5-8	Soil sample collected at 8' from boring BH5	02/06/2012	720	480	< 0.25	< 0.25	6.4	6.15	210	< 5.0	NA
BH5-12	Soil sample collected at 12' from boring BH5	02/06/2012	310	210	< 0.0048	< 0.0048	1.3	0.198	240	< 5.0	NA
BH5-30	Soil sample collected at 30' from boring BH5	02/06/2012	<1.0	<1.0	< 0.0049	< 0.0049	< 0.0049	< 0.0098	<1.0	< 5.0	NA
BH6-8	Soil sample collected at 8' from boring BH6	01/25/2012	<1.0	<1.0	< 0.0049	< 0.0049	< 0.0049	< 0.0098	4.4 (Y)	< 5.0	NA
BH6-12	Soil sample collected at 12' from boring BH6	01/25/2012	530 (Y)	480	< 0.050	< 0.050	< 0.050	< 0.010	240 (Y)	9.2	NA
BH6-16	Soil sample collected at 16' from boring BH6	01/25/2012	<1.0	<1.0	< 0.0049	< 0.0049	< 0.0049	< 0.0098	2.1 (Y)	< 5.0	NA
BH7-8	Soil sample collected at 8' from boring BH7	01/25/2012	<1.0	<1.0	< 0.0049	< 0.0049	< 0.0049	< 0.0098	2.4 (Y)	< 5.0	NA
BH7-12	Soil sample collected at 12' from boring BH7	01/25/2012	<1.0	<1.0	< 0.0048	< 0.0048	< 0.0048	< 0.0096	2.3 (Y)	< 5.0	NA
BH8-8	Soil sample collected at 8' from boring BH8	01/25/2012	1.0 (Y)	< 0.92	< 0.0048	< 0.0048	< 0.0048	< 0.0096	1.8 (Y)	< 5.0	NA
BH8-12	Soil sample collected at 12' from boring BH8	01/25/2012	33 (Y)	63	< 0.025	< 0.025	< 0.025	< 0.050	62 (Y)	7.3	NA
BH8-16	Soil sample collected at 16' from boring BH8	01/25/2012	<1.1	<1.1	< 0.0049	< 0.0049	< 0.0049	< 0.0098	3.2 (Y)	< 5.0	NA
BH9-8	Soil sample collected at 8' from boring BH9	02/06/2012	710	480 (Y)	< 0.250	< 0.250	2.000	1.950	870	<25	NA
BH9-16	Soil sample collected at 16' from boring BH9	02/06/2012	< 0.96	< 0.96	< 0.0048	< 0.0048	< 0.0048	< 0.0096	<1.0	< 5.0	NA
BH9-30	Soil sample collected at 30' from boring BH9	02/06/2012	< 0.93	< 0.93	< 0.0049	< 0.0049	< 0.0049	< 0.0098	1.3 (Y)	< 5.0	NA
BH10-9	Soil sample collected at 9' from boring BH10	02/06/2012	<1.1	<1.1	< 0.0049	< 0.0049	< 0.0049	< 0.0098	<1.0	< 5.0	<5.0
BH10-12	Soil sample collected at 12' from boring BH10	02/06/2012	8.8 (Y)	5.9	< 0.0048	< 0.0048	< 0.0048	< 0.0096	160 (Y)	570	790
BH11-8	Soil sample collected at 8' from boring BH11	02/08/2012	<1.0	<1.0	< 0.0048	< 0.0048	< 0.0048	< 0.0096	<1.0	< 5.0	NA

Sample ID	Description	Date Sampled	TPH (1) as Gasoline	TPH as Stoddard Solvent	Benzene	Toluene	Ethyl benzene	Total Xylenes	TEPH ⁽³⁾ as Diesel	TEPH as Motor Oil	TEPH as Hydraulic Oil (mg/kg)
			(mg/kg) (2)	(mg/kg)	(mg/kg)	(mg/kg)	(mg/kg)	(mg/kg)	(mg/kg)	(mg/kg)	(88)
BH11-12	Soil sample collected at 12' from boring BH11	02/08/2012	< 0.94	< 0.94	< 0.0044	< 0.0044	< 0.0044	< 0.0088	1.6 (Y)	< 5.0	NA
BH12-5	Soil sample collected at 5' from boring BH12	02/06/2012	< 0.99	< 0.99	< 0.0049	< 0.0049	< 0.0049	< 0.0098	<1.0	< 5.0	NA
BH12-12	Soil sample collected at 12' from boring BH12	02/06/2012	< 0.98	< 0.98	< 0.0047	< 0.0047	< 0.0047	< 0.0094	<1.0	< 5.0	NA
BH12-30	Soil sample collected at 30' from boring BH12	02/06/2012	< 0.92	< 0.92	< 0.0049	< 0.0049	< 0.0049	< 0.0098	<1.0	< 5.0	NA
BH13-5	Soil sample collected at 5' from boring BH13	02/08/2012	<1.1	<1.1	< 0.0049	< 0.0049	< 0.0049	< 0.0098	<1.0	< 5.0	NA
BH13-8	Soil sample collected at 8' from boring BH13	02/08/2012	<1.0	<1.0	< 0.0049	< 0.0049	< 0.0049	< 0.0098	<1.0	< 5.0	NA
BH14-8	Soil sample collected at 8' from boring BH14	02/08/2012	< 0.93	< 0.93	< 0.0047	< 0.0047	< 0.0047	< 0.0094	9.3 (Y)	38	NA
BH15-4	Soil sample collected at 4' from boring BH15	02/08/2012	< 0.95	< 0.95	< 0.005	< 0.005	< 0.005	< 0.010	< 0.99	< 5.0	NA
BH15-8	Soil sample collected at 8' from boring BH15	02/08/2012	<1.1	<1.1	< 0.0049	< 0.0049	< 0.0049	< 0.0098	1.7 (Y)	< 5.0	NA
BH15-12	Soil sample collected at 12' from boring BH15	02/08/2012	960 (Y)	810 (Y)	< 0.250	< 0.250	< 0.250	< 0.500	130	22	NA
BH15-16	Soil sample collected at 16' from boring BH15	02/08/2012	<1.1	<1.1	< 0.005	< 0.005	< 0.005	< 0.010	<1.0	< 5.0	NA
Re	esidential land use shallow soil, drinking water	(6)	83	83	0.044	2.9	2.3	2.3	83	370	370
Resi	dential land use shallow soil, non-drinking wa	ter (7)	100	100	0.12	9.3	2.3	11	100	370	370

TPH (1) = Total volatile petroleum hydrocarbons by EPA Method 8015B

mg/kg ⁽²⁾ = milligrams per kilogram

TEPH (3) = Total extractable petroleum hydrocarbons by EPA Method 8015B

 $NA^{(4)} = Not$ applicable or sample not analyzed for the specific indicated compound $(Y)^{(5)} = Sample$ exhibits chromatographic pattern which does not resemble standard

- Tier 1 Environmental Screening Levels (ESLs), Shallow Soils (<3m bgs), Groundwater is Current or Potential Source of Drinking Water (mg/kg) (Table A-1), Screening for Environmental Concerns at Sites with Contaminated Soil and Groundwater, Prepared by: California Regional Water Quality Control Board, San Francisco Bay Region, 1515 Clay Street, Suite 1400, Oakland, California 94612, Interim Final November 2007, (Revised May 2008).
- Tier 1 Environmental Screening Levels (ESLs), Shallow Soils (<3m bgs), Groundwater is not Current or Potential Source of Drinking Water (mg/kg) (Table B-1), Screening for Environmental Concerns at Sites with Contaminated Soil and Groundwater, Prepared by: California Regional Water Quality Control Board, San Francisco Bay Region, 1515 Clay Street, Suite 1400, Oakland, California 94612, Interim Final November 2007, (Revised May 2008).

Bold = Concentration presented in bold where such a value is at or exceeds one of the environmental screening levels (ESLs) listed