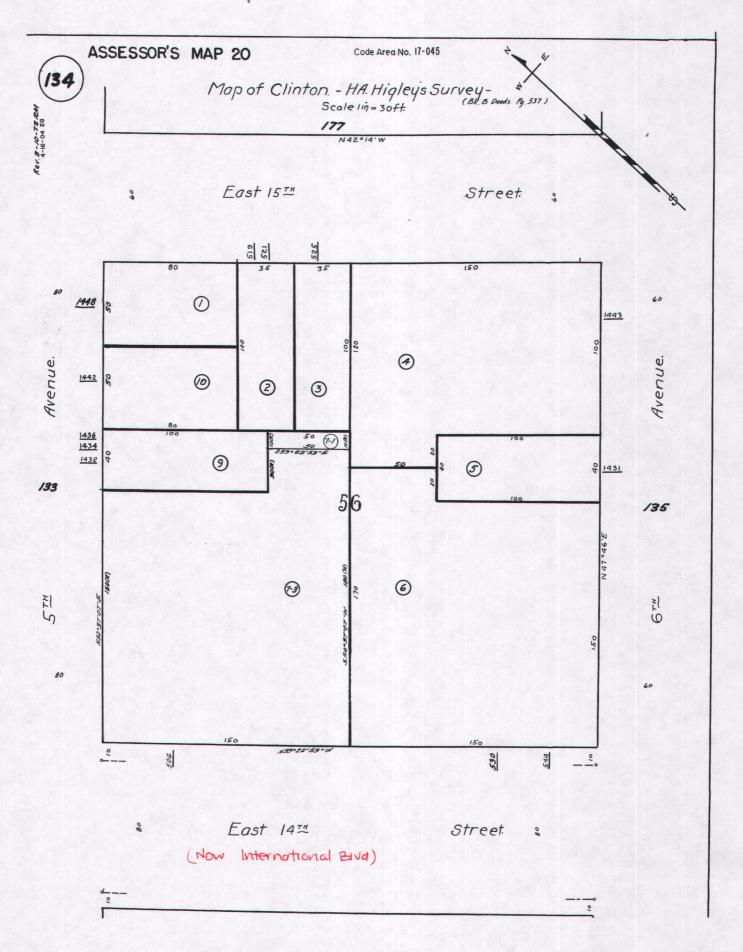
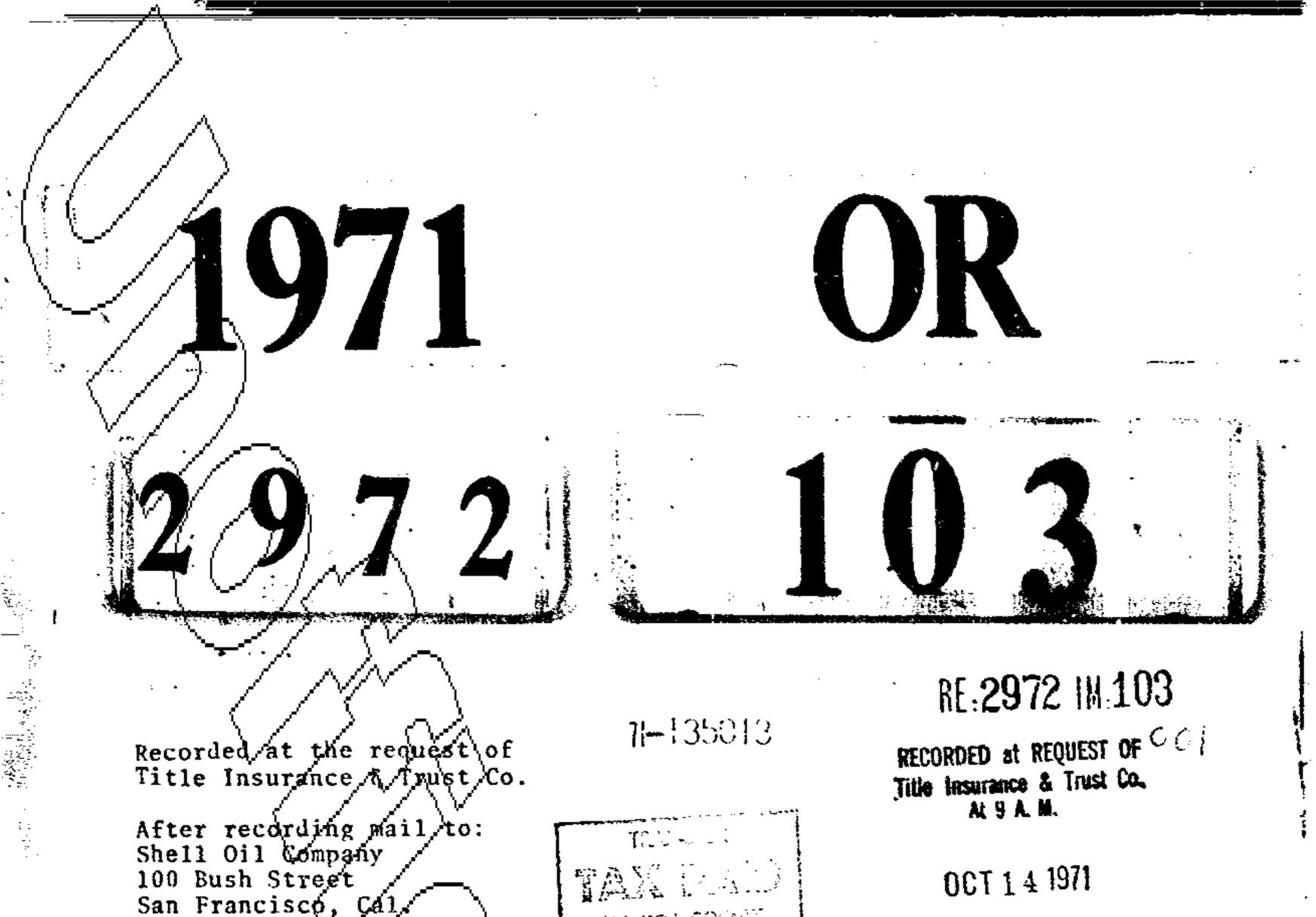
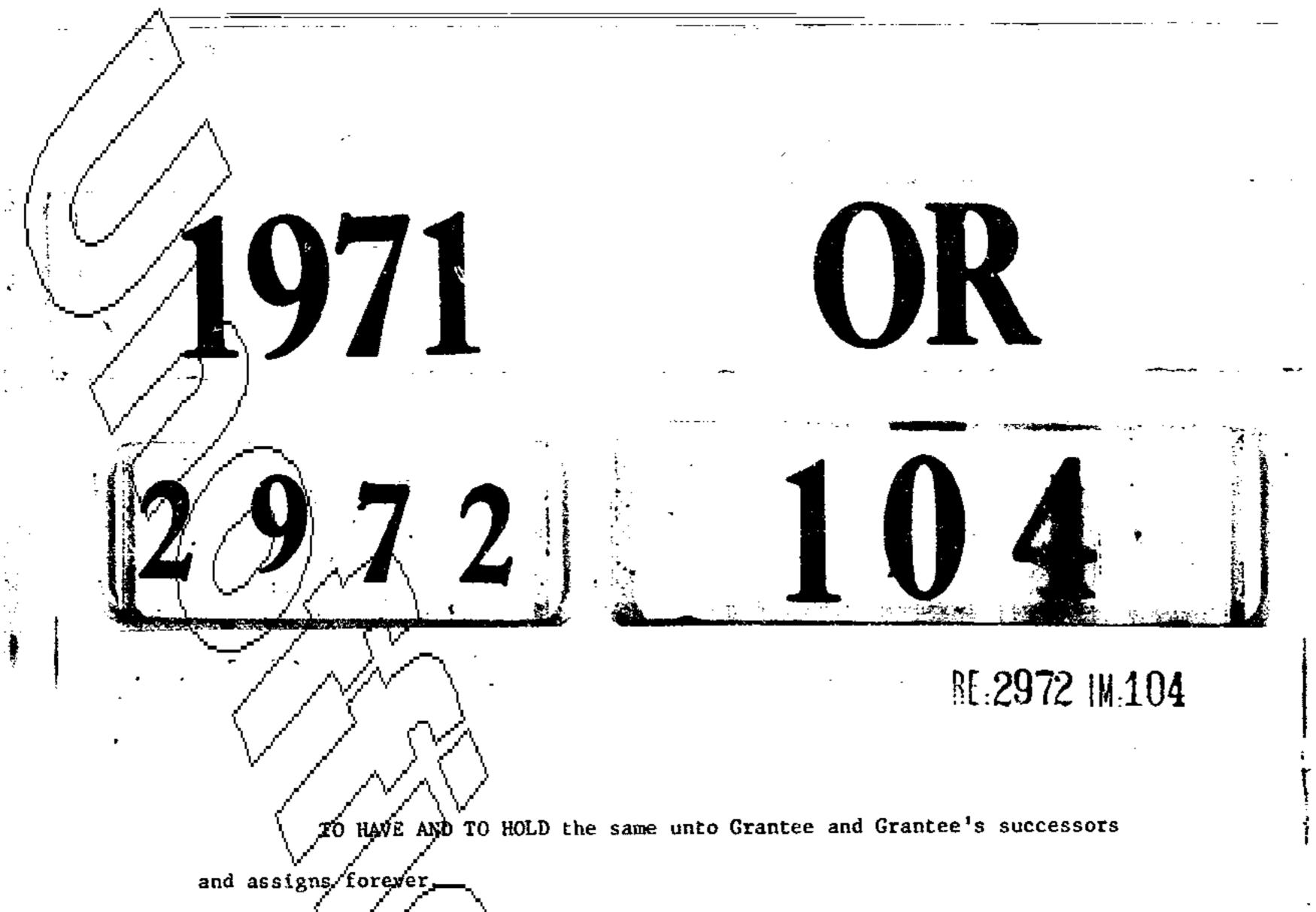
DELETE

For Assessment Use Only





ALAMEDA COURCE OFFICIAL RECORDS OF BLANEDA COUNTY, CALIFORNIA Mail tax statements, to: JACK G. BLUE Same as above WARRANTY DEED COUNTY RECORDER October 7th THIS IS A DEED dated <u>____, 1971</u> by and BONNIE J. MARTINEAU, his wife FRANK D. MARTINEAU/of 5412 East Gage Avenue in Bell, California (herein called "Grantor", whether one or more), to SHELL OIL COMFANY, a Delaware corporation with offices at 100 Bush Street in San Francisco, Californía (herein called "Grantee") GRANTOR, for good and valuable consideration received, hereby grants to Grantee the following described Predises situated in Oakland, County of Alameda, State of California: The land referred to herein is situated in the State of California, County of Alameda, City of Oakland, described as follows: That portion of Block 56 of Higley's Map of Clinton, recorded in Book "B" of Baeds, page 537, records of Alameda County, California, described as follows: Beginning at the intersection of the northeasterly line of East 14th Street, with the southeasterly line of 5th Avenue; thence North 50°37/07" Ease along said southeasterly line of \$th Avenue, 150.00 feet to a point distant South 50°37'07" West, 140.00 feet from the intersection of said southeasterly line of 5th Avenue with the southwesterly line of East 15th Street; thence South 39°22'53" East, 100.00 feet; thence North 50°37'07" East, 30.00/feet; thence South 39°22'53" East, 50.00 feet; thence South 50° 37'07" West, 180.00 feet to said northeasterly/line of East 14th Street; thence North 39 22'53 West, 150.00 feet to the point of beginning) together with all easements, rights, privileges and appurtenances thereto, all buildings and land improvements thereon, and all of Grantor's right, title and interest (if any) in all public ways adjoining the premises;



GRANTOR covenants with Grantse that: (1) Grantor is seized of the Premises in fee simple and has good right to convey the same; (2) Grantee shall quietly mjoy the Premises; (3) the Premises are free from all encumbrances, except as hereinabove specified; (4) Grantor will execute or procure any necessary further assurances of title; and (5) Grantor will forever warrant and defend the title to the Premises against the claims of all persons whomsoever. These covenants are joint and several, shall bind Grantor's heirs, administrators, executors, successors and assigns, and shall inure to the benefit of Grantee's successors and assigns.

EXECUTED by Grantor as of the date first herein specified.

FRANK

WITNESSES:

D. MARTINEAU

ne D. Martineau on

(h

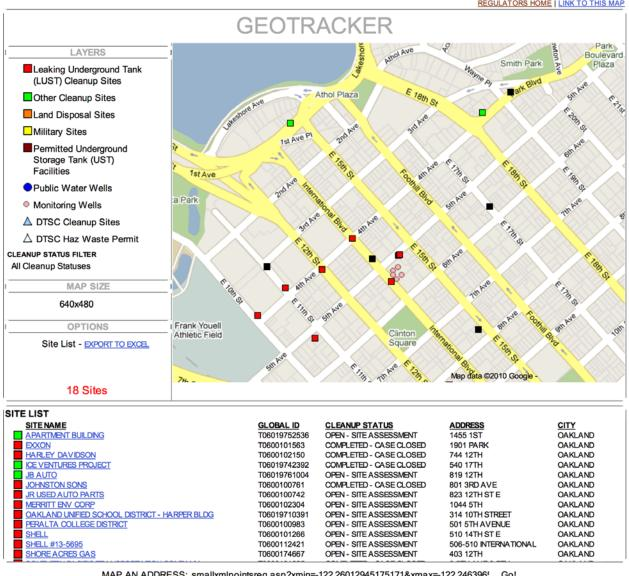
Ulenn (Seal)

ŝ TO 447 C (\mathbf{T}) (Individual) STATE OF CALIFORNIA . **!** 38. Los Angeles 7-1355 COUNTY OF.___ On October 7, 1971 before me, the undersigned, a Notary Public in fast for said State, personally appeared ______ HERE Frank D. Martineau and Bonnie J. Martineau known 10 me to be the person S whose name S are subscribed to the within instrument and acknowledged that they executed the same. OFFICIAL EDVIARD WITNESS my hand and official scal-Signature Edward K. Var LOS A GLUES OF My Commission Expression. 1 Name (Typed or Printed) (This area for official notarial sea -2-

- - - - - -

GeoTracker





MAP AN ADDRESS: smallxmlpointsreg.asp?xmin=-122.26012945175171&xmax=-122.246396! Go!

3/19/10 6:20 A M

Activities Report		Go	CKER HOME MANAGE PROJEC	CTS REPORTS SEARCH LOGOL
SHELL (T0600101	266) - MAP THIS SIT	E		OPEN - SITE ASSESSMENT
510 14TH ST E OAKLAND , CA 9 ALAMEDA COUN	ITY	ACTIVITIES REPORT	CLEANUP OVERSIGHT AG ALAMEDA COUNTY LOP (I SAN FRANCISCO BAY RWO	
VIEW PRINTABLE CA	SE SUMMARY FOR TH	HIS SITE		
ACTIVITIES REP		TYPE FILTER: Show All Activities	Go	* INDICATES A REVISED DUE DATE
ACTIVITIES REP		YPE FILTER: Show All Activities	Go NEW COMPLIANCE RESPONSE	
ACTIVITIES REP	ORT ACTIVITY T	YPE FILTER: Show All Activities		INDICATES A REVISED DUE DATE SCHEDULE RECURRING ACTION DESCRIPTION
ACTIVITIES REP	ORT ACTIVITY T	YPE FILTER: Show All Activities FION SCHEDULE I		SCHEDULE RECURRING
ACTIVITIES REP SCHEDULE N	PORT ACTIVITY T EW REGULATORY ACT ACTION	YPE FILTER: Show All Activities FION SCHEDULE I ACTION DATE		SCHEDULE RECURRING

LOGGED IN AS PKHATRI

CONTACT GEOTRACKER HELP

SHELL

SHELL

3/19/10 6:21 A M

Project Information	Go	GEOTRACKER HOME MANAGE PROJECTS REPORTS SEARCH LOGOUT	
SHELL (T0600101266) - MAP THIS SITE		OPEN - SITE ASSESSM ENT	
510 14TH ST E OAKLAND , CA 94606 ALAMEDA COUNTY <u>VIEW PRINTABLE CASE SUMMARY FOR THIS SITE</u>	ACTIMITIES REPORT PUBLIC WEBPAGE	CLEANUP OVERSIGHT AGENCIES ALAMEDA COUNTY LOP (LEAD) - CASE #: 202 SAN FRANCISCO BAY RWQCB (REGION 2) - CASE #: 01-1371	
PROJECT INFORMATION	PROJECT STATUS HISTORY	✓ Save Changes	
SITE TYPE LUST Cleanup Site	STATUS Open - Site Assessment	<u>STATUS DATE</u> 8/22/1996	
FUNDING FOR CLEANUP	FILE LOCATION	RP ID ENTIFICATION RP ID DATE	
HUMAN HEALTH EXPOSURE - INFO	GROUNDWATER MIGRATION - INFO	FINAL REMEDY FOR CLEANUP	
CONTROLLED? DATE	CONTROLLED? DATE	SELECTED? DATE IMPLEMENTED? DATE	
SITE HISTORY (PUBLIC)			
CLEANUP OV ERSIGHT AGENCIES			
CASE NUMBER 202 01-1371	CLEANUP OVERSIGHT AGENCY ALAMEDA COUNTY LOP SAN FRANCISCO BAY RWQCB (REGION 2)	LEAD DATE END DATE 6/8/1988	
LATITUDE/LONGITUDE INFORMATION MUST BE IN THE GEOGRAPHIC NAD83 COORDINATE SYSTEM: LATITUDE LONGITUDE BUFFER (IN FEET) 37.796094 -122.253254 50			
CLICK HERE TO RE-POSITION THIS PROJECT ON THE MAP			
	SPELL CH	ECK	

LOGGED IN AS PKHATRI

CONTACT GEOTRACKER HELP

SHELL

Project Summary	GO	ER HOME MANAGE PROJECTS REPORTS SEARCH LOGOU
SHELL (T0600101266) - MAP 1	THIS SITE	OPEN - SITE ASSESSM ENT
510 14TH ST E OAKLAND , CA 94606 ALAMEDA COUNTY <u>VIEW PRINTABLE CASE SUMMARY</u>	ACTIVITIES REPORT PUBLIC WEBPAGE FOR THIS SITE	CLEANUP OVERSIGHT AGENCIES ALAMEDA COUNTY LOP (LEAD) - CASE #: 202 SAN FRANCISCO BAY RWQCB (REGION 2) - CASE #: 01-1371
PROJECT INFO SITE TYPE LUST CLEANUP SITE	<u>STATUS</u> OPEN - SITE ASSESSMENT	<u>STATUS DATE</u> 8/22/1996
CONTACTS THERE ARE CURRENTLY NO CON	TACTS ASSOCIATED WITH THIS PROJECT	

LOGGED IN AS PKHATRI

CONTACT GEOTRACKER HELP

SHELL

3/19/10 6:22 AM

Risk Information	Go	GEOTRACKER HOME MANAGE PROJECTS REPORTS SEARCH LOGOUT		
SHELL (T0600101266) - MAP THIS SITE		OPEN - SITE ASSESSMENT		
510 14TH ST E OAKLAND , CA 94606 ALAMEDA COUNTY <u>VIEW PRINTABLE CASE SUMMARY FOR THIS SIT</u>	ACTIVITIES REPORT PUBLIC WEBPAGE	CLEANUP OVERSIGHT AGENCIES ALAMEDA COUNTY LOP (LEAD) - CASE #: 202 SAN FRANCISCO BAY RWQCB (REGION 2) - CASE #: 01-1371		
RISK INFORMATION		Save Changes		
	CONTAMINANT(S) OF CONCERN GASOLINE	INTERNAL PRIORITY (OPTIONAL)		
REDEVELOPMENT PLANNED - INFO YES NO BENEFICIAL USE		NONE SPECIFIED		
NONE SPECIFIED MEDIA OF CONCERN NONE SPECIFIED VIII NERABILITY BASIS				
VULNERABILITY BASIS ADDITIONAL RISK DESCRIPTION (IF NEEDED)				
# IMPACTED DRINKING WATER WELLS WELL IMPACT DESCRIPTION	<u>DRINKING WATER SUPPLY SHUT DO</u> YES NO	WM THERE ARE 0 DHS SUPPLY WELLS WITHIN 1/2 MILE OF THIS SITE (INCLUDING SITE BUFFER)		
REPORT DATE 6/8/1988		RELEASE DESCRIPTION		
STOP DATE STOP METHOD 6/8/1988		STOP DESCRIPTION		
DISCHARGE DATE DISCHARGE CAU STRUCTURAL FAI		DISCHARGE DESCRIPTION		
DISCOVERED DATE HOW DISCOVERE 6/8/1988 TANK CLOSURE	D			
QUANTITY (GALLONS) HAZMA	INCIDENT FILED WITH OES?	LEAK CONFIRMED AS A VAPOR RELEASE?		
	SPELL C	CHECK		

LOGGED IN AS PKHATRI

CONTACT GEOTRACKER HELP

Page 1 of 1

	Assessor's Office		Help New Query
of alking	Property Value System		
History	Value Transfer Map Glos	sary	

Parcel Number: 20-134-8 Inactive: Y Property Address: 5TH AVE, OAKLAND, CA 00000

Adobe Acrobat Reader 5.0 or newer is required to view the maps. Click here to download.

<u>Map 1</u>

All information on this site is to be assumed accurate for property assessment purposes only, and is based upon the Assessor's knowledge of each property. Caution is advised for use other than its intended purpose.

The Alameda County Intranet site is best viewed in Internet Explorer Version 5.5 or later. Click <u>here</u> for more information regarding supported browsers.

Copyright © 2001 Alameda County

A CONTRACTOR OF THE OWNER OWNER OF THE OWNER	Sor's Office		<u>Help</u> <u>New Query</u>
History Value	Transfer Map	Glossary	
Parcel Number:20-134-7-2 Inact Property Address: 506 E 14TH ST, Parcel History	tive:Y Lien Date:01/01/2009 OAKLAND, CA 94606-2910	Owner:SHELL OIL COM	PANY
Mailing Name	Historical Mailing Address	Document Document Date Number	Value Parcel Use From Count Trans Tax
All information on this site is to be assumed accurate for property assessment purposes only, and is based upon the Assessor's knowledge of each property. Caution is advised for use other than its intended purpose.			
The Alameda County Intranet site is best viewed in Internet Explorer Version 5.5 or later. Click <u>here</u> for more information regarding supported browsers.			

Copyright © 2001 Alameda County