Wickham, Jerry, Env. Health

From: Sent:	Brandt, Katherine [Katherine.Brandt@arcadis-us.com] Tuesday, October 08, 2013 11:50 AM
То:	Wickham, Jerry, Env. Health
Cc:	JillianHolloway@chevron.com; Henry, Jacob
Subject:	RO436 1771 First Street, Livermore CA - Notification for Well Destruction Activities
Attachments:	351721 Onsite Access Notification Letter_10082013 (3).pdf

Jerry,

Attached is a letter we are sending to the property owner outlining the Well Decommissioning Events for the above referenced site. Below is the planned scheduled if you would like to plan a site visit.

October 11, 2013: Mark for public utility locate October 16, 2013: Conduct private utility locate November 4, 2013 to November 15, 2013: Decommission monitoring and sparge wells at the site

Please let me know if you have any questions regarding the work to be performed.

Kathy

Katherine Brandt | Geologist, Certified Project Manager | <u>katherine.brandt@arcadis-us.com</u> ARCADIS U.S., Inc. | 2000 Powell Street, 7th Floor | Emeryville, CA 94608 T. 510.596.9675 | M. 925.202.7948 | F. 510.652.4906 <u>www.arcadis-us.com</u> ARCADIS, Imagine the result

NOTICE: This e-mail and any files transmitted with it are the property of ARCADIS U.S., Inc. and its affiliates. All rights, including without limitation copyright, are reserved. The proprietary information contained in this e-mail message, and any files transmitted with it, is intended for the use of the recipient(s) named above. If the reader of this e-mail is not the intended recipient, you are hereby notified that you have received this e-mail in error and that any review, distribution or copying of this e-mail or any files transmitted with it is strictly prohibited. If you have received this e-mail in error, please notify the sender immediately and delete the original message and any files transmitted. The unauthorized use of this e-mail or any files transmitted with it is prohibited and disclaimed by ARCADIS U.S., Inc. and its affiliates. Nothing herein is intended to constitute the offering or performance of services where otherwise restricted by law.



Thomas and Celine Vadakkekunnel 481 Peacock Court Dublin, CA 94568

Subject:

Access Notification – Well Abandonment Schedule 76 Service Station No. 4186 1771 First Street, Livermore, California Fuel Leak Case No.: RO0000436

To Whom This May Concern:

On behalf of Chevron Environmental Management Company (CEMC), ARCADIS U.S., Inc. (ARCADIS) has prepared this letter to notify all applicable parties of the specific work dates of well decommissioning activities associated with 76 Service Station No. 4186 located at 1771 First Street in Livermore, California (site; Figure 1).

As you are aware, CEMC has been working under the direction of the Alameda County Environmental Health (ACEH) to address a historical hydrocarbon release from the service station. ACEH issued a letter dated September 23, 2013 approving well destruction of all monitoring and soil vapor wells associated with the site (Figure 2) in order to receive case closure.

ARCADIS will require access to your property on the following dates:

- · October 11, 2013: Mark for public utility locate
- · October 16, 2013: Conduct private utility locate
- November 4, 2013 to November 15, 2013: Decommission monitoring and sparge wells at the site

Please note that our schedule may vary due to unforeseen circumstances and based on field conditions. If there is a significant change to this schedule, we will notify you immediately.

Should you have any questions or need additional information, please do not hesitate to contact me by phone at 510.596.9675, or by email at Katherine.Brandt@arcadis-us.com.

ARCADIS U.S., Inc. 2000 Powell Street Suite 700 Emeryville California 94608 Tel 510 652 4500 Fax 510 652 4906 www.arcadis-us.com

ENVIRONMENT

Date: October 8, 2013

Contact: Katherine Brandt

Phone: 510.596.9675

Email: Katherine.Brandt@arcadisus.com

Our ref: B0047942.2013

ARCADIS

Access Notification Chevron Site #351721 October 8, 2013

Sincerely,

ARCADIS

Katherine Bromat

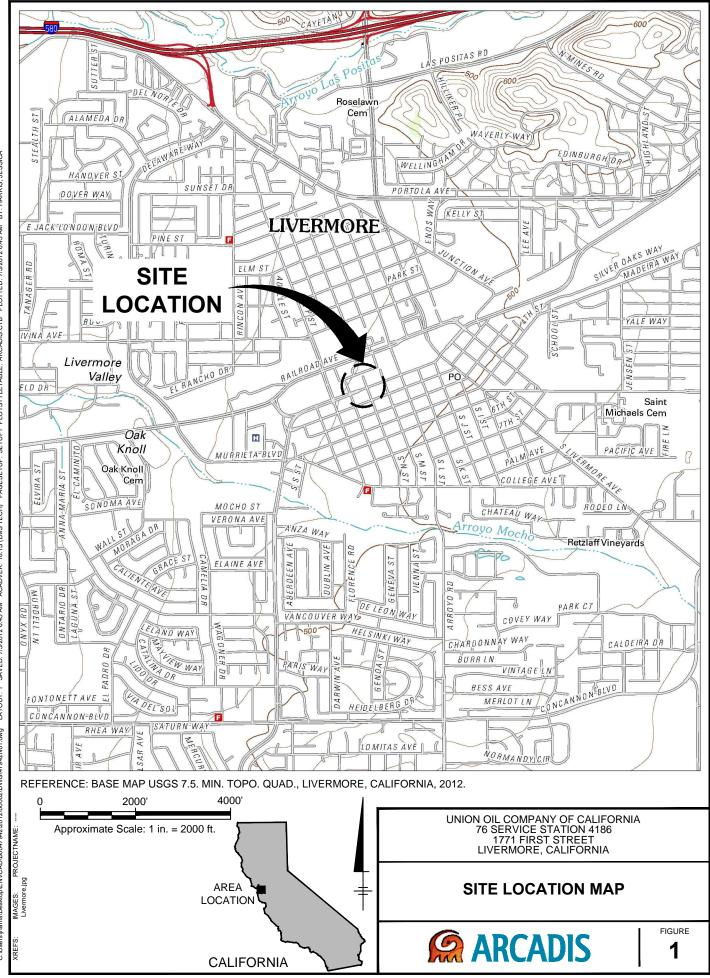
Katherine Brandt

Project Manager

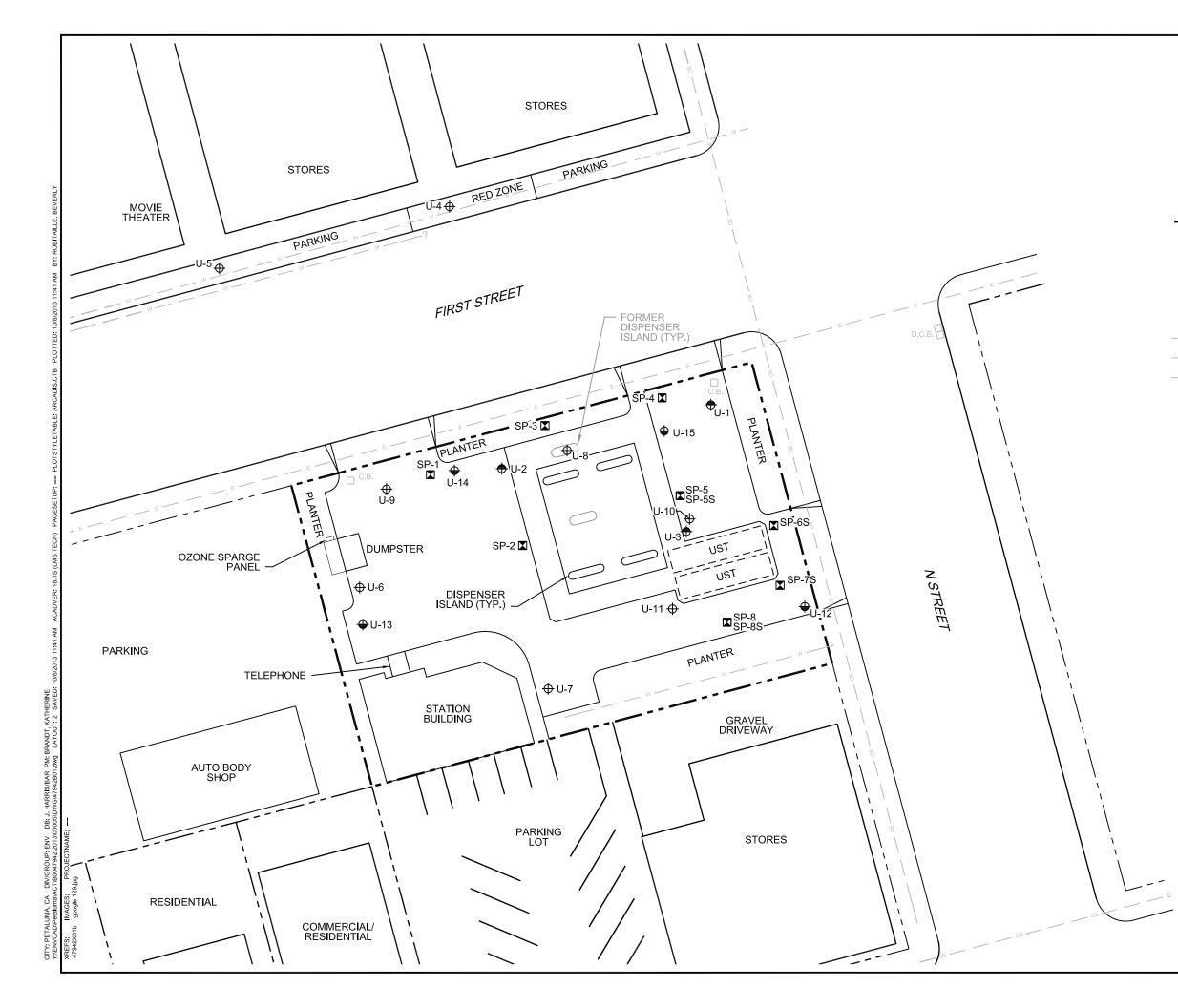
Copies: Ms. Jillian Holloway, CEMC (STRATA) Mr. Jerry Wickham, ACEH (e-mail)

Figures:

Figure 1Site Location MapFigure 2Site Plan



BY: HARRIS, JESSICA PLOTTED: 7/5/2012 6:45 AM ARCADIS.CTB PLOTSTYLETABLE: SETUP1 PAGESETUP: ACADVER: 18.1S (LMS TECH) SAVED: 7/5/2012 6:45 AM LAYOUT: 1 gwb. MA, CA DIV/GROUP: ENV DB: J. HARRIS \Desktop\ENVCAD\B0047942\2012\00002\DWG\47942N01. PETALUMA, CA C:\Use CITX:



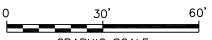
LEGEND

	PROPERTY BOUNDARY
U-1 	SHALLOW ZONE MONITORING WELL
∪-6⊕	INTERMEDIATE ZONE MONITORING WELL
U-15 🕁	DEEP ZONE MONITORING WELL
SP-1 📕	OZONE SPARGE POINT
С.В.	STORM DRAIN
— — E —	UNDERGROUND ELECTRIC
\/	UNDERGROUND WATER
OE	OVERHEAD ELECTRIC

NOTES:

BASE MAP PROVIDED BY CRA, DATED 1/28/2011.
BASED ON A MAP PROVIDED BY DELTA
ENVIRONMENTAL CONSULTANTS, FIGURE 2, TITLED
"SITE MAP", DATED 12/14/2005.

2. ALL SITE FEATURES AND LOCATIONS ARE APPROXIMATE.



GRAPHIC SCALE

UNION OIL COMPANY OF CALIFORNIA 76 SERVICE STATION 4186 1771 FIRST STREET LIVERMORE, CALIFORNIA

SITE PLAN



FIGURE

+