DESERT PETROLEUM INC.

RECEIVED

9:16 am, Aug 02, 2011 Alameda County Environmental Health

July 25, 2011

Mr. Jerry Wickham Alameda County Health Care Services Environmental Health Services 1131 Harbor Bay Parkway, Suite 250 Alameda, CA 94502-6577 (510) 567-6791 FACSMILE (510) 337-9335

RE: The following report documents the Update Status of the treatment system operations from April 6 – June 29, 2011 with pumping from wells RS5 and T1 for Former Desert Petroleum Site DP793, 4035 Park Blvd., Oakland, California 94602.

Dear Mr. Wickham:

I have reviewed the enclosed report that I contracted Western Geo-Engineers to prepare.

I declare, under penalty of perjury, that the information and/or recommendations contained in the attached report are true and correct to the best of my knowledge.

Sincerely,

William Thompson, Desert Petroleum, Inc.

7/25/11 Date

JUNE 2011 UPDATE STATUS REPORT

FORMER DESERT SITE DP 793 4035 PARK BLVD. OAKLAND, CA.

FOR

DESERT PETROLEUM

JULY 25, 2011

BY

-WEGE-WESTERN GEO-ENGINEERS 1386 E. BEAMER STREET WOODLAND, CALIFORNIA 95776 (530) 668-5300

TABLE OF CONTENTS

1.0 SITE LOCATION AND IDENTIFICATION NUMBERS	3
2.0 SITE INVESTIGATION/REMEDIATION CHRONOLOGY	3
3.0 LOCAL GEOLOGY	7
3.1 Geomorphology	
3.2 Stratigraphy	
Station Property	8
Backyard Sewer Lateral Route	8
Brighton Avenue	
4.0 WORK PERFORMED, April 6, - June 29, 2011	8
5.0 COLLECTION AND ANALYSIS OF GROUNDWATER SAMPLES	8
5.1 Depth to Water Measurements	9
6.0 RESULTS OF GROUNDWATER MONITORING	9
6.1 Groundwater Gradient and Flow Direction	
6.2 Results of Certified Analysis of Groundwater Samples	
Total Petroleum Hydrocarbons - gasoline	9
Benzene	
MtBE	
Toluene	
Ethylbenzene	
Xylenes	
7.0 PUMPING ON-SITE WELL RS05	
8.0 PUMPING OFF-SITE TRENCH WELL T1	
9.0 FREE PHASE FLOATING PRODUCT REMOVAL	12
10.0 SUMMARY	
10.1 Comment to the "Compliance Schedule" noted in the July 11, 2011 Alameda County Work Plan Reject	ion letter
the following scheduling problems are noted	14
November 18, 2010 – Resume groundwater extracton from well RS-5	14
• November 30, 2010 – Complete permitting process for excavation and submit a schedule for A	CEH
review for planning and implementing excavation with excavation start date no later than May 30, 2	2011. . 15
• December 6, 2010 – Begin construction of treatment compound for intercept trench	
• January 6, 2011 – Treatment compound operational.	
11.0 RECOMMENDATIONS	16
12.0 TIME FRAME	17
13.0 LIMITATIONS	17
List of Tables	
1. Groundwater Elevation and Certified Analytical Results	
2. Groundwater Electron Acceptor Results	
 Waste Water Discharge Carbon Influent (TPHg Removed) 	
5. Soil Sample Certified Analytical Results	
List of Figures	
Area Base Map "Geotracker"	
 Portion of USGS Oakland East 7.5 Minute Quadrangle Sample Location Figure 	
4. Groundwater Gradinet, June 29, 2011	
5. Groundwater Gradient, April 6, 2011	
Titled a C. A. 11	
List of Appendices	

DP 793 June 2011 Update

A. Laboratory Report s
B. Correspondence from Alameda County Health

July 25, 2011

Mr. Bill Thompson Desert Petroleum 3781 Telegraph Road Ventura, CA 93003 (805) 644-6784 FAX (805) 654-0720

Dear Mr. Thompson:

The following report documents the June 2011 update status at DP793, 4035 Park Blvd., Oakland, California.

1.0 SITE LOCATION AND IDENTIFICATION NUMBERS

Former Desert Petroleum #793 is a non-active service station (USTs and associated piping removed June 23, 1994), located on the northwest corner of the intersection of Park Boulevard and Hampel Street at 4035 Park Blvd., Oakland, California (Figure 1). The site is located in projected section 32; T1S; R3W; MDB&M at an approximate elevation of 210 feet above mean sea level (Figure 2).

East Bay Municipal Utility District - Sewer Discharge Permit #50435501, Alameda County Local Oversight STID 1248
San Francisco Bay Regional Board (Region 2) Case # 01-0170
Facility/Leak Site ID# T0600100158

2.0 SITE INVESTIGATION/REMEDIATION CHRONOLOGY

November 30, 1989	Alameda County Health Department (Mr. Ariu Levi) notified Desert
	Petroleum that gasoline was trickling into a sewer on Brighton Avenue
	through a crack in the bottom of the sewer access. Desert Petroleum's area
	manager sent to site to reconstruct and audit tank inventories and sales
	records. The audit indicated overages on all tanks.
December 1, 1989	Desert Petroleum contacted the station tenant, Mr. Jason Gopad, and advised
	him to test the fuel tanks and associated piping.
December 5, 1989	The retail fueling facility was closed.
December 6, 1989	Mr. Gopad had the underground storage tanks tested. The test results were inconclusive.
December 7, 1989	All fuel was removed from the underground storage tanks. The product lines
	were tested by Walton Engineering. The regular leaded and super unleaded
	lines passed. The regular unleaded line failed. A 1/2 inch hole in the 2 inch
	unleaded supply line was located beneath the eastern pump island. An
	ultrasound investigation was conducted to determine the location of the
	onsite sewer line. An onsite soil gas survey was conducted and indicated

contamination associated with the pump islands and the sewer line on the western edge of the property.

December 8, 1989 Desert Petroleum submitted Unauthorized Release Report, drilling permits for site assessment obtained from Alameda County Flood Control and Water

Conservation District, Zone 7, Underground Service Alert was notified.

December 11, 1989 Onsite drilling/sampling and well installation initiated, i.e., sample borings RS-1, RS-2, RS-3, RS-5 and RS-4. Groundwater monitoring wells installed into borings RS-1, RS-5, and RS-6. Vapor extraction well installed into

boring RS-2.

December 12, 1989 Encroachment permit secured from the City of Oakland for assessment work in Brighton Avenue. Sample boring RS-4 drilled and sampled just east of

the sewer access in Brighton Avenue to the 10 foot depth.

December 13, 1989 The area northeast of the sewer access was excavated with a backhoe.

Gasoline appeared to be seeping from the backfill around the sewer line. A water supply line was inadvertently broke (USA markings incorrectly marked the location of this line). A vacuum truck was used to pump out the water/product from the excavation. Approximately 7,200 gallons of water/gasoline was manifested and sent to H & H Shipyard for treatment and disposal. The water line was repaired, perforated 4 inch PVC pipe was placed vertically into the excavation and the excavation backfilled with pea gravel from approximately the 8 foot depth to sub-grade, well RS-7. A portable vapor extraction unit connected to the sewer and RS-7 (operated

during daylight hours).

December 15, 1989 RSI S.A.V.E. vapor extraction system installed and connected to onsite wells

RS01, RS02, RS05 and RS06. It operated continuously for one week, then during daylight hours thereafter due to noise complaints from neighbors. Length of vapor extraction and amounts of hydrocarbons removed not

documented.

July 24, 1990 Soil boring/sampling investigations near the sewer lateral in residential

backyard 1227 Hampel Avenue.

August 21, 1990 Soil boring/sampling investigations near the sewer lateral in residential

backyards 4006 Brighton Avenue and 4010/4012 Brighton Avenue.

December 1990 Commenced quarterly groundwater monitoring.

September 8, 1993 Levine - Fricke, conducted soil boring/sampling investigation at residences

4003 Park Blvd. and 4006 Brighton Avenue. Constructed monitor well at 4003 Park Blvd for property owner of 4003 Park Blvd (not a part of 4035 Park Blvd eiter accompany)

Park Blvd. site assessment/investigation).

June 23, 1994 Removed all USTs and associated piping from 4035 Park Blvd.

August 14, 1995 Over-excavated UST and dispenser areas at 4035 Park Blvd 1700 cubic

yards of non-hazardous soil transported to and disposed at Forward Landfill, Stockton, California. Installed excavation well R3 (6 inch slotted PVC to 15 feet below surface) south of building, backfill excavation to 5 1/2 feet below surface with 1/4 inch pea gravel. Excavating removed monitor well RS-1.

August 16, 1995 Excavated and removed hydraulic hoists from station building.

August 31, 1995	Exploratory excavation at waste oil UST area, north of building and exploratory excavation west of building to 17 feet below surface. Installed
	excavation wells R1 in west excavation and R2 in north excavation.
September 5, 1995	Drill/sampled and installed replacement well for RS01 (MW01).
May 2, 1996	Soil Probe Survey and soil sample borings along sewer route from 4035 Park
	Blvd. through back yards, to Brighton Avenue. Temporary casing set in
	hand augered borings BH-1, BH-2, BH-3, BH-4 and BH-5. Conducted slug
	tests on BH-1, BH-2, BH-3 and BH-5. Not enough water entry into BH-4 to
	conduct test. The following hydraulic conductivities (k) were calculated;
	BH-1 = 0.15 ft/day, $BH-2 = 2.9 ft/day$, $BH-3 = 0.11 ft/day$, and $BH-5 = 4.8 states$
17, 1007	ft/day.
January 17, 1997	Soil Probe Survey Brighton Avenue
August 12, 1999	Installed receptor trench, Brighton Avenue. 148 cubic yards non hazardous
	gasoline contaminated soil transported and disposed of at Vacaville Landfill, Vacaville, California. Installed wells RS08, RS09 and RS10.
October 7, 1999	Pumped 19,451 gallons of gasoline contaminated groundwater from receptor
October 7, 1999	trench, stored in above ground 22,000 gallon Baker tank.
January 24, 2000	Obtained sewer discharge permit from East Bay Municipal Utility District,
, , , , , , , , , , , , , , , , , , ,	started discharge of water stored in Baker tank to city sewer.
May 4, 2000	Started weekly purging of receptor trench well T1 (4 hours once per week).
•	Discharged purged water through water carbon and then to sewer.
February 15, 2001	Set submersible pump in RS05 to pump continuously, continued once a week
	purging of receptor well T1 (46,121 gallons removed from receptor trench
	well).
July 19, 2001	Ceased pumping of RS05 and weekly purging of T1; 62,511 gallons
	removed from T1 and 78,919 gallons removed from RS05 (total 141,430
	gallons of gasoline contaminated groundwater treated and disposed to
March 21, 2002	sewer). Resumed pumping at RS05.
August 6, 2002	246,849 gallons of gasoline contaminated groundwater pumped, treated and
114gust 0, 2002	disposed to sewer.
November 20, 2002	Commenced weekly hand bailing of free phase product from well RS08.
December 12, 2002	Purged receptor trench of 1432 gallons gasoline tainted groundwater.
January 9, 2003	Purged receptor trench of 1349 gallons gasoline tainted groundwater.
January 30, 2003	Purged receptor trench of 1624 gallons gasoline tainted groundwater.
March 13, 2003	Purged receptor trench of 1413 gallons gasoline tainted groundwater.
April 3, 2003	Purged receptor trench of 1305 gallons gasoline tainted groundwater.
April 9, 2003	Demolished existing service station building.
April 15, 2003	Replaced RS05 groundwater recovery pump with WEGE pump, while RS05 pump is serviced.
May 1, 2003	Reinstalled RS05 groundwater recovery pump.
111dy 1, 2003	Submitted Workplan to Investigate Contaminated Soils Above and Below
	the Water Table at the Former Area of the Station Building, 4035 Park Blvd.,
	Oakland, CA.
May 6, 2003	Purged receptor trench of 1589 gallons gasoline tainted groundwater.
May 21, 2003	Purged receptor trench of 2544 gallons gasoline tainted groundwater.

July 17, 2003 August 6, 2003 August 6, 2003 August 13, 2003 September 4, 2003 October 3, 2003 October 16, 2003 December 18, 2004 April 29, 20	June 25, 2003	Purged receptor trench of 1796 gallons gasoline tainted groundwater.
August 6, 2003 Alameda County Health, Scott Secry, phoned Western Geo-Engineers, notifying them not to proceed with workplan. August 13, 2003 Purged receptor trench of 1574 gallons gasoline tainted groundwater. October 16, 2003 Purged receptor trench of 1285 gallons gasoline tainted groundwater. October 16, 2003 Removed water carbon unit #1, placed new water carbon in #2 position and moved #2 water carbon into #1 position. November 20, 2003 Pecember 18, 2003 January 22, 2004 Purged receptor trench of 1303 gallons gasoline tainted groundwater. Purged receptor trench of 1303 gallons gasoline tainted groundwater. Purged receptor trench of 102 gallons gasoline tainted groundwater. Purged receptor trench of 102 gallons gasoline tainted groundwater. Purged receptor trench of 102 gallons gasoline tainted groundwater. Purged receptor trench of 102 gallons gasoline tainted groundwater. Purged receptor trench of 1405 gallons gasoline tainted groundwater. Purged receptor trench of 1405 gallons gasoline tainted groundwater. Purged receptor trench of 1405 gallons gasoline tainted groundwater. Purged receptor trench of 1405 gallons gasoline tainted groundwater. Purged receptor trench of 1579 gallons gasoline tainted groundwater. Purged receptor trench of 1759 gallons gasoline tainted groundwater. Purged receptor trench of 1579 gallons gasoline tainted groundwater. Purged receptor trench of 1579 gallons gasoline tainted groundwater. Purged receptor trench of 1579 gallons gasoline tainted groundwater. Purged receptor trench of 1575 gallons gasoline tainted groundwater. Purged receptor trench of 1575 gallons gasoline tainted groundwater. Purged receptor trench of 1575 gallons gasoline tainted groundwater. Purged receptor trench of 1575 gallons gasoline tainted groundwater. Purged receptor trench of 1575 gallons gasoline tainted groundwater. Purged receptor trench of 1575 gallons gasoline tainted groundwater. Purged receptor trench of 1575 gallons gasoline tainted groundwater. Purged receptor trench of		
August 13, 2003 September 4, 2003 October 3, 2003 October 16, 2003 October 16, 2003 October 16, 2003 October 16, 2003 December 18, 2003 December 18, 2004 March 29, 2004 March 29, 2004 September 21, 2005 September 21, 2005 Performed 1/4ly well samplings. September 21, 2006 March 23, 2004 September 21, 2006 Performed 1/4ly well samplings.	_	
August 13, 2003 September 4, 2003 October 3, 2003 October 16, 2003 October 16, 2003 October 16, 2003 October 16, 2003 December 18, 2003 December 18, 2004 March 29, 2004 March 29, 2004 September 21, 2005 September 21, 2005 Performed 1/4ly well samplings. September 21, 2006 March 23, 2004 September 21, 2006 Performed 1/4ly well samplings.	August 6, 2003	Alameda County Health, Scott Seery, phoned Western Geo-Engineers,
August 13, 2003 September 4, 2003 October 3, 2003 October 16, 2003 November 20, 2003 December 18, 2003 January 22, 2004 March 30, 2004 April 29, 2004 April 29, 2004 April 29, 2004 June 30, 2004 April 29, 2004 September 24, 2004 September 28, 2004 September 28, 2004 September 28, 2004 Cotober 15, 2004 Cotober 15, 2004 September 28, 2004 December 18, 2005 September 28, 2004 September 29, 2004 September 29, 2004 Cotober 15, 2005 September 30, 2006 September 31, 2005 February 13, 2006 September 21, 2005 February 13, 2006 Cotober 19, 2006 November 27, 2006 December 13, 2006 November 27, 2006 November 27, 2006 September 13, 2006 November 27, 2006 September 13, 2006 November 27, 2006 November 27, 2006 November 27, 2006 September 13, 2006 November 27, 2006 September 13, 2006 September 27, 2006 September 28, 2006 September 29, 2006 September 2007 September 2		
September 4, 2003 October 3, 2003 October 16, 2003 October 16, 2003 Purged receptor trench of 1285 gallons gasoline tainted groundwater. Purged receptor trench of 1285 gallons gasoline tainted groundwater. November 20, 2003 Purged receptor trench of 1303 gallons gasoline tainted groundwater. Purged receptor trench of 1303 gallons gasoline tainted groundwater. Purged receptor trench of 1303 gallons gasoline tainted groundwater. Purged receptor trench of 1755 gallons gasoline tainted groundwater. Purged receptor trench of 102 gallons gasoline tainted groundwater. Purged receptor trench of 1755 gallons gasoline tainted groundwater. Purged receptor trench of 1755 gallons gasoline tainted groundwater. Purged receptor trench of 1755 gallons gasoline tainted groundwater. Purged receptor trench of 1759 gallons gasoline tainted groundwater. Purged receptor trench of 1759 gallons gasoline tainted groundwater. Purged receptor trench of 1647 gallons gasoline tainted groundwater. Purged receptor trench of 1759 gallons gasoline tainted groundwater. Purged receptor trench of 1759 gallons gasoline tainted groundwater. Purged receptor trench of 1759 gallons gasoline tainted groundwater. Purged receptor trench of 1759 gallons gasoline tainted groundwater. Purged receptor trench of 1759 gallons gasoline tainted groundwater. Purged receptor trench of 1759 gallons gasoline tainted groundwater. Purged receptor trench of 1759 gallons gasoline tainted groundwater. Purged receptor trench of 1759 gallons gasoline tainted groundwater. Purged receptor trench of 1759 gallons gasoline tainted groundwater. Purged receptor trench of 1759 gallons gasoline tainted groundwater. Purged receptor trench of 1759 gallons gasoline tainted groundwater. Purged receptor trench of 1759 gallons gasoline tainted groundwater. Purged receptor trench of 1759 gallons gasoline tainted groundwater. Purged receptor trench of 1759 gallons gasoline tainted groundwater. Purged receptor trench of 1759 gallons gasoline tainted groundwater. Purged receptor trench of 180	August 13, 2003	1 1
October 3, 2003 October 16, 2003 Corbober 16, 2003 November 20, 2003 December 18, 2003 December 18, 2003 December 18, 2004 March 30, 2004 April 29, 2004 March 30, 2004 April 29, 2004 May 27, 2004 Durged receptor trench of 1030 gallons gasoline tainted groundwater. Purged receptor trench of 102 gallons gasoline tainted groundwater. Purged receptor trench of 102 gallons gasoline tainted groundwater. Purged receptor trench of 102 gallons gasoline tainted groundwater. Purged receptor trench of 102 gallons gasoline tainted groundwater. Purged receptor trench of 106 gallons gasoline tainted groundwater. Purged receptor trench of 106 gallons gasoline tainted groundwater. Purged receptor trench of 106 gallons gasoline tainted groundwater. Purged receptor trench of 106 gallons gasoline tainted groundwater. Purged receptor trench of 106 gallons gasoline tainted groundwater. Purged receptor trench of 106 gallons gasoline tainted groundwater. Purged receptor trench of 106 gallons gasoline tainted groundwater. Purged receptor trench of 106 gallons gasoline tainted groundwater. Purged receptor trench of 106 gallons gasoline tainted groundwater. Purged receptor trench of 106 gallons gasoline tainted groundwater. Purged receptor trench of 106 gallons gasoline tainted groundwater. Purged receptor trench of 106 gallons gasoline tainted groundwater. Purged receptor trench of 106 gallons gasoline tainted groundwater. Purged receptor trench of 1075 gallons gasoline tainted groundwater. Purged receptor trench of 1075 gallons gasoline tainted groundwater. Purged receptor trench of 1075 gallons gasoline tainted groundwater. Purged receptor trench of 1075 gallons gasoline tainted groundwater. Purged receptor trench of 106 gallons gasoline tainted groundwater. Purged receptor trench of 1075 gallons gasoline tainted groundwater. Purged receptor trench of 1064 gallons gasoline tainted groundwater. Purged receptor trench of 1064 gallons gasoline tainted groundwater. Purged receptor trench of 1064 gallons gasoline tainted groundwater. Purge	_	
October 16, 2003 November 20, 2003 December 18, 2003 December 18, 2003 January 22, 2004 February 26, 2004 April 29, 2004 May 13, 2004 May 27, 2004 June 30, 2004 June 30, 2004 September 24, 2004 September 28, 2004 Cotober 15, 2004 December 8, 2004 December 18, 2005 December 18, 2005 December 30, 2004 April 29, 2004 May 27, 2004 June 30, 2004 September 24, 2004 December 28, 2004 December 30, 2004 December 15, 2004 December 15, 2005 December 8, 2004 December 9-16, 2004 March 28, 2005 December 13, 2006 March 23, 2005 December 13, 2006 March 23, 2005 December 13, 2006 November 27, 2006 December 13, 2006 November 27, 2006 November 27, 2006 November 27, 2006 December 13, 2006 November 27, 2006 November 27, 2006 December 13, 2006 November 27, 2006 November 27, 2006 December 13, 2006 December 13, 2006 December 13, 2006 December 13, 2006 December 24, 2005 December 25, 2004 December 26, 2004 December 26, 2004 December 27, 2005 December 27, 2005 December 28, 2004 December 29, 2004 December 20, 2005 December 20, 2005 December 20, 2005 December 20, 2006 December 30, 2004 December 20, 2006 December 20, 2006	•	
November 20, 2003 November 20, 2004 November 18, 2003 January 22, 2004 February 26, 2004 March 30, 2004 March 30, 2004 May 27, 2004 September 24, 2004 September 28, 2004 Cotober 15, 2004 October 15, 2004 March 23, 2005 March 23, 2005 March 23, 2005 March 23, 2005 March 23, 2006 March 23, 2006 March 23, 2006 March 28, 2006 March 21, 2005 September 13, 2006 March 28, 2006 March 29, 2006 March 21, 2005 September 13, 2006 October 19, 2006 November 27, 2006 Destroyed mointor wells MWOI, RS02 and RS06. Conducted hand auger soil and groundwater sampling downgradient of RS09.		
November 20, 2003 December 18, 2003 December 18, 2004 Agril 22, 2004 March 30, 2004 Agril 29, 2004 May 13, 2004 May 13, 2004 May 27, 2004 June 27, 2004 June 30, 2004 September 24, 2004 September 28, 2004 Cotober 15, 2004 Document 8, 2004 Agril 20, 2004 September 28, 2005 December 8, 2004 December 8, 2004 December 8, 2004 December 9, 2005 December 9, 2005 December 1, 2005 September 21, 2005 February 13, 2006 March 23, 2005 December 7, 2005 December 1, 2005 September 1, 2005 September 1, 2005 September 1, 2005 September 1, 2006 September 2, 2006 September 2, 2005 September 2, 2005 September 2, 2005 September 2, 2004 December 3, 2006 September 4, 2006 September 5, 2006 September 6, 2006 September 7, 2005 September 8, 2006 September 9, 2006 September 9, 2006 September 9, 2006 September 1, 2006 September 1, 2006 September 1, 2006 September 2, 2006 September 3, 2006 September 4, 2006 September 5, 2006 September 6, 2007 September 7, 2006 September 8, 2006 September 8, 2006 September 9, 2007 September 8, 2006 September 9, 2007 Sep	,	1
December 18, 2003 January 22, 2004 February 26, 2004 March 30, 2004 April 29, 2004 May 13, 2004 May 27, 2004 June 30, 2004 June 30, 2004 June 30, 2004 April 29, 2004 May 27, 2004 June 30, 2004 June 30, 2004 September 24, 2004 September 30, 2004 Cotober 15, 2004 December 8, 2004 March 8, 2005 March 23, 2005 Performed 1/4ly well samplings. Performed	November 20, 2003	<u>*</u>
January 22, 2004 February 26, 2004 March 30, 2004 April 29, 2004 April 29, 2004 May 13, 2004 May 27, 2004 Jurged receptor trench of 1406 gallons gasoline tainted groundwater. Purged receptor trench of 1406 gallons gasoline tainted groundwater. Purged receptor trench of 1406 gallons gasoline tainted groundwater. Purged receptor trench of 1406 gallons gasoline tainted groundwater. May 13, 2004 May 27, 2004 Purged receptor trench of 1406 gallons gasoline tainted groundwater. Purged receptor trench of 1647 gallons gasoline tainted groundwater. Purged receptor trench of 1647 gallons gasoline tainted groundwater. Purged receptor trench of 1647 gallons gasoline tainted groundwater. Purged receptor trench of 1647 gallons gasoline tainted groundwater. Purged receptor trench of 1647 gallons gasoline tainted groundwater. Purged receptor trench of 1647 gallons gasoline tainted groundwater. Purged receptor trench of 1647 gallons gasoline tainted groundwater. Purged receptor trench of 1647 gallons gasoline tainted groundwater. Purged receptor trench of 1647 gallons gasoline tainted groundwater. Purged receptor trench of 1647 gallons gasoline tainted groundwater. Purged receptor trench of 1647 gallons gasoline tainted groundwater. Purged receptor trench of 1647 gallons gasoline tainted groundwater. Purged receptor trench of 1647 gallons gasoline tainted groundwater. Purged receptor trench of 1647 gallons gasoline tainted groundwater. Purged receptor trench of 1647 gallons gasoline tainted groundwater. Purged receptor trench of 1647 gallons gasoline tainted groundwater. Purged receptor trench of 1647 gallons gasoline tainted groundwater. Purged receptor trench of 1647 gallons gasoline tainted groundwater. Purged receptor trench of 1647 gallons gasoline tainted groundwater. Purged receptor trench of 1647 gallons gasoline tainted groundwater. Purged receptor trench of 1647 gallons gasoline tainted groundwater. Purged receptor trench of 1647 gallons gasoline tainted groundwater. Purged receptor trench of 1647 gallons gasoline ta		
February 26, 2004 March 30, 2004 March 30, 2004 April 29, 2004 May 13, 2004 May 13, 2004 May 27, 2004 May 27, 2004 May 27, 2004 May 28, 2004 September 24, 2004 September 30, 2004 December 8, 2004 December 8, 2004 December 8, 2005 March 8, 2005 March 8, 2005 March 8, 2005 March 23, 2005 Performed 1/4ly well samplings. December 7, 2005 Performed 1/4ly well samplings. Performed 1/4l		
March 30, 2004 April 29, 2004Purged receptor trench of 1406 gallons gasoline tainted groundwater.May 13, 2004 May 27, 2004 June 30, 2004 July 29, 2004 September 24, 2004Purged receptor trench of 1647 gallons gasoline tainted groundwater.September 28, 2004 September 30, 2004 October 15, 2005No electrical power to treatment compound; has been disconnected.September 30, 2004 September 30, 2004Restarted pumping at RS05. Performed 1/4ly well samplings. Purged receptor trench of 1911 gallons.Cotober 15, 2004Containment berm full of water, inspected carbon #1, leaking from bottom. Turned system off and removed carbon from system.December 8, 2004 Barch 23, 2005 March 2, 2005Performed 1/4ly well samplings.March 8, 2005 March 23, 2005 June 1, 2005 September 21, 2005 December 7, 2005Performed 1/4ly well samplings.February 13, 2006 June 21, 2005 September 13, 2006 September 14, 2006 September 15, 2006 September 15, 2006 September 16, 2006 September 17, 2006 September 17, 2006 September 18, 2006 September 19, 2006 September 19, 2006 September 19, 2006 September 27, 2006 September 13, 2006 September 14, 2006 September 15, 2006 September 15, 2006 September 16, 2004 September 17, 2006 September 18, 2006 September 19, 2006 September 19, 2006 September 2		
April 29, 2004 May 13, 2004 Turned pumping system off, removed lid from #1 carbon and removed scaling from top of carbon, replaced lid and restarted pump. May 27, 2004 Purged receptor trench of 1647 gallons gasoline tainted groundwater. June 30, 2004 Purged receptor trench of 1759 gallons gasoline tainted groundwater. July 29, 2004 No electrical power to treatment compound; has been disconnected. No electrical power to treatment compound; has been disconnected. No electrical power to restore to the extension cord to connect pump controller to power for RS05. September 28, 2004 Restarted pumping at RS05. Performed 1/4ly well samplings. Purged receptor trench of 1911 gallons. September 30, 2004 Containment berm full of water, inspected carbon #1, leaking from bottom. Turned system off and removed carbon from system. December 8, 2004 Performed 1/4ly well samplings. December 9-16, 2004 Direct push/cored 12 borings to obtain groundwater and soil samples. Performed 1/4ly well samplings. Performed 1/4ly		
May 13, 2004 May 27, 2004 May 27, 2004 June 30, 2004 September 24, 2004 September 28, 2004 Cotober 15, 2004 December 8, 2004 December 9-16, 2005 March 23, 2005 March 24, 2005 March 25, 2004 March 28, 2006 March 28, 2006 March 28, 2006 March 29, 2006 March 28, 2006 March 29, 2006 March 29, 2006 March 20, 2006 Marc		
scaling from top of carbon, replaced lid and restarted pump. May 27, 2004 June 30, 2004 July 29, 2004 September 24, 2004 September 24, 2004 September 28, 2004 September 30, 2004 Containment berm full of water, inspected carbon #1, leaking from bottom. Turned system off and removed carbon from system. October 15, 2004 December 8, 2004 December 8, 2004 December 9-16, 2004 March 23, 2005 March 23, 2005 September 21, 2005 September 21, 2005 September 21, 2005 September 30, 2006 March 23, 2005 December 7, 2005 Performed 1/4ly well samplings. December 9-10, 2006 March 28, 2006 March 23, 2006 March 23, 2005 December 7, 2005 Performed 1/4ly well samplings. Performe	=	
May 27, 2004 June 30, 2004Purged receptor trench of 1647 gallons gasoline tainted groundwater.July 29, 2004No electrical power to treatment compound; has been disconnected.September 24, 2004New power panel at site, need 100 feet extension cord to connect pump controller to power for RS05.September 28, 2004Restarted pumping at RS05. Performed 1/4ly well samplings. Purged receptor trench of 1911 gallons.September 30, 2004Containment berm full of water, inspected carbon #1, leaking from bottom. Turned system off and removed carbon from system.October 15, 2004Took delivery of new water carbon placed #2 carbon into #1 position, new carbon into #2 position, restarted pumping system.December 8, 2004 March 8, 2005 March 23, 2005 June 1, 2005Performed 1/4ly well samplings.September 21, 2005 September 21, 2005 Performed 1/4ly well samplings.Performed 1/4ly well samplings.Performed 1/4ly well samplings.Performed 1/4ly well samplings.February 13, 2006 September 13, 2006 October 19, 2006 November 27, 2005Performed 1/4ly well samplings.Neerformed 1/4ly well samplings.Performed 1/4ly well s	1.107 10, 200 .	
June 30, 2004 July 29, 2004 September 24, 2004 September 24, 2004 September 28, 2004 September 28, 2004 September 30, 2004 September 30, 2004 Cotober 15, 2004 December 8, 2004 December 9-16, 2004 March 23, 2005 March 23, 2005 September 21, 2005 September 21, 2005 September 21, 2005 September 30, 2006 March 23, 2005 December 30, 2006 September 30, 2006 September 30, 2004 December 8, 2006 December 9-16, 2004 December 9-16, 2004 September 30, 2006 September 30, 2004 December 8, 2004 December 9-16, 2004 December 9-16, 2004 December 9-16, 2004 December 9-16, 2005 September 21, 2005 September 21, 2005 September 21, 2005 September 21, 2005 September 31, 2006 September 31, 2006 September 31, 2006 Narch 28, 2006 December 31, 2006 September 32, 2006 September 32, 2006 September 32, 2006 September 33, 2006 September 34, 2006 September 35, 2006 September 36, 2006 September 36, 2006 September 36, 2006 September 37, 2006 September 30, 2006 Sept	May 27, 2004	
July 29, 2004 September 24, 2004 September 24, 2004 September 28, 2004 September 28, 2004 September 30, 2005 September 30, 2005 September 30, 2005 September 30, 2004 September 30, 2005 September 30, 2006	-	
September 24, 2004 September 28, 2004 September 28, 2004 September 30, 2004 September 30, 2004 Containment berm full of water, inspected carbon #1, leaking from bottom. Turned system off and removed carbon from system. October 15, 2004 December 8, 2004 December 9-16, 2004 December 9-16, 2004 December 9-16, 2005 March 23, 2005 June 1, 2005 September 21, 2005 December 7, 2005 Performed 1/4ly well samplings. Performed 1/4ly well samplings. December 13, 2006 Dubished Work Plan to: Over-excavate benzene contaminated soils; to connect the receptor trench to treatment compound; further define TPHg groundwater plume. March 28, 2006 Destroyed monitor wells MW01, RS02 and RS06. Conducted hand auger soil and groundwater sampling downgradient of RS09.		
controller to power for RS05. September 28, 2004 Restarted pumping at RS05. Performed 1/4ly well samplings. Purged receptor trench of 1911 gallons. Containment berm full of water, inspected carbon #1, leaking from bottom. Turned system off and removed carbon from system. October 15, 2004 December 8, 2004 December 8, 2004 December 9-16, 2004 Direct push/cored 12 borings to obtain groundwater and soil samples. March 8, 2005 March 23, 2005 Performed 1/4ly well samplings. Destroyed monitor wells MW01, RS02 and RS06. Conducted hand auger soil and groundwater sampling downgradient of RS09.	-	
September 28, 2004 Restarted pumping at RS05. Performed 1/4ly well samplings. Purged receptor trench of 1911 gallons. September 30, 2004 Containment berm full of water, inspected carbon #1, leaking from bottom. Turned system off and removed carbon from system. October 15, 2004 Took delivery of new water carbon placed #2 carbon into #1 position, new carbon into #2 position, restarted pumping system. December 9-16, 2004 Performed 1/4ly well samplings. December 9-16, 2005 Published Conceptual Model March 23, 2005 Performed 1/4ly well samplings. September 21, 2005 Performed 1/4ly well samplings. December 7, 2005 Performed 1/4ly well samplings. Perbuary 13, 2006 Performed 1/4ly well samplings. Performed 1/4ly well samplings. March 28, 2006 Performed 1/4ly well samplings. March 28, 2006 Performed 1/4ly well samplings. March 28, 2006 Performed 1/4ly well samplings. Performed 1/4ly well samplings. March 28, 2006 Performed 1/4ly well samplings. December 13, 2006 Performed 1/4ly well samplings. November 27, 2006 Performed 1/4ly well samplings. Destroyed monitor wells MW01, RS02 and RS06. Conducted hand auger soil and groundwater sampling downgradient of RS09.	~ · F · · · · · · · · · · · · · · · · · · ·	
receptor trench of 1911 gallons. September 30, 2004 Containment berm full of water, inspected carbon #1, leaking from bottom. Turned system off and removed carbon from system. October 15, 2004 December 8, 2004 December 9-16, 2004 December 9-16, 2004 December 9-16, 2005 March 8, 2005 March 23, 2005 June 1, 2005 September 21, 2005 December 7, 2005 Performed 1/4ly well samplings. December 13, 2006 November 27, 2006 November 27, 2006 November 27, 2006 November 27, 2006 Destroyed monitor wells MW01, RS02 and RS06. Conducted hand auger soil and groundwater sampling downgradient of RS09.	September 28, 2004	•
October 15, 2004 Took delivery of new water carbon placed #2 carbon into #1 position, new carbon into #2 position, restarted pumping system. December 8, 2004 December 9-16, 2004 Direct push/cored 12 borings to obtain groundwater and soil samples. March 8, 2005 March 23, 2005 June 1, 2005 September 21, 2005 December 7, 2005 Performed 1/4ly well samplings. December 7, 2005 Performed 1/4ly well samplings. Published Work Plan to: Over-excavate benzene contaminated soils; to connect the receptor trench to treatment compound; further define TPHg groundwater plume. March 28, 2006 June 21, 2006 September 13, 2006 September 13, 2006 October 19, 2006 November 27, 2006 Destroyed monitor wells MW01, RS02 and RS06. Conducted hand auger soil and groundwater sampling downgradient of RS09.	•	
October 15, 2004 Took delivery of new water carbon placed #2 carbon into #1 position, new carbon into #2 position, restarted pumping system. December 8, 2004 December 9-16, 2004 Direct push/cored 12 borings to obtain groundwater and soil samples. March 8, 2005 March 23, 2005 June 1, 2005 September 21, 2005 December 7, 2005 Performed 1/4ly well samplings. December 7, 2005 Performed 1/4ly well samplings. Published Work Plan to: Over-excavate benzene contaminated soils; to connect the receptor trench to treatment compound; further define TPHg groundwater plume. March 28, 2006 June 21, 2006 September 13, 2006 September 13, 2006 October 19, 2006 November 27, 2006 Destroyed monitor wells MW01, RS02 and RS06. Conducted hand auger soil and groundwater sampling downgradient of RS09.	September 30, 2004	Containment berm full of water, inspected carbon #1, leaking from bottom.
carbon into #2 position, restarted pumping system. December 8, 2004 Performed 1/4ly well samplings. December 9-16, 2004 Direct push/cored 12 borings to obtain groundwater and soil samples. March 8, 2005 Published Conceptual Model March 23, 2005 Performed 1/4ly well samplings. June 1, 2005 Performed 1/4ly well samplings. September 21, 2005 Performed 1/4ly well samplings. December 7, 2005 Performed 1/4ly well samplings. February 13, 2006 Published Work Plan to: Over-excavate benzene contaminated soils; to connect the receptor trench to treatment compound; further define TPHg groundwater plume. March 28, 2006 Performed 1/4ly well samplings. June 21, 2006 Performed 1/4ly well samplings. September 13, 2006 Performed 1/4ly well samplings. September 13, 2006 Installed new water meter at carbon effluent, Meter # 82773286. November 27, 2006 Destroyed monitor wells MW01, RS02 and RS06. Conducted hand auger soil and groundwater sampling downgradient of RS09.		
December 8, 2004 Performed 1/4ly well samplings. December 9-16, 2004 Direct push/cored 12 borings to obtain groundwater and soil samples. March 8, 2005 Published Conceptual Model March 23, 2005 Performed 1/4ly well samplings. June 1, 2005 Performed 1/4ly well samplings. September 21, 2005 Performed 1/4ly well samplings. December 7, 2005 Performed 1/4ly well samplings. Pebruary 13, 2006 Performed 1/4ly well samplings. Published Work Plan to: Over-excavate benzene contaminated soils; to connect the receptor trench to treatment compound; further define TPHg groundwater plume. March 28, 2006 Performed 1/4ly well samplings. Destroyed monitor wells MW01, RS02 and RS06. Conducted hand auger soil and groundwater sampling downgradient of RS09.	October 15, 2004	Took delivery of new water carbon placed #2 carbon into #1 position, new
December 9-16, 2004 Direct push/cored 12 borings to obtain groundwater and soil samples. March 8, 2005 Published Conceptual Model March 23, 2005 Performed 1/4ly well samplings. June 1, 2005 Performed 1/4ly well samplings. September 21, 2005 Performed 1/4ly well samplings. December 7, 2005 Performed 1/4ly well samplings. February 13, 2006 Published Work Plan to: Over-excavate benzene contaminated soils; to connect the receptor trench to treatment compound; further define TPHg groundwater plume. March 28, 2006 Performed 1/4ly well samplings. June 21, 2006 Performed 1/4ly well samplings. September 13, 2006 Performed 1/4ly well samplings. October 19, 2006 Installed new water meter at carbon effluent, Meter # 82773286. November 27, 2006 Destroyed monitor wells MW01, RS02 and RS06. Conducted hand auger soil and groundwater sampling downgradient of RS09.		carbon into #2 position, restarted pumping system.
March 8, 2005 Published Conceptual Model March 23, 2005 Performed 1/4ly well samplings. June 1, 2005 Performed 1/4ly well samplings. September 21, 2005 Performed 1/4ly well samplings. December 7, 2005 Performed 1/4ly well samplings. February 13, 2006 Published Work Plan to: Over-excavate benzene contaminated soils; to connect the receptor trench to treatment compound; further define TPHg groundwater plume. March 28, 2006 Performed 1/4ly well samplings. June 21, 2006 Performed 1/4ly well samplings. September 13, 2006 Performed 1/4ly well samplings. October 19, 2006 Installed new water meter at carbon effluent, Meter # 82773286. November 27, 2006 Destroyed monitor wells MW01, RS02 and RS06. Conducted hand auger soil and groundwater sampling downgradient of RS09.	December 8, 2004	Performed 1/4ly well samplings.
March 23, 2005 Performed 1/4ly well samplings. September 21, 2005 Performed 1/4ly well samplings. December 7, 2005 Performed 1/4ly well samplings. Published Work Plan to: Over-excavate benzene contaminated soils; to connect the receptor trench to treatment compound; further define TPHg groundwater plume. March 28, 2006 Performed 1/4ly well samplings. June 21, 2006 Performed 1/4ly well samplings. September 13, 2006 Performed 1/4ly well samplings. October 19, 2006 Installed new water meter at carbon effluent, Meter # 82773286. November 27, 2006 Destroyed monitor wells MW01, RS02 and RS06. Conducted hand auger soil and groundwater sampling downgradient of RS09.	December 9-16, 2004	Direct push/cored 12 borings to obtain groundwater and soil samples.
June 1, 2005 Performed 1/4ly well samplings. December 21, 2005 Performed 1/4ly well samplings. Performed 1/4ly well samplings. Performed 1/4ly well samplings. Performed 1/4ly well samplings. Published Work Plan to: Over-excavate benzene contaminated soils; to connect the receptor trench to treatment compound; further define TPHg groundwater plume. March 28, 2006 Performed 1/4ly well samplings. June 21, 2006 Performed 1/4ly well samplings. September 13, 2006 Performed 1/4ly well samplings. October 19, 2006 Installed new water meter at carbon effluent, Meter # 82773286. November 27, 2006 Destroyed monitor wells MW01, RS02 and RS06. Conducted hand auger soil and groundwater sampling downgradient of RS09.	March 8, 2005	Published Conceptual Model
September 21, 2005 December 7, 2005 Performed 1/4ly well samplings. February 13, 2006 Published Work Plan to: Over-excavate benzene contaminated soils; to connect the receptor trench to treatment compound; further define TPHg groundwater plume. March 28, 2006 June 21, 2006 Performed 1/4ly well samplings. September 13, 2006 Performed 1/4ly well samplings. September 13, 2006 October 19, 2006 November 27, 2006 November 27, 2006 Destroyed monitor wells MW01, RS02 and RS06. Conducted hand auger soil and groundwater sampling downgradient of RS09.	March 23, 2005	Performed 1/4ly well samplings.
December 7, 2005 February 13, 2006 Published Work Plan to: Over-excavate benzene contaminated soils; to connect the receptor trench to treatment compound; further define TPHg groundwater plume. March 28, 2006 June 21, 2006 Performed 1/4ly well samplings. Performed 1/4ly well samplings. September 13, 2006 Performed 1/4ly well samplings. October 19, 2006 November 27, 2006 November 27, 2006 Destroyed monitor wells MW01, RS02 and RS06. Conducted hand auger soil and groundwater sampling downgradient of RS09.	June 1, 2005	Performed 1/4ly well samplings.
February 13, 2006 Published Work Plan to: Over-excavate benzene contaminated soils; to connect the receptor trench to treatment compound; further define TPHg groundwater plume. March 28, 2006 Performed 1/4ly well samplings. June 21, 2006 Performed 1/4ly well samplings. September 13, 2006 Performed 1/4ly well samplings. October 19, 2006 Installed new water meter at carbon effluent, Meter # 82773286. November 27, 2006 Destroyed monitor wells MW01, RS02 and RS06. Conducted hand auger soil and groundwater sampling downgradient of RS09.	September 21, 2005	Performed 1/4ly well samplings.
connect the receptor trench to treatment compound; further define TPHg groundwater plume. March 28, 2006 Performed 1/4ly well samplings. June 21, 2006 Performed 1/4ly well samplings. September 13, 2006 Performed 1/4ly well samplings. October 19, 2006 Installed new water meter at carbon effluent, Meter # 82773286. November 27, 2006 Destroyed monitor wells MW01, RS02 and RS06. Conducted hand auger soil and groundwater sampling downgradient of RS09.	December 7, 2005	Performed 1/4ly well samplings.
groundwater plume. March 28, 2006 Performed 1/4ly well samplings. June 21, 2006 Performed 1/4ly well samplings. September 13, 2006 Performed 1/4ly well samplings. October 19, 2006 Installed new water meter at carbon effluent, Meter # 82773286. November 27, 2006 Destroyed monitor wells MW01, RS02 and RS06. Conducted hand auger soil and groundwater sampling downgradient of RS09.	February 13, 2006	Published Work Plan to: Over-excavate benzene contaminated soils; to
March 28, 2006 Performed 1/4ly well samplings. June 21, 2006 Performed 1/4ly well samplings. September 13, 2006 Performed 1/4ly well samplings. October 19, 2006 Installed new water meter at carbon effluent, Meter # 82773286. November 27, 2006 Destroyed monitor wells MW01, RS02 and RS06. Conducted hand auger soil and groundwater sampling downgradient of RS09.		connect the receptor trench to treatment compound; further define TPHg
June 21, 2006 Performed 1/4ly well samplings. September 13, 2006 Performed 1/4ly well samplings. October 19, 2006 Installed new water meter at carbon effluent, Meter # 82773286. November 27, 2006 Destroyed monitor wells MW01, RS02 and RS06. Conducted hand auger soil and groundwater sampling downgradient of RS09.		groundwater plume.
September 13, 2006 Performed 1/4ly well samplings. October 19, 2006 Installed new water meter at carbon effluent, Meter # 82773286. November 27, 2006 Destroyed monitor wells MW01, RS02 and RS06. Conducted hand auger soil and groundwater sampling downgradient of RS09.	March 28, 2006	Performed 1/4ly well samplings.
October 19, 2006 Installed new water meter at carbon effluent, Meter # 82773286. November 27, 2006 Destroyed monitor wells MW01, RS02 and RS06. Conducted hand auger soil and groundwater sampling downgradient of RS09.	June 21, 2006	Performed 1/4ly well samplings.
November 27, 2006 Destroyed monitor wells MW01, RS02 and RS06. Conducted hand auger soil and groundwater sampling downgradient of RS09.	September 13, 2006	Performed 1/4ly well samplings.
November 27, 2006 Destroyed monitor wells MW01, RS02 and RS06. Conducted hand auger soil and groundwater sampling downgradient of RS09.	-	
soil and groundwater sampling downgradient of RS09.		
	,	·
	December 21, 2006	Performed 1/4ly well samplings.

March 12, 2007	Performed 1/4ly well samplings.
June 20, 2007	Performed 1/4ly well samplings
September 26, 2007	Performed 1/4ly well samplings
October 5, 2007	Signed Proposal and Contract Agreement to connect intercept trench
December 18, 2007	Performed 1/4ly well samplings
February 28, 2008	Turned off groundwater pump and treatment system, pinhole leak in #1 water carbon.
March 3, 2008	Removed #1 water carbon, set-up #2 water carbon into #1 position and newly delivered water carbon into #2 position. Restarted groundwater pump and treatment system.
March 12, 2008	Cleaned and inspected RS5 pump, Performed 1/4ly well sampling
June 25, 2008	Obtained sewer discharge sample with EBMUD, monitored and sampled
	groundwater wells for 2 nd ½ 2008 monitoring report.
September 17, 2008	Performed 1/4ly sampling of wells.
September 25, 2008	Pulled pump from RS05, needed extensive cleaning and service.
October 10, 2008	Reinstalled pump into RS05.
February 26, 2009	Clean #1 water carbon unit of bio film.
June 19, 2009	Obtained sewer discharge sample with EBMUD. Pulled pump from RS5,
	needed extensive cleaning and service.
September 1, 2009	Reinstalled pump into RS05
September 9, 2009	Receive/install new water carbon unit. Semi-Annual well samples.
December 19, 2009	Obtained sewer discharge sample as per EBMUD requirements.
March 24, 2010	Obtained semiannual monitor well samples.
June 30, 2010	Obtained sewer discharge sample and suspend sewer discharge. Removed groundwater pump from RS05 and pump controller. Pump needs cleaning.
September 16, 2010	Obtained semiannual monitor well samples.
December 30, 2010	New wastewater discharge permit from EBMUD (permit #5043550 1).
February 23, 2011	Finish construction of treatment compound and conveyance pipe from T1.
March 8, 2011	Issued City of Oakland Temporary Discharge Permit into City Sewer Line.
March 30, 2011	Delivery of water carbon units, connect filters, meters and carbons for
	groundwater treatment. PG&E connected electrical to new treatment compound.
April 6, 2011	Semiannual groundwater samples and start up of treatment compound,
•	pumping from wells RS5 and T1.
June 29, 2011	Pumping wells sampled and depth to water all wells to determine pumping effects from T1 and RS05.

3.0 LOCAL GEOLOGY

3.1 Geomorphology

The site is located on the western slope of the Berkeley Hills. The Berkeley Hills are a northwest-southeast trending range within the Coastal Range Province of California. Erosion of the Coastal Ranges has filled the valleys within and bordering the Coastal Range with sequences of gravels, silts, sands, and clays.

3.2 Stratigraphy

Station Property

The native soil from surface to 13 feet below ground surface (BGS) consists of dark brown silty clay. The dark brown clay is underlain by light brown stiff clay that includes subrounded to rounded metavolcanic gravel. This clay extends to approximately 23 feet BGS at the northwest corner of the site. A fine to medium sand, clayey sand, and silty sand underlies the gravel and clay.

Backyard Sewer Lateral Route

Assessments performed along the sewer lateral as it leaves the site and routes through the residential area towards Brighton Avenue show the subsurface to consist of fill from a couple of inches thick to two feet thick. Beneath the fill is a sequence of clay formations that vary from light brown to dark gray to approximately the 6 foot depth. Silty clay then extends to approximately the 14-foot depth. Beneath the silty clay is sand with occasional gravel. This sand is 11 feet thick at RS05 and is underlain by silty clay.

Brighton Avenue

Construction of the receptor trench along the eastern curb area of Brighton Avenue revealed two separate sequences of lithology. North of the storm drain catch basin the sequence consists of; clay to the four foot depth, silty clay to the seven foot depth, fine silty sand to the 9 foot depth, medium sand to the 10 foot depth, silty clay to the 11 ½ foot depth, gravel to the 12 foot depth underlain by clay to the 16 foot depth. South of the storm catch basin is a sequence of silty clays and clays to depth.

Sandier sequence of sediments north of the storm water catch basin at Brighton Avenue compared to the sediments south of the storm water catch basin, indicate a facies change or a fault remnant striking east/west near the storm drain catch basin. A topographic lineation along the 200 foot contour is located in this area, see Figure 2.

4.0 WORK PERFORMED, April 6, - June 29, 2011.

During this time frame, Western Geo-Engineers started the groundwater pumping from wells RS05 and trench well T1, monitored and adjusted the pump rates and obtained depth to water from monitor wells and samples from the pumping wells. Weekly monitoring and maintenance of the remediation system was occurring.

5.0 COLLECTION AND ANALYSIS OF GROUNDWATER SAMPLES

Groundwater samples were collected on April 6, 2011. Samples were analyzed for Total Petroleum Hydrocarbons as gasoline, Benzene, Toluene, Ethylbenzene, Xylenes, the fuel oxygenant Methyl

tert-Butal Alcohol (MtBE) using EPA method 8260B, see Table 1. Figure 3 shows the positions of the groundwater monitoring wells, the receptor trench and previous sample locations. On June 29, 2011 samples were obtained from the pumping wells RS05 and T1 for laboratory analysis using EPA method 8260B. These samples were analyzed for TPHg, BTEX and MtBE and showed a dramatic decrease in concentrations in the trench well (T1) from 41,000 ug/L TPHg to 3,500 ug/L. Wells RS05 also showed a decrease in concentrations, see Table 4.

5.1 Depth to Water Measurements

On June 29, 2011 depth to water was measured at each well using a product/water interface probe. Measurements are referenced to the surveyed elevation at the top of casing at each well. Table 1 shows the elevation of groundwater with respect to mean sea level for all wells through June 29, 2011.

6.0 RESULTS OF GROUNDWATER MONITORING

6.1 Groundwater Gradient and Flow Direction

Figure 4 shows the groundwater elevation gradients and flow direction that were derived from the depth to water measurements of the monitor wells on June 29, 2011, after 84 days of pumping from wells RS05 and T1.

The current, pumping influence, flow direction is to the west northwest, with a cone of influence developing at intercept trench well T1 and influence from pumping well RS05 flattening the gradient towards well RS08, see Figure 4. The hydraulic gradient averages 0.14 feet/linear foot compared the the prepumping gradient of 0.096 feet/linear foot on April 6, 2011 down gradient from well RS10 to the intercept trench well T1, see Figure 5. The present flow direction is consistent with previous determinations by WEGE. The gradient that has developed from pumping of T1 is steeper and the gradient from pumping well RS05 to RS08 has flattened. Well LF1 has been removed by the property owner of 4003 Park Blvd. and is no longer available for sampling and/or depth to water measurements. Previous depth to water measurements showed that the groundwater gradient has a steep slope that extends south of RS05 and RS08 out to well LF1. This Northwest lineation is seen in previous groundwater gradient determinations and could be continuous to the change in lithology noted during the excavation of the intercept trench. The excavation south of T1 contained clay and the area north of T1 contained sands.

6.2 Results of Certified Analysis of Groundwater Samples

The results of the certified analyses of groundwater samples collected from the pumping wells T1 and RS05 on June 29, 2011 are shown in Tables 1 and Table 4. RS05 and T1 wells contain submersible pumps; samples were obtained from the sample port of the influent of the first water carbon for these wells.

Total Petroleum Hydrocarbons - gasoline

Total Petroleum Hydrocarbons-gasoline range (TPHg) has a laboratory lower detection limit (LLDL) of 50 ug/L. Both pumping wells T1 and RS05 contain TPH-G concentrations above the

LLDL. The trench well (T1) previous contained 41000 ug/L on April 6, 2011. The June 29, 2011 sample results show a drastic reduction to 3500 ug/L or greater than 91%. Likewise pumping well RS05 previously contained 4800 ug/L on Aparil 6, 2011 and the June 29, 2011 sample showed a reduction to 1600 ug/L or a 67% reduction, see Appendix A - Laboratory Report.

Benzene

Benzene has a LLDL of 0.5 ug/L. The recommended CPHG (California Public Health Goal) for Benzene is 1.5 ug/L. Both pumping wells T1 and RS05 contain Benzene concentrations above the LLDL. The trench well (T1) previous contained 12000 ug/L on April 6, 2011. The June 29, 2011 sample results show a drastic reduction to 500 ug/L or greater than 95%. Pumping well RS05 previously contained 100 ug/L on Aparil 6, 2011 and the June 29, 2011 sample showed similar results of 99 ug/L, see Appendix A - Laboratory.

MtBE

MtBE has a LLDL of 0.5 ug/L. The recommended CPHG for MtBE is 13 ug/L. Analytical results for Fuel Oxygenant MtBE pumping well T1 contained 30 ug/L on April 6, 2011. The June 29, 2011 sample results show a drastic reduction to 2.8 ug/L or greater than 90%. Pumping well RS05 previously was below labaoratory lower detection limits of 0.9 ug/L on Aparil 6, 2011. The June 29, 2011 sample showed a slight increase to 1.3 ug/L, see Appendix A – Laboratory Report.

Toluene

Toluene has a LLDL of 0.5 ug/L. The recommended CPHG for toluene is 150 ug/L. Toluene was detected in pumping well T1 at 3000 ug/L on April 6, 2011. The June 29, 2011 sample results show a drastic reduction to 300 ug/L or a 90% reduction. Pumping well RS05 previously contained 31 ug/L on April 6, 2011. The June 29, 2011 sample showed a slight increase to 55 ug/L, see Appendix A –Laboratory Report

Ethylbenzene

Ethylbenzene has a LLDL of 0.5 ug/L. The recommended CPHG for Ethylbenzene is 300 ug/L. Ethylbenzene was detected in pumping well T1 at 1200 ug/L on April 6, 2011. The June 29, 2011 sample results show a drastic reduction to 65 ug/L or greater than 94% reduction. Pumping well RS05 previously contained 200 ug/L on Aparil 6, 2011. The June 29, 2011 sample showed a decrease to 11 ug/L or greater than 94% reduction, see Appendix A – Laboratory Report.

Xylenes

Xylenes have a LLDL of 0.5 ug/L. The recommended CPHG for Xylenes is 1800 ug/L. Xylenes were detected in pumping well T1 at 3300 ug/L on April 6, 2011. The June 29, 2011 sample results show a drastic reduction to 520 ug/L or greater than 84% reduction. Pumping well RS05

previously contained 370 ug/L on April 6, 2011. The June 29, 2011 sample showed a decrease to 130 ug/L or greater than 64% reduction, see Appendix A – Laboratory Report.

7.0 PUMPING ON-SITE WELL RS05

On February 15, 2001 a submersible pump with a pump bypass was placed into RS05. The pump rate was adjusted to 1.5 gpm and allowed to continuously pump from RS-5 for one week. 3223 gallons were pumped from RS05 through the two, in series, water carbon units and discharged to the sewer. On February 22, 2001 the pump was inspected and showed a slimy growth covering the pump and discharge line that was below the water level. The pump was cleaned and placed back into RS05 and continued to discharge from RS05 through the water carbon units to sewer until July 19, 2001. On July 19, 2001 Desert Petroleum requested suspension of further pumping at the site. The pump was removed and the site secured. From February 15 through July 19, 2001, 78,919 gallons of gasoline contaminated groundwater was recovered from RS05 and treated through carbon before being discharged to the sewer. Pumping from RS05 was resumed on March 21, 2002. A site visit was conducted on June 30, 2010 to remove the pump from RS05 for inspection and cleaning and to obtain a discharge sample prior to suspension of the sewer discharge permit. As of June 30, 2010, 1,714,572 gallons of groundwater have been discharged to the sewer of which 1,621,019 gallons was pumped from RS5 and treated through two, in series, water carbon units prior to being discharge to the sanitary sewer, see Table 2.

The pumping from RS05 had lowered the groundwater at this well by at least 12 feet, when compared to non pumping water measurements, see Charts - Appendix B. This creates a cone of influence out to offsite wells RS08 and RS10.

On April 6, 2011, a 4 inch submersible Grunfoss pump was installed into RS05. After depth to water measurements and samples were obtained from all of the monitor wells, the pump was turned on. The system was turned off on April 10, 2011 when leaks were noticed in the compound, no pumped water left the spill containment from the compound. The leaks were repaired/eliminated. The leaked water drained to a sump inside the spill containment and was pumped through 4 carbon units prior to be discharged to the sanitary sewer. On April 13, 2011 pumping was resumed. As of June 29, 2011 70,922 gallons of water has been pumped from RS05 since resuming pumping. This water is treated through a sediment filter and 4 in series carbon units prior to discharge to sewer. As of June 29, 2011 1,687,306 gallons of contaminated groundwater has been pumped from RS05, removing an estimated 13.88 gallons of gasoline.

8.0 PUMPING OFF-SITE TRENCH WELL T1

On April 6, 2011, a 4 inch submisable grundos pump was installed into trench well T1. After depth to water measurements and samples were obtained from all of the monitor wells, the pump was turned on. The system was turned off on April 10, 2011 when leaks were noticed in the compound, no pumped water left the spill containment from the compound. The leaks were repaired/eliminated. The leaked water drained to a sump inside the spill containment and was pumped through 4 carbon units prior to being discharged to the sanitary sewer. On April 13, 2011

pumping was resumed after installing a pump bypass at the well head to reduce water pressure produced by the pump. As of June 29, 2011 71,395 gallons of water has been pumped from T1. This water is treated through a sediment filter and 4 in series carbon units prior to discharge to sewer, removing an estimated 0.17 gallons of gasoline.

9.0 FREE PHASE FLOATING PRODUCT REMOVAL

Yellow Free Phase Floating Product was discovered in well RS8, 0.04 feet in thickness on August 6, 2002. Since all product storage and dispensing systems have been removed from the site (June 1994), it is thought that the product found in RS08, is residual from the November 1989 release and groundwater pumping at RS05 was retrieving this residual product. Weekly bailing of the floating product from November 20, 2002 through December 12, 2002, (the last noted detection of free phase product in RS8) removed 0.014 gallons of degraded gasoline. This recovered degraded gasoline was stored on site in a 55 gallon 17H drum. Inspection of the 55 gallon drum on June 21, 2006 showed that the recovered gasoline had evaporated; the drum was empty. This 55 gallon drum was removed from the site on February 23, 2011

10.0 SUMMARY

The lowest hydrocarbon concentrations were observed May 31, 2001 while the weekly pumping of the trench well and the continuous pumping of RS05 were occurring; pumping from RS05 was discontinued on June 30, 2010 due to system shut down for carbon filter replacement and the necessity to re-apply for the EBMUD sewer discharge permit. At the time RS05 had a maximum groundwater recovery rate of 0.61 gpm at a concentration of 280 ug/L TPHg. The new EBMUD permit was applied for and received on December 30, 2010. The City of Oakland then required a temporary sewer discharge permit be submitted after completion of the new treatment compound. The construction of the new treatment compound with upgraded electrical and the construction of the conveyance line from the treatment compound to wells T1 and T2 was scheduled to start in December, but due to heavy rains was delayed until mid January 2011. The City of Oakland did not issue their sewer discharge permit until March 8, 2011. PG&E did not connect the power to the treatment compound until March 30, 2011 at which time the new water carbon units were delivered, connected and filled with water to remove any entrapped air. Groundwater pumping was resumed on April 6, 2011. The most recent sampling, June 29, 2011 from the pumping wells as compared to the start up samples on April 6, 2011 shows dramatic reductions in hydrocarbon concentrations in the trench well T1, greater than 90% for TPHg, Benzene, Toluene, Ethylbenzene and MtBE and greater than 80% for Xylenes. Pumping well RS05 showed moderate reductions in TPHg and Xylenes of greater than 60%, a 94% reduction in Ethylbenzene, but no reduction or slight increases in Benzene, Toluene and MtBE.

Previous sampling on September 2, 1999, showed that aerobic bacteria (hydrocarbon degraders) exist in the groundwater associated with the hydrocarbon plume, see Table 2.

Soil core samples obtained from drilling activities December 2004 at 4035 Park Blvd showed high concentrations of TPHg and BTEX existed in the soils and shallow groundwater (8 ft to 22 ft below ground surface) beneath the area that was previously occupied by the station building. Soil samples obtained during drilling for geotechnical grading permit/excavation stability study on January 24, 2011 showed reductions in the soil contamination near previously core sample boring C6 (natural attenuation). These reductions were calculated for TPHg of 55%, Benezene of 99.5%, Toluene of 98% and Ethylbenzene of 60%. Water sampling of the December 2004 borings showed slow drainage, indicating low hydraulic conductivity in the silty clay and the clayey conglomerate formations. Previous slug test on temporary piezometers installed downgradient of the site, in the backyard of the surrounding residences, showed groundwater velocities ranging between 4 and 385 feet per year. Previous pumping (June 23, 2010) showed RS05 had a maximium pump rate of 0.61 gpm. Currently RS05 has a maximium pump rate of 0.5 gpm (June 29, 2011). To further slow the migration of the contaminants of concern, organic carbon analysis showed total organic carbon in the water bearing formations ranging between 340 and 5700 mg/Kg. Along with the organic carbon, natural attenuation is occurring as evident from analysis for the electron acceptors (dissolved oxygen, nitrate, sulfate and ferric iron), the January 24, 2011 soil sample results along with the presence of biological indicators (carbon dioxide, methane, aerobic hydrocarbon degrading bacteria, and reduced nutrients ortho phosphate and ammonia as nitrogen), see Table 2.

Alameda County Health, in a letter dated November 16, 2005 concurred with the recommendations to remove the remaining on-site hydrocarbon source (based on the December 2004 sample results), continue existing groundwater extraction from well RS05 and to conduct continuous groundwater extraction from the intercept trench (T1 well). These procedures were recommended by Western Geo-Engineers in their March 8, 2005 report "Soil and Groundwater Investigation with Conceptual Model

- A Work Plan detailing the above activities was approved. The destruction of on-site monitoring wells MW01, RS02 and RS06 was completed in November 2006 along with the soil and groundwater sampling downgradient of monitor wells RS09. The encroachment permit agreement with the City of Oakland, necessary for the construction of a conveyance pipe from the Brighton Avenue trench to a soon to be constructed treatment compound at 4035 Park Blvd. had been finalized. RAH had obtaining all necessary permits from The City of Oakland. A conveyance piping system was installed and connects intercept trench wells T1, T2 and T4 to a newly installed treatment compound. Pumping from wells T1 and RS05 was initiated on April 6, 2011. A revised work plan that focused on the onsite excavation work was generated and approved by Alameda County Environmental Health. This work was scheduled to commence in August 2010, but due to lack of funding, the necessary geotechnical study could not be completed along with lack of assurance for funding the excavation work was postponed. The geotechnical study necessary for the excavation design and grading permit is currently being performed by GTC GeoTrinity Consultants, Inc.
- With the January 24, 2011 soil sample results showing reductions in contaminant levels in the area to be excavated, a new proposed work plan was submitted to determine the degree of natural attenuation that has occurred in the previously proposed excavation area. Alameda County has rejected this work plan in a letter dated July 11, 2011. This letter also

makes note of their notice to comply, dated September 8, 2010 requesting that the excavation proposed in a work plan dated February 13, 2006 be undertaken as soon as possible. The excavation poroposed in February 2006 did not take into account any natural degredation of the contaminants of concern (COC) from samples obtained in 2004. With the most recent soil sample obtained during drilling for geotechnical grading permit/excavation stability study on January 24, 2011 showing reductions in the soil contamination near previously core sample boring C6 for TPHg of 55%, Benezene of 99.5%, Toluene of 98% and Ethylbenzene of 60%. Western Geo-Engineers feels it is our due diligence to verify the reductions in COC levels and if necessary, based on the sample results, modify the excavation area to represent the current levels of COC. The extremely high cost to proceed with the 2006 excavation and disposal plan based on 2004 sample results is not prudent without first verifying what actually needs to be excavated, since recent soil sample results suggest natural contaminant attenuation is occurring.

10.1 Comment to the "Compliance Schedule" noted in the July 11, 2011 Alameda County Work Plan Rejection letter the following scheduling problems are noted.

November 18, 2010 – Resume groundwater extracton from well RS-5.

A cost benefit decision was made during the June 23, 2010 inspection of the carbon units to temporary discontinue sewer discharge from pumping of well RS05, which, at the time, averaged 0.6 gpm. The current EBMUD sewer discharge permit expired on June 30, 2010. Small pinhole leaks were observed in the two water carbon units. Groundwater pumped from RS05 contains iron bacteria that shorten the life of the units due to corrosion. The pumping was immediately turned off and the pump removed for inspection and cleaning. Contacting EBMUD concerning the shut down and subsequent necessity to renew the discharge permit, which would need to include the yet connected trench well (T1) and the proposed excavation well (EX) at a combine rate of 3 gpm would substantially increase the monthly fees charged by EBMUD. Also considered was the cost of two replacement carbon units for pumping from well RS05. Waiting until the new treatment compound was completed, which included connecting the trench well T1 was the logical decision.

The sewer discharge application to EBMUD was initiated in October 2010 to coincide with the projected completion of the treatment compound and conveyance pipe from the trench well T1 to the new treatment compound. It was anticipated that the contractor RAH would have the new treatment compound with sewer connect and conveyance pipe from the treatment compound to well T1 completed in December 2010.

In November 2010, permits to upgrade the electrical for the site to handle up to 3 well pumps and if necessary vacuum blowers etc was initited, at which time Gills Electric was hired to perform the electrical upgrade for the treatment compound.

RAH postpones construction of treatment compound and conveyance piping due to heavy rains until mid January 2011.

New EBMUD sewer discharge permit is received, mid Decmeber 2010.

Janaury 17, 2011 RAH starts construction of new treatment compound with sewer connect and trenching for conveyance pipe to T1 well.

March 17, 2011 Western Geo-Engineers paid for and receives temporary sewer discharge permit from City of Oakland. Treatment compound fence in place.

March 29, 2011 PG&E connects new treatment compound to electrical service.

March 30, 2011 New water carbon units arrive, position and make parts list to connect carbons and finish connecting pumps in wells T1 and RS5.

March 31, 2011 Connect carbons and pumps, inspect system. Start system fill carbon units to soak and inspect for leaks, no discharge to sewer. Turn system off.

April 6, 2011 Start up of pumping from T1 and RS5, obtain samples of T1 and effluent to sewer.

 November 30, 2010 – Complete permitting process for excavation and submit a schedule for ACEH review for planning and implementing excavation with excavation start date no later than May 30, 2011.

January 3, 2011 Western Geo-Engineers signed contract and paid retainer to GeoTrinity Consultants (GTC) to complete necessary geotechnical investigation for excavation/grading permit.

January 24, 2011 GTC on site for geotechnical borings. Western Geo-Engineers obtains two soil samples for current chemical analysis of soils to be excavated.

June 8, 2011 Western Geo-Engineers completes and presents work plan to assess proposed excavation area with new soil samples.

July 11, 2011 Alameda County rejects work plan.

December 6, 2010 – Begin construction of treatment compound for intercept trench

RAH postpones construction of treatment compound and conveyance piping due to heavy rains until mid January 2011. Did not receive EBMUD sewer discharge permit until December 30, 2010.

January 27, 2011 Trenching Brighton Avenue, discover sewage entering trench from apartment complex located at 4003 Park Blvd. Notify City of Oakland, they confirm, sewage from 4003 Park Blvd, not due to our trenching. Sewage completely fills Brighton Avenue trench. RAH cannot work in sewage, must wait owners of 4003 Park Blvd to fix their leaks and decontaminate our trench, and piping.

February 23, 2011 Finish treatment compound, sewer connect and conveyance to T1 well. Compound still needs security fencing and gates installed. PG&E has not yet connected electrical.

• January 6, 2011 – Treatment compound operational.

February 23, 2011 Finish treatment compound, sewer connect and conveyance to T1 well. Compound still needs security fencing and gates installed. PG&E has not yet connected electrical.

March 29, 2011 PG&E connects new treatment compound to electrical.

March 30, 2011 New water carbon units arrive, position and make parts list to connect carbons and finish connecting pumps in wells T1 and RS5.

March 31, 2011 Connect carbons and pumps, inspect system. Start system, fill carbon units to soak and inspect for leaks, no discharge to sewer. Turn system off. Notify EBMUD of start-up date, April 6, 2011.

April 6, 2011 Start pumping from T1 and RS5, obtain samples of T1 and effluent to sewer.

11.0 RECOMMENDATIONS

• The latest soil sample results (GB2-17.5) showed a decrease in contaminated soil concentrations. Proceed with previously denied work plan to assess the proposed

- excavation area soils for natural attenuation soil samples adjusted to satisfy Alameda County on sample coverage.
- Finalize geotechnical study necessary for the proposed excavation, based on results of "natural attenuation" soil core sample borings work plan.
- Obtain funding for the excavation work.
- Once funding has been secured, if necessary, commence with the permitting and excavation of contaminated soils associated with the 4035 Park Blvd.

12.0 TIME FRAME

August 2011 Complete work plan to verify contaminant concentrations. Develope

new excavation plan based off new sample information.

Completion of geotechnical investigation needed for permitting of

excavation work.

September 2011 Once funding is established proceed with the excavation of

contaminated soils based on new soil sample results. Any excavation must be completely backfilled by October 15, 2011. No excavation, grading work can be performed in Oakland between October 15 and

May 15.

13.0 LIMITATIONS

This report is based upon the following:

- A. The observations of field personnel.
- B. The results of laboratory analyses performed by a state certified laboratory.
- C. Referenced documents.
- D. Our understanding of the regulations of the State of California, Alameda County and the City of Oakland.
- E. Changes in groundwater conditions can occur due to variations in rainfall, temperature, local and regional water use, and local construction practices.
- F. In addition, variations in the soil and groundwater conditions could exist beyond the points explored in this investigation.

State Certified Laboratory analytical results are included in this report. This laboratory follows EPA and State of California approved procedures; however, WEGE is not responsible for errors in these laboratory results. The services performed by Western Geo-Engineers have been conducted in a manner consistent with the level of care and skill ordinarily exercised by members of our profession currently practicing under similar conditions in the State of California and the Oakland

area. Our work and/or supervision of remediation and/or abatement operations, active or preliminary, at this site is in no way meant to imply that we are owners or operators of this site.

Known or suspected contamination of soil and/or groundwater must be reported to the appropriate agencies in a timely manner. No other warranty, expressed or implied, is made.

Sincerely,

George Converse Project Geologist

Jack E. Nappe

CA. REG. Geologist #3037

cc: Mr. J. Wickham, Alameda County Health (510) 567-6791

Mr. Kin Man Li, property owner (510) 599-7000

Mr. Jeff Delgado, UST Waterboard

TABLE 1
GROUNDWATER ELEVATIONS AND CERTIFIED ANALYTICAL LABAORATAORY RESULTS FROM WATER SAMPLES
DESERT PETROLEUM, INC. SITE #793
4035 PARK BOULEVARD, OAKLAND, CALIFORNIA

15.0	DATE	(AMSL = Abo			, ,	TDI: C	DE1 :	TOL 1 :=: :=	ET 0."	\0.0 E := =	Letto-
ID#	DATE	WELL	DEPTH TO		free	TPH-G	BENZENE	TOLUENE	ETHYL-	XYLENES	MTBE
	SAMPLED	CASING ELEVATION	GROUND WATER	WATER ELEVATION	phase				BENZENE		
		(FEET AMSL		(FEET AMS		(UG/L)	(UG/L)	(UG/L)	(UG/L)	(UG/L)	(UG/L)
(CAT.TEO	 RNIA PUBLIC I	1.	, ,	(I LL I AIVIC	ft	(UG/L)	(1.5)	(150)	(300)	(1800)	(13)
RS-01	12/14/1989	228.15	24.25	203.9	10	19000	2600	2700	200		
RS-01	12/14/1666	220.10	24.20	200.0		15000	3500	330	170		
RS-01	2/91					6900	910	200	39		
RS-01	6/91					1600	56	180	12		
RS-01	9/91					4100	730	7.6		24	
RS-01	12/91					8300	950	160	71	190	
RS-01	11/9/1992	228.15	17.05	211.1		1700	730	9.6	16		
RS-01	4/7/1994	228.15	13	215.15		860	84	12	16	110	
RS-01	6/19/1994	228.15	13.37	214.78		1400	150	12	52		
RS-01	9/17/1994	228.15	16.33	211.82		310	30	1.8	2.8	3.9	
RS-01	3/12/1995	228.15	4.66	223.49		ND	ND	ND	ND	ND	
RS-01		DESTROYED			N OF US	ST-DISPEN	SER AREAS	(8/14/95			
RS-01	9/5/1995	REPLACED \									
VIW-01	10/4/1995	229.5	12.38	217.12		ND	ND	ND	ND	ND	
VIW-01	12/21/95	229.5	13.40	216.1		< 50	< 0.5	< 0.5	< 0.5	< 0.5	< 0.5
MW-01	03/27/96	229.5	5.53	223.97		< 50	< 0.5	< 0.5	< 0.5	< 2	< 50
MW-01	06/11/96	229.5	9.02	220.48		< 50	< 0.5	< 0.5	< 0.5	< 2	< 50
MW-01	09/04/96		11.84	217.66		< 50	< 0.5	< 0.5		-	<
VIW-01	12/11/96	229.5	12.98	216.52		< 50	< 0.5	0.9	< 0.5	< 1	< 0.
MW-01	2/21/97	229.5	9.50	220		< 50	< 0.5	0.9	< 0.5		< 0.
MW-01	5/28/97	229.5	11.18	218.32		< 50	3	3	< 0.5	-	< 0.
MW-01	9/2/1997	229.5	13.00	216.5		< 50	5	< 0.5	< 0.5	-	< 0.
WW-01	11/24/1997	229.5	14.12	215.38		< 50	5	< 0.5	< 0.5		< 0.
MW-01	2/25/1998	229.5	6.41	223.09		< 50	< 0.5	< 0.5	< 0.5	-	< 0.
MW-01	7/8/1998	229.5	7.28	222.22		< 50	< 0.5	< 0.5	< 0.5	-	<
WW-01	9/16/1998	229.5	10.96	218.54		< 50	< 0.5	< 0.5	< 0.5		< '
MW-01	11/24/1998 2/23/1999	229.5	12.24	217.26		52	2.3	5.2	< 0.5		1
MW-01 MW-01	5/5/1999	229.5 229.5	7.14 7.00	222.36 222.5		< 50 < 50	< 0.5	5 <0.5	< 0.5 < 0.5		< 0.
MW-01	8/26/1999	229.5	11.41	218.09		<50	4.1	<0.5	< 0.5	-	<
MW-01	11/10/1999	229.5	13.27	216.03		<50	<0.5	<0.5	< 0.5	-	<0.
MW-01	2/9/2000	229.5	13.76	215.74		<50	<0.5	<0.5	0.5	-	0.
MW-01	6/30/2000	229.5	10.63	218.87		<50	<0.5	<0.5	< 0.5	-	< 0.5
MW-01	8/8/2000	229.5	11.77	217.73		62	1	2	< 0.5	-	< 0.5
MW-01	11/16/2000	229.5	13.33	216.17		<50	<0.5	<0.5	< 0.5	< 1	< 0.5
MW-01	3/8/2001	229.5	12.30	217.2		<50	<0.5	<0.5	< 0.5	< 0.5	< 0.5
MW-01	5/31/2001	229.5	11.88	217.62		<50	<0.5	<0.5	< 0.5	< 0.5	< 0.5
MW-01	12/18/2001	229.5	13.74	215.76		<50	<0.5	<0.5	< 0.5	< 0.5	< 0.5
MW-01	2/19/2002	229.5	14.42	215.08		<50	<0.5	<0.5	< 0.5		< 0.5
MW-01	5/7/2002	229.5	10.78	218.72		<50	<0.5	<0.5	< 0.5	-	< 0.
MW-01	8/6/2002	229.5	12.70	216.8		<50	<0.5	<0.5			< 0.
MW-01	11/5/2002	229.5	15.00	214.5		<50	<0.5	<0.5	< 0.5	< 0.5	< 0.5
MW-01	12/12/2002	229.5	15.46	214.04			^-	^-			-
MW-01	3/13/2003	229.5	14.51	214.99		<50	<0.5	<0.5	< 0.5		< 0.
MW-01	5/6/2003	229.5	11.06	218.44		<50 <50	<0.5	<0.5	< 0.5	-	< 0.
MW-01 MW-01	8/13/2003 11/20/2003	229.5 229.5	13.13 14.85	216.37 214.65		<50 <50	<0.5 <0.5	<0.5 <0.5	< 0.5 < 0.5		< 0.
VIW-01	1/22/2003	229.5	13.65	214.65		<00	<0.5	<0.5	< 0.5	< 0.5	< 0.
MW-01	3/30/2004		11.68	217.82		<50	<0.5	<0.5	< 0.5	< 0.5	< 0.
MW-01	6/10/2004	229.5	13.08	216.42		<50	<0.5	<0.5	< 0.5		
VIW-01	9/28/2004		14.33	215.17		<50	<0.5	<0.5			
MW-01	12/8/2004		14.67	214.83		<50	<0.5	<0.5			
VIW-01	3/23/2005		9.60	219.9		<50	<0.5	<0.5	< 0.5	-	< 0.
MW-01	6/1/2005		8.64	220.86		<50	<0.5	<0.5			
VIW-01	9/21/2005		11.81	217.69		<50	1.3	<0.5			
VIW-01	12/7/2005		13.02	216.48		<50	1.7	<0.5			< 0.
VIW-01	3/28/2006		5.94	223.56		<50	<0.5				< 0.
MW-01	6/21/2006		7.63	221.87		<50	<0.5	<0.5			
MW-01	9/13/2006	229.5	11.40	218.1		<50	<0.5	<0.5	< 0.5	< 0.5	
MW-01	11/27/2006	well destr	oyed, Ala	meda Cour	nty Pub	olic Work	s Permit	#W2006-09	971		
RS-02	12/14/1989										
RS-02	6/19/1994	227.39	10.89	216.50				l			_

TABLE 1
GROUNDWATER ELEVATIONS AND CERTIFIED ANALYTICAL LABAORATAORY RESULTS FROM WATER SAMPLES
DESERT PETROLEUM, INC. SITE #793
4035 PARK BOULEVARD, OAKLAND, CALIFORNIA

		(All concentra (AMSL = Abo			լug/∟, pμ	00])					
ID#	DATE	WELL	DEPTH TO		free	TPH-G	BENZENE	TOLUENE	ETHYL-	XYLENES	MTBE
ID#	SAMPLED	CASING	GROUND	WATER	phase	IFIFG	DEINZEINE	TOLUEINE	BENZENE	ATLENES	IVITOE
	OAWII LLD	ELEVATION	WATER	ELEVATIO					DEINZEINE		
		(FEET AMSL)		(FEET AMS		(UG/L)	(UG/L)	(UG/L)	(UG/L)	(UG/L)	(UG/L)
(CALTFOR	 RNIA PUBLIC E			(1 == 1 7 11 11 11	ft	(00,1)	(1.5)	(150)	(300)	(1800)	(13)
RS-02	3/12/1995	227.39	5.26	222.13		ND	ND	ND	ND	ND	(==)
RS-02	10/4/1995	227.39	15.05	212.34		ND	ND	ND	ND	ND	
RS-02	12/21/95	227.39	9.95	217.44		< 50	< 0.5	< 0.5	< 0.5	< 0.5	< 0.5
RS-02	03/27/96	227.39	6.28	221.11		< 50	< 0.5	< 0.5	< 0.5	< 2	< 50
RS-02	06/11/96	227.39	8.00	219.39		< 50	1.2	2.8	< 0.5	< 2	< 50
RS-02	09/04/96	227.39	9.89	217.50		< 50	< 0.5	< 0.5	< 0.5	< 2	< 5
RS-02	12/11/96	227.39	8.38	219.01		< 50	< 0.5	< 0.5	< 0.5	< 1	6
RS-02	2/21/97	227.39	6.96	220.43		< 50	< 0.5	< 0.5	< 0.5	< 1	< 0.5
RS-02	5/28/97	227.39	10.02	217.37		< 50	3	3	< 0.5	< 1	< 0.5
RS-02	9/2/1997	227.39	11.46	215.93		< 50	< 0.5	< 0.5	< 0.5	< 1	< 0.5
RS-02	11/24/1997	227.39	10.43	216.96		< 50	< 0.5	1	< 0.5	3	< 0.5
RS-02	2/25/1998	227.39	3.57	223.82		< 50	< 0.5	< 0.5	< 0.5	< 1	< 0.5
RS-02	7/8/1998	227.39	8.83	218.56		< 50	< 0.5	< 0.5	< 0.5	< 1	< 1
RS-02	9/16/1998	227.39	10.60	216.79		< 50 140	< 0.5	< 0.5	< 0.5	< 1	< 1
RS-02 RS-02	11/24/1998 2/23/1999	227.39 227.39	13.27 4.06	214.12 223.33	-	< 50	2.8 < 0.5	19 < 0.5	2.6 < 0.5	3.3	15 < 0.5
RS-02	5/5/1999	227.39	7.70	219.69		< 50	< 0.5 0.7	< 0.5	< 0.5	< 1	< 0.5
RS-02	8/26/1999	227.39	11.42	215.97		200	15	23	< 0.5 1.7	23	9
RS-02	11/10/1999	227.39	15.94	211.45		< 50	<0.5	<0.5	<0.5	< 1	<0.5
RS-02	2/9/2000	227.39	8.91	218.48		< 50	<0.5	<0.5	<0.5	<1	<0.5
RS-02	6/30/2000	227.39	9.79	217.60		52	2	<0.5	<0.5	< 1	<0.5
RS-02	8/8/2000	227.39	10.71	216.68		60	<0.5	<0.5	<0.5	< 1	<0.5
RS-02	11/16/2000	227.39	10.39	217.00		< 50	<0.5	<0.5	<0.5	< 1	<0.5
RS-02	3/8/2001	227.39	6.62	220.77		< 50	<0.5	<0.5	<0.5	<0.5	<0.5
RS-02	5/31/2001	227.39	10.09	217.30		< 50	<0.5	<0.5	<0.5	<0.5	<0.5
RS-02	12/18/2001	227.39	6.99	220.40		< 50	<0.5	<0.5	<0.5	<0.5	<0.5
RS-02	2/19/2002	227.39	8.08	219.31		< 50	<0.5	<0.5	<0.5	<0.5	<0.5
RS-02	5/7/2002	227.39	9.27	218.12		< 50	<0.5	<0.5	<0.5	<0.5	<0.5
RS-02	8/6/2002	227.39	11.38	216.01		< 50	<0.5	<0.5	<0.5	<0.5	<0.5
RS-02	11/5/2002	227.39	17.09	210.30		< 50	<0.5	<0.5	<0.5	<0.5	<0.5
RS-02	12/12/2002	227.39	13.19	214.20		50	٥٠	0.5	٥٠	0.5	0.5
RS-02	3/13/2003	227.39	8.93	218.46		< 50	<0.5	<0.5	<0.5	<0.5	<0.5
RS-02 RS-02	5/6/2003 8/13/2003	227.39 227.39	8.05 11.16	219.34 216.23		< 50 < 50	<0.5 <0.5	<0.5 <0.5	<0.5 <0.5	<0.5 <0.5	<0.5 <0.5
RS-02	11/20/2003	227.39	17.62	209.77		< 50	<0.5	<0.5	<0.5	<0.5	<0.5
RS-02	1/22/2004	227.39	7.40	219.99		< 30	<0.5	V 0.3	V 0.3	V 0.5	νο.υ
RS-02	3/30/2004	227.39	7.95	219.44		< 50	<0.5	<0.5	<0.5	<0.5	<0.5
RS-02	6/10/2004	227.39	10.56	216.83		< 50	<0.5	<0.5	<0.5	<0.5	<0.5
RS-02	9/28/2004	227.39	17.02	210.37		< 50	<0.5	<0.5	<0.5	<0.5	<0.5
RS-02	12/8/2004	227.39	9.80	217.59		< 50	<0.5	<0.5	<0.5	<0.5	<0.5
RS-02	3/23/2005	227.39	5.05	222.34		< 50	<0.5	<0.5	<0.5	<0.5	<0.5
RS-02	6/1/2005	227.39	8.60	218.79		< 50	<0.5	<0.5	<0.5	<0.5	<0.5
RS-02	9/21/2005	227.39	11.45	215.94		< 50	1.4	<0.5	<0.5	<0.5	<0.5
RS-02	12/7/2005	227.39	10.82	216.57		< 50	<0.5	<0.5	<0.5	<0.5	<0.5
RS-02	3/28/2006	227.39	3.85	223.54		< 50	<0.5	<0.5	<0.5	<0.5	<0.5
RS-02	6/21/2006	227.39	8.86	218.53		< 50	<0.5	<0.5	<0.5	<0.5	<0.5
RS-02	9/13/2006	227.39	11.25	216.14	<u> </u>	< 50	<0.5	<0.5	<0.5	<0.5	<0.5
RS-02	11/27/2006	well destr	oyed, Ala	meda Cour	nty Pul	olic Work	s Permit	#W2006-09	72		
חכ מר	40/44/4000	007.01	05.67	204.04		F7000					
RS-05	12/14/1989	227.61	25.97	201.64	obcoo	57000	3100	4300	670	3400	
RS-05	2/91 6/91	227.61			sheen						
RS-05 RS-05	9/91	227.61 227.61			sheen sheen						
RS-05	12/91	227.61			sheen						
RS-05	11/9/1992	227.61	20.73	206.88	3110011	50000	650	4800	1100	15000	
RS-05	4/7/1994	227.61	18.16			27000	5000	8700	550	2800	
RS-05	6/19/1994	227.61	18.11	209.45		20000	2100	5300	470	2500	
RS-05	9/17/1994	227.61	19.63	207.98		9300	230	340	110	700	
RS-05	3/12/1995	227.61	14.54	213.07		93000	6400	2000	19000	10000	
RS-05	10/4/1995	227.61	17.53	210.08		16000	420	2100	320	1800	
RS-05	12/21/95	227.61	17.47	210.14		48000	3500	9200	840	4800	56
RS-05	03/27/96	227.61	13.51	214.1		68000	4900	18000	1700	11000	< 3000
RS-05	06/11/96	227.61	14.25	213.36		66000	6300	20000	2100	12000	< 3000

TABLE 1
GROUNDWATER ELEVATIONS AND CERTIFIED ANALYTICAL LABAORATAORY RESULTS FROM WATER SAMPLES
DESERT PETROLEUM, INC. SITE #793
4035 PARK BOULEVARD, OAKLAND, CALIFORNIA

ID#	DATE SAMPLED	(AMSL = Abor WELL CASING	DEPTH TO		free	TPH-G					
			DEI III IO				BENZENE	TOLUENE	ETHYL-	XYLENES	MTBE
	OAWII LLD		GROUND	WATER	phase	11110	DEINZEINE	TOLOLINE	BENZENE	XILLINEO	WIIDL
		ELEVATION	WATER	ELEVATIO					DENTELINE		
		(FEET AMSL)		(FEET AMS		(UG/L)	(UG/L)	(UG/L)	(UG/L)	(UG/L)	(UG/L)
		, ,	. ,	(FEET AIVIS	,	(UG/L)	, ,	, ,	` ,	, ,	` ,
	NIA PUBLIC F				ft		(1.5)	(150)	(300)	(1800)	(13)
RS-05	09/04/96	227.61	16.50	211.11		31000	2100	11000	1100	6800	400
RS-05	12/11/96	227.61	15.88	211.73		85000	7000	21000	1800	8900	570
RS-05	2/21/97	227.61	13.76	213.85	sheen	100000	5000	22000	1700	7300	< 0.5
RS-05	5/28/97	227.61	15.77	211.84		52000	4500	19000	2100	10000	< 0.5
RS-05	9/2/1997	227.61	17.47	210.14		38000	2200	9400	1300	5800	<0.5
RS-05	11/24/1997	227.61	18.67	208.94		45000	4000	16000	1900	9700	<0.5
RS-05	2/25/1998	227.61	10.53	217.08		160000	2700	31000	5300	28000	<0.5
	7/8/1998										
RS-05		227.61	13.75	213.86		45000	2800	12000	2000	8500	<10
RS-05	9/16/1998	227.61	15.80	211.81		49000	1400	7500	1700	8600	<5
RS-05	11/24/1998	227.61	16.64	210.97		89000	5300	15000	2800	13000	<10
RS-05	2/23/1999	227.61	12.36	215.25		19000	1900	11000	2500	4800	<25
RS-05	5/5/1999	227.61	12.78	214.83		78000	2000	10000	3000	15000	540
RS-05	8/26/1999	227.61	16.06	211.55		35000	870	4000	1900	8300	<1
RS-05	11/10/1999	227.61	17.54	210.07		40000	1000	5600	1800	8100	<0.5
RS-05	2/9/2000	227.61	16.31	211.3		46000	1400	6900	2700	11000	<0.5
RS-05	6/30/2000	227.61	15.15	212.46		37000	810	5200	2200	9100	<2.5
RS-05	8/8/2000	227.61	16.10	211.51		14000	330	500	1400	6500	<0.5
RS-05	11/16/2000	227.61	17.38	210.23		23000	430	2300	1100	4800	<0.5
RS-05	3/8/2001	227.61	27.72	199.89		11000	360	260	140	1500	2.6
RS-05	5/31/2001	227.61	22.96	204.65		7500	26	11	38	470	<5
RS-05	12/18/2001	227.61	15.61	212		12000	610	1200	100	1500	<5
RS-05	2/19/2002	227.61	14.80	212.81		22000	460	1700	680	4000	<5
RS-05	5/7/2002	227.61	31.77	195.84		700	150	10	19	67	5.2
RS-05	8/6/2002	227.61	31.77	195.84		< 50	<0.5	<0.5	<0.5	<0.5	<0.5
RS-05	11/5/2002	227.61	31.77	195.84		12000	150	360	21	890	<2
RS-05	12/12/2002	227.61	21.53	206.08		12000	130	300	21	030	\2
						240		1.9	2.3	9.6	4.4
RS-05	3/13/2003	227.61	36.70	190.91		240	5.5	1.9	2.3	9.6	1.4
RS-05	5/6/2003	227.61	14.52	213.09							
RS-05	8/13/2003	227.61	31.77	195.84		310	1.4	<0.5	1	2.9	<0.5
RS-05	11/20/2003	227.61	32.00	195.61		17000	150	720	240	1800	0.72
RS-05	1/22/2004	227.61	25.30	202.31							
RS-05	3/30/2004	227.61	21.90	205.71		4000	370	59	13	380	2.6
RS-05	6/10/2004	227.61	35.00	192.61		120	7	0.88	1.3	4.3	1.3
RS-05	9/28/2004	227.61	19.05	208.56		2600	110	89	75	56	<0.5
RS-05	12/8/2004	227.61	25.00	202.61		< 50	<0.5	<0.5	<0.5	<0.5	<0.5
RS-05	3/23/2005	227.61	26.05	201.56		7400	890	280	180	940	5.1
RS-05	6/1/2005	227.61	25.40	202.21		3500	380	85	59	360	3
RS-05	9/21/2005	227.61	19.00	208.61		790	34	4.7	0.86	99	<0.5
RS-05	12/7/2005	227.61	27.50	200.11		2200	65	30	24	200	1.3
RS-05	3/28/2006	227.61	19.60	208.01		5000	370	130	70	550	2.4
RS-05	6/21/2006	227.61	16.70	210.91		990	42	6.5	2.4	110	<0.5
RS-05	9/13/2006	227.61	31.00	196.61		240	11	3.2	1.2	11	0.85
RS-05	12/21/2006	227.61	28.00	199.61		4800	140	120	130	440	0.78
RS-05	3/12/2007	227.61	30.00	197.61		4300	160	130	110	600	1.5
RS-05	6/20/2007	227.61	30.00	197.61		160	7.5	3	2.2	13	0.58
RS-05	9/26/2007		22.80	204.81		2300		57	19	350	0.59
		227.61					80				
RS-05	12/18/2007	227.61	24.65	202.96		570	15	6.8	7.8	42	<0.5
RS-05	3/12/2008	227.61	20.50	207.11		4600	330	110	98	440	1.9
RS-05	6/25/2008	227.61	34.00	193.61		74	3.7	<0.5	0.5	2	0.7
RS-05	9/17/2008	227.61	23.45	204.16		280	4.4	1.5	0.55	18	<0.5
RS-05	12/17/2008	227.61	28.20	199.41		450	2.3	1.2	1.8	13	<0.5
RS-05	3/31/2009	227.61	34.00	193.61		800	120	14	2	54	2.7
RS-05	9/8/2009	227.61	22.30	205.31		1100	6.3	1	3.9	24	1.4
RS-05	3/24/2010	227.61	33.50	194.11		1700	200	29	10	110	2.6
RS-05										19	
	6/30/2010	227.61	16.03	211.58		280	6.3	1.1	<0.5		<0.5
RS-05	9/16/2010	227.61	17.02	210.59		8400	110	31	180	640	<0.5
RS-05	4/6/2011	227.61	12.62	214.99		4800	100	31	200	370	<0.9
RS-05	4/27/2011	227.61	28.70	198.91		no sample					
RS-05	5/12/2011	227.61	29.40	198.21		no sample					
	6/29/2011	227.61	20.22	207.39		1600	110	31	180	640	<0.5
RS-05							1		,,,		
	12/14/1989	227.22	22.52	204.7		11000	1400	1700	160	860	

TABLE 1
GROUNDWATER ELEVATIONS AND CERTIFIED ANALYTICAL LABAORATAORY RESULTS FROM WATER SAMPLES
DESERT PETROLEUM, INC. SITE #793
4035 PARK BOULEVARD, OAKLAND, CALIFORNIA

		(All concentra			[ug/L, pp	b])					
ID."	DATE	(AMSL = Abo			£	TDU	DENIZENE	TOLLIENE	ETIN"	WALENES	MEDE
ID#	DATE	WELL	DEPTH TO		free	TPH-G	BENZENE	TOLUENE	ETHYL-	XYLENES	MTBE
	SAMPLED	CASING	GROUND	WATER	phase				BENZENE		
		ELEVATION	WATER	ELEVATIO							
		(FEET AMSL)		(FEET AMS	. '	(UG/L)	(UG/L)	(UG/L)	(UG/L)	(UG/L)	(UG/L)
	NIA PUBLIC I	1)		ft		(1.5)	(150)	(300)	(1800)	(13)
RS-06	6/91	227.22				95000	4200	4200	650	3700	
RS-06	9/91	227.22			sheen						
RS-06	12/91	227.22				64000	3700	2300	730	4100	
RS-06	11/9/1992	227.22	19.43	207.79		19000	1600	710	500	1600	
RS-06	4/7/1994	227.22	14.42	212.8		16000	1200	1300	290	1100	
RS-06	6/19/1994	227.22	14.45	212.77		23000	1300	2200	590	2200	
RS-06	9/17/1994	227.22	19.52	207.7		24000	630	790	250	1100	
RS-06	3/12/1995	227.22	8.90	218.32		3200	450	13	82	230	
RS-06	10/4/1995	227.22	17.78	209.44		3700	170	250	38	290	
RS-06	12/21/95	227.22	14.98	212.24		3100	120	30	16	150	58
RS-06	03/27/96	227.22	10.00	217.22		6900	180	440	79	360	< 300
RS-06	06/11/96	227.22	12.00	215.22		7400	220	150	30	100	<1000
RS-06	09/04/96	227.22	15.00	212.22		1400	68	2.6	7.7	9.2	14
RS-06	12/11/96	227.22	12.36	214.86		1800	39	16	10	18	< 0.5
RS-06	2/21/97	227.22	10.00	217.22		2100	71	85	25	40	< 0.5
RS-06	5/28/97	227.22	13.56	213.66		1700	34	12	11	16	< 0.5
RS-06	9/2/1997	227.22	16.35	210.87		940	34	71	9	55	< 0.5
RS-06	11/24/1997	227.22	15.72	211.5		490	9	6	1	7	< 0.5
RS-06	2/25/1998	227.22	6.26	220.96		1400	22	47	5	52	< 0.5
RS-06	7/8/1998	227.22	11.41	215.81		1500	83	9	84	2	<10
RS-06	7/30/1998	227.22				<50	<0.5	<0.5	<0.5	<1	
RS-06	9/16/1998	227.22	13.42	213.8		990	23	<0.5	<0.5	<1	<1
RS-06	11/24/1998	227.22	15.91	211.31		3400	5.3	<0.5	<0.5	14	<0.5
RS-06	2/23/1999	227.22	7.00	220.22		1000	3.4	3.2	1.6	7.3	<0.5
RS-06	5/5/1999	227.22	10.29	216.93		1100	50	10	80	15	2
RS-06	8/26/1999	227.22	13.72	213.5		690	44	2.5	30	31	<5
RS-06	11/10/1999	227.22	13.90	213.32		1800	2	2	0.9	16	< 0.5
RS-06	2/9/2000	227.22	12.77	214.45		410	3	3	4	7	< 0.5
RS-06	6/30/2000	227.22	12.69	214.53		660	7	2	5	6	< 0.5
RS-06	8/8/2000	227.22	14.72	212.5		660	2	3	2	6	< 0.5
RS-06	11/16/2000	227.22	15.28	211.94		560	1	2	1	5	< 0.5
RS-06	3/8/2001	227.22	10.10	217.12		2200	<0.5	<0.5	<0.5	<0.5	<0.5
RS-06	5/31/2001	227.22	12.96	214.26		630	<0.5	<0.5	<0.5	<0.5	<5
RS-06	12/18/2001	227.22	10.88	216.34		56	0.53	<0.5	<0.5	0.56	<0.5
RS-06	2/19/2002	227.22	11.08	216.14		<50	<0.5	<0.5	0.6	<0.5	<0.5
RS-06	5/7/2002	227.22	12.31	214.91		240	<0.5	<0.5	<0.5	<0.5	<0.5
RS-06	8/6/2002	227.22	14.23	212.99		130	<0.5	<0.5	<0.5	<0.5	3
RS-06	11/5/2002	227.22	17.99	209.23		<50	<0.5	<0.5	<0.5	<0.5	<0.5
RS-06	12/12/2002	227.22	17.57	209.65		.50					
RS-06	3/13/2003	227.22	11.82			120	<0.5	<0.5	<0.5	<0.5	<0.5
RS-06	5/6/2003	227.22	10.10	217.12		<50	<0.5	<0.5	<0.5	<0.5	<0.5
RS-06	8/13/2003	227.22	13.88	213.34		<50	<0.5	<0.5	<0.5	<0.5	<0.5
RS-06	11/20/2003	227.22	18.62	208.6		<50	<0.5	<0.5	<0.5	<0.5	<0.5
RS-06	1/22/2004	227.22	11.24	215.98		-30	10.0	10.0	10.0	10.0	10.0
RS-06	3/30/2004	227.22	10.72	216.5		<50	<0.5	<0.5	<0.5	<0.5	<0.5
RS-06	6/10/2004	227.22	13.52	213.7		<50	<0.5	<0.5	<0.5	<0.5	<0.5
RS-06	9/28/2004	227.22	17.95	209.27		<50	<0.5	<0.5	<0.5	<0.5	<0.5
RS-06	12/8/2004	227.22	14.80	212.42		<50	<0.5	<0.5	<0.5	<0.5	<0.5
RS-06	3/23/2004	227.22	7.62			<50	<0.5	<0.5	<0.5	<0.5	<0.5
RS-06	6/1/2005		10.72			<50	<0.5	<0.5	<0.5		<0.5
RS-06	9/21/2005	227.22	13.22			<50 <50	1.5	<0.5	<0.5		<0.5
RS-06	12/7/2005	227.22	14.02			<50 74		<0.5	<0.5	<0.5	<0.5
RS-06	3/28/2006		6.03			<50		<0.5			<0.5
RS-06	6/21/2006	227.22	10.40			100			<0.5		<0.5
RS-06	9/13/2006					<50					<0.5
RS-06		well destr								<0.5	<0.5
RS-07	12/14/1989	195.99									
RS-07	7/90	195.99				5600000	24000	210000	50000	740000	
RS-07	2/91	195.99			shhen	5555550	21000		20000	. 20000	
RS-07	6/91	195.99			sheen						
RS-07	9/91	195.99			sheen						
RS-07	12/91	195.99			30011	270000	11000	22000	2000	13000	l

TABLE 1
GROUNDWATER ELEVATIONS AND CERTIFIED ANALYTICAL LABAORATAORY RESULTS FROM WATER SAMPLES
DESERT PETROLEUM, INC. SITE #793
4035 PARK BOULEVARD, OAKLAND, CALIFORNIA

		(All concentra			[ug/L, pp	obJ)					
		(AMSL = Abo								100 E:-	Lene
ID#	DATE	WELL	DEPTH TO	GROUND	free	TPH-G	BENZENE	TOLUENE	ETHYL-	XYLENES	MTBE
	SAMPLED	CASING	GROUND	WATER	phase				BENZENE		
		ELEVATION	WATER	ELEVATIO	prod.						
		(FEET AMSL)	(FEET)	(FEET AMS		(UG/L)	(UG/L)	(UG/L)	(UG/L)	(UG/L)	(UG/L)
CALTECE	NIA PUBLIC I			(ft	()	(1.5)	(150)	(300)	(1800)	(13)
	1				11						(13)
RS-07	11/9/1992	195.99	4.62	191.37		81000	12000	16000	1900	13000	
RS-07	4/7/1994	195.99	4.03	191.96		74000	16000	16000	1400	8500	
RS-07	6/19/1994	195.99	4.07	191.92		83000	22000	19000	1500	9500	
RS-07	9/17/1994	195.99	4.05	191.94		270000	13000	15000	2100	1100	
RS-07	3/12/1995	195.99	3.72	192.27		35000	5100	560	6300	3600	
RS-07	10/4/1995	195.99	4.03	191.96		96000	14000	14000	1300	7000	
RS-07	12/21/95	195.99	3.95	192.04		70000	9300	12000	860	5600	210
RS-07	03/27/96	195.99	3.80	192.19		64000	8900	14000	1100	8300	< 3000
RS-07	06/11/96	195.99	3.79	192.2		65000	12000	17000	1600	9700	<5000
RS-07	09/04/96	195.99	3.99	192		20000	4900	2100	670	4400	100
RS-07	12/11/96	195.99	3.78	192.21		17000	4400	7500	570	4600	180
RS-07	2/21/97	195.99	3.82	192.17		93000	31000	47000	3800	23000	<0.5
RS-07	5/28/97	195.99	3.82	192.17		52000	12000	8200	2000	11000	<0.5
RS-07	9/2/1997	195.99	3.96	192.03		28000	6100	2800	950	3800	<50
RS-07	11/24/1997	195.99	3.76	192.23		18000	4300	5900	600	2900	<0.5
RS-07	2/25/1998	195.99	3.70	192.29		13000	4300	7100	1100	5800	
RS-07	7/8/1998	195.99	3.76	192.23		45000	10000	3400	2000	8000	<10
RS-07	7/30/1998	195.99				72000	12000	2100	2000	9100	
RS-07	9/16/1998	195.99	3.83	192.16		5000	6500	160	<2.5	500	<5
RS-07	11/24/1998	195.99	3.77	192.22		19000	2100	1100	500	2100	<0.5
RS-07	2/23/1999	195.99	3.70	192.29		83000	6500	9900	1200	7000	<10
RS-07	5/5/1999	195.99	3.88	192.11		47000	7400	4800	1300	7400	540
			4.16	191.83							
RS-07	8/26/1999	195.99				15000	3400	91	950	970	
RS-07	11/10/1999	195.99	4.12	191.87		10000	2900	170	630	1200	
RS-07	2/9/2000	195.99	3.98	192.01		9400	1400	120	480	600	<0.5
RS-07	6/30/2000	195.99	4.04	191.95		8200	3300	190	430	540	< 0.5
RS-07	8/8/2000	195.99	4.06	191.93		11000	2300	150	430	520	
RS-07	11/16/2000	195.99	4.04	191.95		5400	1500	40	240	200	
RS-07	3/8/2001	195.99	3.94	192.05		12000	3300	260	480	850	
RS-07	5/31/2001	195.99	4.01	191.98		10000	1900	120	320	620	<100
RS-07	12/18/2001	195.99	4.81	191.18		2700	450	21	86	120	2.3
RS-07	2/19/2002	195.99	3.91	192.08		20000	2600	360	570	1900	11
RS-07	5/7/2002	195.99	3.97	192.02		9200	1400	120	360	780	6.6
RS-07	8/6/2002	195.99	4.06	191.93		8300		71	250	480	
							1300				<10
RS-07	11/5/2002	195.99	4.11	191.88		9300	1500	90	330	680	<10
RS-07	12/12/2002	195.99	4.13	191.86							
RS-07	3/13/2003	195.99	4.02	191.97		5500	990	51	180	330	6.1
RS-07	5/6/2003	195.99	3.98	192.01		4800	740	36	160	310	4.7
RS-07	8/13/2003	195.99	4.09	191.9		9400	1300	65	310	620	6.1
RS-07			4.10			4800					
	11/20/2003	195.99		191.89		4800	700	13	110	110	<5
RS-07	1/22/2004	195.99	4.12	191.87							
RS-07	3/30/2004	195.99	4.05	191.94		3800	540	33	140	210	3.4
RS-07	6/10/2004	195.99	4.12	191.87		4000	740	2.2	82	130	2.8
RS-07	9/28/2004	195.99	4.18	191.81		5000	640	20	110	130	2.8
RS-07	12/8/2004	195.99	3.92	192.07		3700	290	18	130	190	0.56
RS-07	3/23/2005	195.99	4.00	191.99		4600	220	17	100	170	2.4
RS-07	6/1/2005	195.99	4.11	191.88		4700	660	41	140	290	3.7
RS-07	9/21/2005	195.99	4.14	191.85		4600	360	18	67	130	3.6
RS-07	12/7/2005	195.99	4.13	191.86		3400	160	10	89	86	1.2
RS-07	3/28/2006	195.99	3.93	192.06		1400	170	10	30	49	
RS-07	6/21/2006	195.99	4.11	191.88		4800	570	27	100	150	
RS-07	9/13/2006	195.99	4.13	191.86		4700	570	15	70	73	
RS-07	12/21/2006	195.99	4.08	191.91		1600	100	3.7	37	30	
RS-07	3/12/2007	195.99	3.98	192.01		1500	220	3.7	40	35	
RS-07	6/20/2007	195.99	4.10	191.89		3700	530	18	52	69	3.2
RS-07	9/26/2007	195.99	4.13	191.86		2300	240	5.1		22	
RS-07	12/18/2007	195.99	3.83	192.16		1800	66	2.4		20	
RS-07	3/12/2008	195.99		192		2300	190	5.4		39	
RS-07	6/25/2008	195.99	4.13	191.86		3000	320	17	36	90	3.1
RS-07	9/17/2008	195.99	4.22	191.77		1400	38	2.2	40	12	
RS-07	12/17/2008	195.99	4.12	191.87		1700	76	3		21	
RS-07	3/31/2009	195.99	4.12	191.89		2400				27	
RS-07	9/8/2009		4.10				190	3.6			
		195.99		191.81		2700	140	7.3	42	14	

TABLE 1
GROUNDWATER ELEVATIONS AND CERTIFIED ANALYTICAL LABAORATAORY RESULTS FROM WATER SAMPLES
DESERT PETROLEUM, INC. SITE #793
4035 PARK BOULEVARD, OAKLAND, CALIFORNIA

		(All concentra			[ug/L, pp	ob])					
ID#	DATE	(AMSL = Abo			6u	TDUA	DENIZENIE	TOLLIENE	ETI N/I	VVIENES	MTDE
ID#	DATE	WELL	DEPTH TO		free	TPH-G	BENZENE	TOLUENE	ETHYL-	XYLENES	MTBE
	SAMPLED	CASING	GROUND	WATER	phase				BENZENE		
		ELEVATION	WATER	ELEVATIO							
		(FEET AMSL)		(FEET AMS	,	(UG/L)	(UG/L)	(UG/L)	(UG/L)	(UG/L)	(UG/L)
	NIA PUBLIC I				ft		(1.5)	(150)	(300)	(1800)	(13)
S-07	3/24/2010	195.99	4.11			2100	130	5.8	66	14	1.6
S-07	6/30/2010	195.99	4.08	191.91		no sample					
RS-07	9/16/2010	195.99	4.12	191.87		3500	490	9	56	12	3.5
RS-07	4/6/2011	195.99	4.12	191.87		2000	190	3.7	46	17	2.2
RS-07	4/27/2011	195.99	4.36	191.63		no sample					
RS-07	5/12/2011	195.99	4.48	191.51		no sample					
RS-07	6/29/2011	195.99	4.18	191.81		no sample					
RS-08	12/14/1989										
RS-08	09/04/96										
RS-08	12/11/96										
RS-08	2/21/97										
RS-08	5/28/97										
RS-08	9/2/1997										
RS-08	11/24/1997										
RS-08	2/25/1998										
RS-08	7/8/1998										
RS-08	9/16/1998										
RS-08	11/24/1998										
RS-08	2/23/1999										
RS-08	5/5/1999										
RS-08	8/26/1999	214.67	7.25	207.42		160000	24000	25000	4000	24000	
							24000	35000	4200	24000	<5 <0.5
RS-08	11/10/1999	214.67	8.69	205.98		150000	21000	29000	3000	14000	
RS-08	2/9/2000	214.67	7.23	207.44		14000	1900	3200	270	2300	<0.5
RS-08	6/30/2000	214.67	3.99	210.68		6400	570	870	150	770	<0.5
RS-08	8/8/2000	214.67	7.52	207.15		100000	24000	40000	2300	9900	<0.5
RS-08	11/16/2000	214.67	6.14	208.53		110000	14000	21000	2100	9600	<20
RS-08	3/8/2001	214.67	9.40	205.27		10000	740	840	220	990	<2
RS-08	5/31/2001	214.67	6.83	207.84		730	11	29	4.2	31	<5
RS-08	12/18/2001	214.67	7.14	207.53		4500	230	370	77	750	<0.5
RS-08	2/19/2002	214.67	7.69	206.98		780	33	21	5.1	45	<0.5
RS-08	5/7/2002	214.67	7.82	206.85		24000	1500	1800	830	2700	<10
RS-08	8/6/2002	214.67	13.46	201.21	0.04						
RS-08	11/5/2002	214.67	13.96	200.71	0.40						
RS-08	12/12/2002	214.67	14.38	200.29	0.08						
RS-08	3/13/2003	214.67	10.99	203.68		90000	1100	14000	2500	12000	<50
RS-08	5/6/2003	214.67	5.35	209.32		1600	6.7	46	21	170	<0.5
RS-08	8/13/2003	214.67	11.96	202.71		100000	1200	10000	2500	13000	<50
RS-08	11/21/2003	214.67	12.30	202.37		100000	1700	10000	1700	12000	<25
RS-08	1/22/2004	214.67	9.63	205.04							
RS-08	3/30/2004	214.67	8.70	205.97		18000	69	110	130	1200	<5
RS-08	6/10/2004	214.67	10.65	204.02		33000	210	350	360	2300	<5
RS-08	9/28/2004	214.67	9.00	205.67		6000	59	20	100	170	<1
RS-08	12/8/2004	214.67	4.50	210.17		1100	<0.5	<0.5	<0.5	0.66	<0.5
				210.17							-
RS-08	3/23/2005	214.67	3.65			<50 4700	<0.5	<0.5	<0.5	<0.5	<0.5
RS-08	6/1/2005	214.67 214.67	9.70	204.97	e e u I - I	4700	330	210	250	330	<0.5
RS-08	9/21/2005		40	001.01	coula n		der landscap				-
RS-08	12/7/2005	214.67	12.76	201.91		30000	1100	1500	810	2800	<5
RS-08	3/28/2006		3.42			<50	<0.5	<0.5	<0.5	<0.5	<0.5
RS-08	6/21/2006		7.03			6300	630	710	310	720	
RS-08	9/13/2006	214.67	11.13			29000	1600	2800	1300	4000	
RS-08	12/21/2006		10.67	204		60000	1900		1300	5200	<7
RS-08	3/12/2007	214.67			dog in b		ould not acce				
RS-08	6/20/2007	214.67	11.19	203.48		23000			780	2600	<2.5
RS-08	9/26/2007	214.67			dog in b	ackyard, co	ould not acce	ess well			
RS-08	12/18/2007	214.67			could no	ot unlach sid	de gate to en	ter backyar	d		
RS-08	3/12/2008	214.67	9.36	205.31		18000	81	41	51	560	<4
RS-08	6/25/2008		12.28			26000	480	870	430	2800	
RS-08	9/17/2008		12.13			30000	680	880		3400	
RS-08	12/17/2008	214.67	.20		dogs in		could not acc		330	3130	,,,
							could not acc				1
	3/31/2000										
RS-08 RS-08	3/31/2009 9/8/2009						could not acc				

TABLE 1
GROUNDWATER ELEVATIONS AND CERTIFIED ANALYTICAL LABAORATAORY RESULTS FROM WATER SAMPLES
DESERT PETROLEUM, INC. SITE #793
4035 PARK BOULEVARD, OAKLAND, CALIFORNIA

		(All concentra (AMSL = Abo			[ug/L, pp	00])					
ID#	DATE	WELL	ve mean sea		free	TPH-G	BENZENE	TOLUENE	ETHYL-	XYLENES	MTBE
וט#	SAMPLED	CASING	GROUND	WATER	phase	11110	DLINZLINL	TOLULINL	BENZENE	XILLINES	WITEL
	SAMPLED		WATER	ELEVATION					DEINZEINE		
						(110/1)	(110/1)	(110/1)	(110/1)	(110/1)	(110/1)
		(FEET AMSL)		(FEET AMS	. '	(UG/L)	(UG/L)	(UG/L)	(UG/L)	(UG/L)	(UG/L)
	NIA PUBLIC I)		ft		(1.5)	(150)	(300)	(1800)	(13)
RS-08	6/30/2010	214.67			dogs in	backyard, o	could not acc	ess well			
RS-08	9/16/2010	214.67	8.98	205.69		17000	260	140	240	1600	<0.5
RS-08	4/6/2011	214.67	3.63	211.04		570	29	0.58	<0.5	6.2	<0.5
RS-08	4/27/2011	214.67	8.42	206.25		no sample					
RS-08	5/12/2011	214.67	9.73	204.94		no sample					
RS-08	6/29/2011	214.67	10.20	204.47		no sample					
	0/20/2011	214.07	10.20	204.47		no sample					
RS-09	12/14/1989										
RS-09	09/04/96										
RS-09	12/11/96										
RS-09	2/21/97										
RS-09	5/28/97										
RS-09	9/2/1997										
RS-09	11/24/1997										
RS-09	2/25/1998				1						
RS-09	7/8/1998										
RS-09	9/16/1998										
RS-09	11/24/1998										
RS-09	2/23/1999										
RS-09	5/5/1999	195.63	7 10	100.47		47000				4000	
RS-09	8/26/1999		7.46	188.17		17000	3500	1200	360	1600	180
RS-09	11/10/1999	195.63	7.91	187.72		2800	520	62	46	130	<0.5
RS-09	2/9/2000	195.63	6.09	189.54		3400	650	74	64	130	
RS-09	6/30/2000	195.63	6.77	188.86		3000	600	79	74	120	<0.5
RS-09	8/8/2000	195.63	7.32	188.31		4900	500	430	160	530	<0.5
RS-09	11/16/2000	195.63	6.33	189.3		3000	350	220	90	220	<0.5
RS-09	3/8/2001	195.63	4.93	190.7		<50	3.4	<0.5	<0.5	<0.5	<0.5
RS-09	5/31/2001	195.63	4.01	191.62		510	96	6		9.1	5.5
RS-09	12/18/2001	195.63	4.81	190.82		210	11	1.8	3.9	7.6	
RS-09	2/19/2002	195.63	4.99	190.64		<50	<0.5	<0.5	<0.5		
RS-09	5/7/2002	195.63	6.08	189.55		130	7.9	<0.5	1.2		
		195.63		188.7		380		1.2	2.3	2.9	
RS-09	8/6/2002		6.93				29				
RS-09	11/5/2002	195.63	7.53	188.1		1800	240	9	27	110	8.6
RS-09	12/12/2002	195.63	7.23	188.4							
RS-09	3/13/2003	195.63	5.73	189.9		410	30	3			
RS-09	5/6/2003	195.63	4.83	190.8		910	72	15	9.2	26	5.5
RS-09	8/13/2003	195.63	8.24	187.39		810	20	<0.5	2.4	1.6	3.6
RS-09	11/20/2003	195.63	6.99	188.64		3600	920	5.3	6.1	20	30
RS-09	1/22/2004	195.63	5.43	190.2							
RS-09	3/30/2004	195.63	5.07	190.56		1900	360	9.3	19	48	21
RS-09	6/10/2004	195.63	6.18	189.45		950	180	3.3	8.4	14	
RS-09	9/28/2004	195.63	6.94	188.69		4900	1800	5.9	5		
RS-09											
	12/8/2004	195.63	4.42	191.21		74	<0.5	<0.5	<0.5	<0.5	<0.5
RS-09	3/23/2005	195.63	4.10	191.53		540	99	1.1	1.1	4.5	
RS-09	6/1/2005	195.63	5.12	190.51		3300	170	14	77	87	12
RS-09	9/21/2005	195.63	6.60	189.03		330	1.2	<0.5	<0.5	0.58	1.8
RS-09	12/7/2005	195.63	5.92	189.71		88	<0.5	<0.5	<0.5	0.58	
RS-09	3/28/2006	195.63	3.76	191.87		360	11	0.72	3.6	2.5	7.1
RS-09	6/21/2006	195.63	5.40	190.23	1	860	23	2.9	7.2		
RS-09	9/13/2006	195.63	6.45			350	2.4	<0.5	1.1	4.2	
RS-09	12/21/2006	195.63	5.82	189.81		85	<0.5	<0.5			
RS-09	3/12/2007	195.63	5.08	190.55		1000	25	12			
RS-09	6/20/2007	195.63	6.67	188.96		1300	130	4.4	6		
RS-09	9/26/2007	195.63	7.45	188.18		1800	310	2.3			
RS-09	12/18/2007	195.63	6.05	189.58		97	2.5	<0.5			
RS-09	3/12/2008	195.63	5.43			82	1.6	<0.5			
RS-09	6/25/2008	195.63	7.03	188.6		2500	450	14	20	81	2.8
RS-09	9/17/2008	195.63	7.81	187.82	1	3100	830	4.9	7.7	37	4.7
RS-09	12/17/2008	195.63	6.87	188.76	1	51	1.7	<0.5	<0.5	<0.5	<0.5
RS-09	3/31/2009	195.63	5.64	189.99		72	1	<0.5			
	9/8/2009	195.63	7.45	188.18		2800	700	2.9			2.7
	3/0/2003	190.00			-						
RS-09 RS-09	3/24/2010	195.63	5.26	190.37		57	3.7	<0.5	<0.5	0.58	<0.5

TABLE 1
GROUNDWATER ELEVATIONS AND CERTIFIED ANALYTICAL LABAORATAORY RESULTS FROM WATER SAMPLES
DESERT PETROLEUM, INC. SITE #793
4035 PARK BOULEVARD, OAKLAND, CALIFORNIA

		(All concentra			[ug/L, pp	pb])					
	D. 4 TT	(AMSL = Abo			,	TD::-	DE1	TOL 1 := : :=	ETIN"	104 F1 == -	. err
ID#	DATE	WELL	DEPTH TO		free	TPH-G	BENZENE	TOLUENE	ETHYL-	XYLENES	MTBE
	SAMPLED	CASING	GROUND	WATER	phase				BENZENE		
		ELEVATION	WATER	ELEVATIO							
		(FEET AMSL)	(FEET)	(FEET AMS	SL)	(UG/L)	(UG/L)	(UG/L)	(UG/L)	(UG/L)	(UG/L)
(CALIFO	RNIA PUBLIC I	HEALTH GOAL)		ft		(1.5)	(150)	(300)	(1800)	(13)
RS-09	9/16/2010	195.63	7.09	188.54		1800	410	2.5	3.5	17	1.6
RS-09	4/6/2011	195.63	4.72	190.91		6400	1900	6.6	20	83	
RS-09	4/27/2011	195.63	6.45	189.18		no samples		0.0			
RS-09	5/12/2011	195.63	7.00	188.63		no samples					
RS-09	6/29/2011	195.63	7.00	188.63							
3-09	6/29/2011	195.63	7.00	100.03		no samples					
20.40	40/44/4000										
RS-10	12/14/1989										
RS-10	09/04/96										
RS-10	12/11/96										
RS-10	2/21/97										
RS-10	5/28/97										
RS-10	9/2/1997										
RS-10	11/24/1997										
RS-10	2/25/1998										
RS-10	7/8/1998										
RS-10	9/16/1998										
RS-10	11/24/1998										
RS-10	2/23/1999										
RS-10	5/5/1999										
	8/26/1999	208.46	3.76	204.7		5100	160	240	190	1000	20
RS-10								340			32 -0.5
RS-10	11/10/1999	208.46	3.83	204.63		500	7	2	2	4	
RS-10	2/9/2000	208.46	0.31	208.15		100	4	3		6	
RS-10	6/30/2000	208.46	2.22	206.24		640	5	2	4	2	
RS-10	8/8/2000	208.46	2.46	206		460	2	2	2	7	<0.5
RS-10	11/16/2000	208.46	2.46	206		360	1	1	2	<1	<0.5
RS-10	3/8/2001	208.46	2.82	205.64		53	<0.5	<0.5	<0.5	<0.5	<0.5
RS-10	5/31/2001	208.46	4.93	203.53		210	<0.5	<0.5	1.5	5	<5
RS-10	12/18/2001	208.46	2.10	206.36		<50	<0.5	<0.5	<0.5	<0.5	<0.5
RS-10	2/19/2002	208.46	2.29	206.17		<50	<0.5	<0.5	<0.5	<0.5	<0.5
RS-10	5/7/2002	208.46	2.92	205.54		<50	<0.5	<0.5	<0.5	<0.5	<0.5
RS-10	8/6/2002	208.46	4.11	204.35		<50	<0.5	0.7	<0.5	1.6	
RS-10	11/5/2002	208.46	4.05	204.41		54	<0.5	1.2	<0.5	1.1	<0.5
RS-10	12/12/2002	208.46	6.81	201.65		0.	10.0		10.0		10.0
RS-10	3/13/2003	208.46	3.00	205.46		<50	<0.5	<0.5	<0.5	<0.5	<0.5
									<0.5	<0.5	
RS-10	5/6/2003	208.46	2.55	205.91		<50	<0.5	<0.5			
RS-10	8/13/2003	208.46	3.68	204.78		<50	<0.5	<0.5	<0.5	<0.5	
RS-10	11/20/2003	208.46	4.45	204.01		<50	<0.5	<0.5	<0.5	<0.5	<0.5
RS-10	1/22/2004	208.46									
RS-10	3/30/2004	208.46	3.05	205.41		<50	<0.5	<0.5	<0.5	<0.5	<0.5
RS-10	6/10/2004	208.46	4.85	203.61		<50	<0.5	<0.5		<0.5	
RS-10	9/28/2004	208.46	6.75	201.71		<50	4.6	<0.5	<0.5	<0.5	<0.5
RS-10	12/8/2004	208.46	1.74	206.72		<50	<0.5	<0.5	<0.5	<0.5	<0.5
RS-10	3/23/2005	208.46	1.85	206.61		<50	<0.5	<0.5	<0.5	<0.5	<0.5
RS-10	6/1/2005	208.46	2.88	205.58		<50	<0.5	<0.5		<0.5	
RS-10	9/21/2005	208.46	4.35	204.11		<50	<0.5	<0.5		<0.5	
RS-10	12/7/2005	208.46	3.38	205.08		<50	<0.5	<0.5	<0.5	<0.5	
RS-10	3/28/2006	208.46	1.75	206.71		<50	<0.5	<0.5	<0.5	<0.5	
RS-10	6/21/2006	208.46	2.91	205.55		350	110	0.73	2.8	1.9	
RS-10				205.55		<50				<0.5	
	9/13/2006		4.18			-	0.86	<0.5		10.0	10.0
RS-10	12/21/2006	208.46	2.78	205.68		<50	0.86	<0.5		<0.5	
RS-10	3/12/2007	208.46	2.80	205.66		<50	<0.5	<0.5		<0.5	
RS-10	6/20/2007	208.46	4.25	204.21		<50	<0.5	<0.5		<0.5	
RS-10	9/26/2007	208.46	4.38	204.08		150		<0.5		16	
RS-10	12/18/2007	208.46	4.38	204.08		220	<0.5	<0.5		8.4	
RS-10	3/12/2008	208.46	2.97	205.49		<50	<0.5	<0.5	<0.5	<0.5	<0.5
RS-10	6/25/2008	208.46	6.93	201.53		360	0.82	1.1	<0.5	1	<0.5
RS-10	9/17/2008	208.46	6.97	201.49		120	1.1	<0.5		<0.5	
RS-10	12/17/2008	208.46	3.72	204.74		<50	<0.5	<0.5		<0.5	
RS-10	3/31/2009	208.46	3.05	205.41		<50		<0.5		<0.5	
RS-10	9/8/2009	208.46	7.80	200.66		77	5.6	<0.5		<0.5	
RS-10	3/24/2010	208.46	2.92	205.54		<50	<0.5	<0.5		<0.5	
			2.92	∠∪0.54			<0.5	<0.5	<0.5	<0.5	<0.5
RS-10	6/30/2010	208.46		0000		no access					
RS-10	9/16/2010	208.46	5.78	202.68		53	4.4	3.6	0.8	1.4	<0.

TABLE 1
GROUNDWATER ELEVATIONS AND CERTIFIED ANALYTICAL LABAORATAORY RESULTS FROM WATER SAMPLES
DESERT PETROLEUM, INC. SITE #793
4035 PARK BOULEVARD, OAKLAND, CALIFORNIA

		(All concentra	tions in part	s per billion	[ug/L, pp	ob])					
		(AMSL = Abo	ve mean sea	a level)							
ID#	DATE	WELL	DEPTH TO		free	TPH-G	BENZENE	TOLUENE	ETHYL-	XYLENES	MTBE
	SAMPLED	CASING	GROUND	WATER	phase				BENZENE		
	SAMELLE								DLINZLINL		
		ELEVATION	WATER	ELEVATIO							
		(FEET AMSL)	(FEET)	(FEET AMS	SL)	(UG/L)	(UG/L)	(UG/L)	(UG/L)	(UG/L)	(UG/L)
CALIFO	RNIA PUBLIC I	HEALTH GOAL)		ft		(1.5)	(150)	(300)	(1800)	(13)
RS-10	4/6/2011	208.46	2.34	200.42			(=10)	(===,	(222)	(====;	(==)
				206.12		o sample					
RS-10	4/27/2011	208.46	2.89	205.57	n	o sample					
RS-10	5/12/2011	208.46	3.10	205.36	n	o sample					
RS-10	6/29/2011	208.46	2.40	206.06		o sample					
10-10	0/23/2011	200.40	2.40	200.00	- 11	o sampie					
R1	12/14/1989										
R1	09/04/96	227.69	15.00	212.69		1800	1100	3	29	< 10	< 30
R1	12/11/96	227.69	10.30	217.39		<50	<0.5	< 0.5	< 0.5	< 1	4
	2/21/97	227.69	11.88					9		13	-0.5
R1				215.81		2500	670				
R1	5/28/97	227.69	14.03	213.66		24000	4300	36	2000	370	<0.5
R1	9/2/1997	227.69	14.98	212.71		4400	320	6	340	72	20
R1	11/24/1997	227.69	14.06	213.63		100	39	1	18	10	<0.5
R1	2/25/1998	227.69	8.93	218.76		1200	400	8		150	
R1	7/8/1998	227.69	11.36	216.33		68	14	< 0.5		< 1	<1
R1	9/16/1998	227.69	13.30	214.39		16000	3400	92	< 0.5	410	<1
R1	11/24/1998	227.69	10.72	216.97		340	19	1.6	35	9.7	<0.5
R1	2/23/1999	227.69	9.34	218.35		60	16	0.6		1.2	
R1	5/5/1999	227.69	11.30	216.39		1300	290	3		1	
R1	8/26/1999	227.69	13.97	213.72		6500	630	<0.5	1300	<1	<1
R1	11/10/1999	227.69	13.73	213.96		480	12	4	22	9	<0.5
R1	2/9/2000	227.69	13.10	214.59		<50	8	<0.5	1	<1	<0.5
	6/30/2000								-	220	
R1		227.69	13.42	214.27		2600	350	35			<0.5
R1	8/8/2000	227.69	14.25	213.44		10000	910	76	2100	390	<0.5
R1	3/8/2001	227.69	13.72	213.97		<50	< 0.5	<0.5	<0.5	< 0.5	< 0.5
R1	3/8/2001	227.69	13.72	213.97		<50	<0.5	<0.5	<0.5	<0.5	<0.5
R1		227.69	15.77	211.92		3800	400	16		67	
	5/31/2001								-		<5
R1	12/18/2001	227.69	9.90	217.79		<50	<0.5	<0.5	1.5	<0.5	<0.5
R1	2/19/2002	227.69	10.86	216.83		<50	< 0.5	<0.5	<0.5	< 0.5	< 0.5
R1	5/7/2002	227.69	16.17	211.52		53	3.3	<0.5	1	<0.5	<0.5
R1	8/6/2002	227.69	16.83	210.86		<50	<0.5	<0.5	-	<0.5	
										<0.5	<0.5
R1	11/5/2002	227.69	16.92	210.77	ary, gro	undwater d	eeper than 2	10.77 foot e	levation		
R1	12/12/2002	227.69	16.94	210.75							
R1	3/13/2003	227.69	15.69	212		<50	4.5	<0.5	<0.5	<0.5	<0.5
R1	5/6/2003	227.69	10.75	216.94		<50	<0.5	<0.5		<0.5	
R1						430	17	<0.5	-	1.1	<0.5
	8/13/2003	227.69	16.04	211.65		430	17	<0.5	1.4	l. I	<0.5
R1	11/20/2003	227.69	dry								
R1	1/22/2004	227.69	14.40	213.29							
R1	3/30/2004	227.69	14.05	213.64		<50	2.8	<0.5	<0.5	<0.5	<0.5
R1	6/10/2004	227.69	15.85	211.84		3200	85	2.6	-	8.3	
R1	9/28/2004	227.69	15.06	212.63		2000	35	2.2		4.4	
R1	12/8/2004	227.69	9.70	217.99		<50	<0.5	<0.5		<0.5	<0.5
R1	3/23/2005	227.69	8.58	219.11	I	<50	<0.5	<0.5	<0.5	<0.5	<0.5
R1	6/1/2005	227.69	13.30	214.39		330	12	<0.5		1.4	
R1	9/21/2005		14.92	212.77		3400	20	1.3	-	4.4	
		227.69							-		
R1	12/7/2005	227.69	15.50	212.19		1100	4.2	0.65		0.94	
₹1	3/28/2006	227.69	8.82	218.87		<50	<0.5	<0.5	< 0.5	< 0.5	<0.5
R1	6/21/2006	227.69	11.35	216.34		<50	<0.5	<0.5	<0.5	<0.5	<0.5
R1	9/13/2006	227.69	13.55	214.14		<50	<0.5	<0.5		<0.5	
R1											
	12/21/2006			213.34		<50	<0.5	<0.5			10.0
R1	3/12/2007	227.69	11.76			<50	<0.5	<0.5		<0.5	
R1	6/20/2007	227.69	13.48	214.21	I	<50	<0.5	<0.5	<0.5	<0.5	<0.5
R1	9/26/2007	227.69	15.08	212.61		<50		<0.5		<0.5	
R1	12/18/2007	227.69	15.25	212.44		<50				<0.5	
R1	3/12/2008	227.69	12.62	215.07		<50				<0.5	
₹1	6/25/2008	227.69	15.92	211.77		<50	<0.5	<0.5	<0.5	<0.5	<0.5
R1	9/17/2008				no sami		shoe of casi				
											1
R1	12/17/2008	227.69			no samp		shoe of casi				1
₹1	3/31/2009	227.69	12.85	214.84		<50	<0.5	<0.5	<0.5	<0.5	<0.5
R1	9/8/2009	227.69	15.60	212.09		<50	<0.5	<0.5	<0.5	<0.5	<0.5
R1	3/24/2010	227.69	12.40	215.29		<50	<0.5	<0.5			
								₹0.5	\U. 3	\0.5	V0.5
R1	6/30/2010	227.69	14.03	213.66		no samples			1		1
R1	9/16/2010	227.69	14.56	213.13		<50	<0.5	<0.5		<0.5	
R1	4/6/2011	227.69	9.90	217.79		<50	<0.5	<0.5	<0.5	<0.5	<0.5

TABLE 1
GROUNDWATER ELEVATIONS AND CERTIFIED ANALYTICAL LABAORATAORY RESULTS FROM WATER SAMPLES
DESERT PETROLEUM, INC. SITE #793
4035 PARK BOULEVARD, OAKLAND, CALIFORNIA

		(All concentra (AMSL = Abo			լuy/∟, p	hn])					
ID#	DATE	WELL	DEPTH TO		free	TPH-G	BENZENE	TOLUENE	ETHYL-	XYLENES	MTBE
10#	SAMPLED	CASING	GROUND	WATER	phase	IFIFG	DLINZLINL	TOLULINL	BENZENE	ATLLINES	WITDL
	OAWII EED		WATER	ELEVATIO					DLINZLINL		
		(FEET AMSL)		(FEET AMS		(UG/L)	(UG/L)	(UG/L)	(UG/L)	(UG/L)	(UG/L)
(CALTEO	 RNIA PUBLIC E		1	(I LL I AIVIC	ft	(OG/L)	(1.5)	(150)	(300)	(1800)	(13)
R1	4/27/2011	227.69	13.90	213.79	- 11	no samples		(130)	(300)	(1000)	(13)
R1	5/12/2011	227.69	14.32	213.37		no samples					
R1	6/29/2011	227.69	14.52	213.17		no samples					
20	40/44/4000										
R2	12/14/1989	000.00	40.44	047.04		4.4000	====	40	470	190	400
R2	09/04/96 12/11/96	230.68	13.44 12.42	217.24		14000	7600	<10	170	30	<100
R2 R2	2/21/97	230.68 230.68	10.50	218.26 220.18		488 5700	300 2100	5	< 0.5		16
R2	5/28/97	230.68	13.10	217.58		36000	14000	63	260	220	<0.5
R2	9/2/1997	230.68		216.52		30000	12000	330	1000	790	47
R2	11/24/1997	230.68	14.71	215.97		41000		830	1500	4200	<0.5
R2	2/25/1998	230.68	7.39	223.29		800	400	<0.5	<0.5	15 < 1	<0.5
R2	7/8/1998	230.68	11.27	219.41		290	31	< 0.5			2
R2 R2	9/16/1998	230.68	13.73 11.67	216.95		6600 6100		24 36	<0.5 <0.5	35 21	<1 <0.5
	11/24/1998	230.68		219.01		-					<0.5
R2	2/23/1999 5/5/1999	230.68	7.55	223.13		1100		7		26 7	
R2		230.68	10.89	219.79		11000			36		-1
R2	8/26/1999	227.28	13.14	214.14		6700	940	33	190	240	<1
R2	11/10/1999	227.28	14.42	212.86	-	5100		160	1800	8100	<0.5
R2	2/9/2000	227.28	12.45	214.83		4700	1400	110	130	340 480	<0.5
R2	6/30/2000	227.28	12.94	214.34		7100	3200	110	300		<0.5
R2	8/8/2000	227.28	13.58	213.7		30000	13000	250	1000	2700	<0.5
R2	11/16/2000	227.28		212.95		44000		230	790	3600	<0.5
R2	3/8/2001	227.28	11.15	216.13		2300	640	8.6	61	170	<2
R2	5/31/2001	227.28	13.38	213.9		2200		12	72	100	<25
R2	12/18/2001	227.28	12.35	214.93		4900	2000	120	44	280	<5
R2	2/19/2002	227.28	11.32	215.96		2100	1200	<5	14	<5	<5
R2	5/7/2002	227.28	13.15	214.13		2500		7.5	170	26	<2.5
R2	8/6/2002	227.28	14.51	212.77		6300	1800	150	220	340	<5
R2	11/5/2002	227.28	15.46	211.82		11000	3000	140	57	620	<20
R2	12/12/2002	227.28	15.70	211.58							
R2	3/13/2003	227.28	12.96	214.32		580	200	1.2	5.4	3.8	<1
₹2	5/6/2003	227.28	11.14	216.14		70	25	<0.5	<0.5	1.3	<0.5
R2	8/13/2003	227.28	14.01	213.27		1800	340	8	49	12	<2
R2	11/20/2003	227.28	15.35	211.93		8000	1400	46	57	490	<5
R2	1/22/2004	227.28	12.10	215.18							
R2	3/30/2004	227.28	11.48	215.8		<50	3	<0.5	<0.5	<0.5	<0.5
R2	6/10/2004	227.28	13.95	213.33		77	7.7	<0.5	<0.5	<0.5	<0.5
₹2	9/28/2004	227.28	14.80	212.48		500	120	2	25	2.7	0.71
R2	12/8/2004	227.28	12.25	215.03		100	8.5	<0.5	<0.5		<0.5
R2	3/23/2005	227.28	7.82	219.46		57	8.4		<0.5		<0.5
R2	6/1/2005	227.28	12.14	215.14		85	5.2	<0.5	<0.5		<0.5
R2	9/21/2005	227.28	13.97	213.31		900	120	1.3	2.5		<0.5
R2	12/7/2005	227.28	14.51	212.77		150	8.4				<0.5
R2	3/28/2006	227.28	7.30	219.98		<50	7.7	<0.5	<0.5		<0.5
R2	6/21/2006	227.28	11.90	215.38		68	4.7	<0.5	<0.5	<0.5	<0.5
R2	9/13/2006	227.28	13.66	213.62		54	0.52	<0.5	<0.5		<0.5
R2	12/21/2006	227.28	14.43	212.85		<50	<0.5	<0.5	<0.5	<0.5	<0.5
R2	3/12/2007	227.28	12.37	214.91		210	63	<0.5	1.8	<0.5	<0.5
₹2	6/20/2007	227.28	14.08	213.2		1300	250	3.6	2.7	4.1	<0.5
₹2	9/26/2007	227.28	15.41	211.87		230	28	<0.5	<0.5	2.5	<0.5
₹2	12/18/2007	227.28	15.87	211.41		98	<0.5	<0.5	<0.5	2.5	<0.5
R2	3/12/2008		11.45	215.83		<50	0.59	<0.5	<0.5	<0.5	<0.5
R2	6/25/2008	227.28	14.98	212.3		79	11			<0.5	<0.5
R2	9/17/2008	227.28	16.03	211.25		87	1.8	<0.5	5.6	0.92	<0.5
R2	12/17/2008				no sam	ple water in	shoe of casi	ng, not repr	esentative		
R2	3/31/2009	227.28	11.42	215.86		<50				<0.5	<0.5
R2	9/8/2009			211.78		56					<0.5
R2	3/24/2010		11.10	216.18		140					
R2	6/30/2010	227.28	13.30	213.98		no samples					.5.0
R2	9/16/2010		14.28	213		54		<0.5	<0.5	<0.5	<0.5
R2	4/6/2011	227.28		218.13		170					
R2	4/27/2011	227.28		216.25		no samples		15.0		12.0	.5.0

TABLE 1
GROUNDWATER ELEVATIONS AND CERTIFIED ANALYTICAL LABAORATAORY RESULTS FROM WATER SAMPLES
DESERT PETROLEUM, INC. SITE #793
4035 PARK BOULEVARD, OAKLAND, CALIFORNIA

		(All concentra		•	լug/∟, p∣	hn])					
ID#	DATE	(AMSL = Abo	ve mean sea		free	TPH-G	BENZENE	TOLUENE	ETHYL-	XYLENES	MTBE
IU#	SAMPLED	CASING	GROUND	WATER		IPIT-G	DEINZEINE	TOLUEINE	BENZENE	ATLENES	IVITOE
	SAIVIPLED		WATER		phase				DEINZEINE		
		ELEVATION		ELEVATIO		(110/1)	(110/1)	(110/1)	(110/1)	(110/1)	(110/1)
		(FEET AMSL)		(FEET AMS		(UG/L)	(UG/L)	(UG/L)	(UG/L)	(UG/L)	(UG/L)
	NIA PUBLIC I				ft		(1.5)	(150)	(300)	(1800)	(13)
₹2	5/12/2011	227.28	11.90	215.38		no samples					
R2	6/29/2011	227.28	13.12	214.16		no samples					
₹3	12/14/1989										
R3	09/04/96	230.32	9.90	220.42		<50	<0.5	<0.5	<0.5	<2	<5
R3	12/11/96	230.32	8.18	222.14		<50	<0.5	<0.5	<0.5	<1	5
R3	2/21/97	230.32	6.76	223.56		340	35	59	8	54	<0.5
R3	5/28/97	230.32	9.98	220.34		<50	<0.5	<0.5	<0.5	<1	<0.5
R3	9/2/1997	230.32	10.86	219.46		<50	4	<0.5	<0.5	<1	<0.5
R3	11/24/1997	230.32	11.20		not eno		sample. No				
R3	2/25/1998	230.32	3.42	226.9		<50	<0.5	<0.5	<0.5	<1	<0.5
R3	7/8/1998	230.32	8.78	221.54		140	<0.5	<0.5	4	24	<1
R3	9/16/1998	230.32	10.38	219.94		<50	<0.5	<0.5	<0.5	<1	<1
R3	11/24/1998	230.32	11.12	219.2	not eno		sample. No		_		_
R3	2/23/1999	230.32	3.95	226.37		<50	<0.5	<0.5	<0.5	<1	<0.5
R3	5/5/1999	230.32	7.58	222.74		80	9	<0.5	<0.5	<1	6
R3	8/26/1999	227.25	10.76	216.49		<50	2	<0.5	<0.5	<1	1
R3	11/10/1999	227.25	11.09	216.16		140	3	4	1	11	<0.5
R3	2/9/2000	227.25	8.76	218.49		<50	2	<0.5	<0.5	<1	<0.5
R3	6/30/2000	227.25	9.67	217.58		<50	0.7	<0.5	1	1	<0.5
R3	8/8/2000	227.25	10.44	216.81		72	<0.5	<0.5	<0.5	<1	<0.5
R3	11/16/2000	227.25	10.26	216.99		110	4	1	<0.5	3	<0.5
R3	3/8/2001	227.25	6.54	220.71		<50	<0.5	<0.5	<0.5	<0.5	<0.5
R3	5/31/2001	227.25	10.01	217.24		<50	<0.5	<0.5	<0.5	<0.5	<0.5
R3	12/18/2001	227.25	6.79	220.46		<50	<0.5	<0.5	<0.5	<0.5	<0.5
R3	2/19/2002	227.25	7.86	219.39		<50	<0.5	<0.5	<0.5	<0.5	< 0.5
R3	5/7/2002	227.25	9.20	218.05		<50	<0.5	<0.5	<0.5	<0.5	<0.5
R3	8/6/2002	227.25	10.62	216.63		<50	<0.5	<0.5	<0.5	<0.5	< 0.5
R3	11/5/2002	227.25	11.07	216.18		<50	<0.5	<0.5	<0.5	<0.5	< 0.5
R3	12/12/2002	227.25	11.28	215.97							
R3	3/13/2003	227.25	8.69	218.56		<50	<0.5	<0.5	<0.5	<0.5	<0.5
R3	5/6/2003	227.25	8.02	219.23		<50	<0.5	<0.5	<0.5	<0.5	< 0.5
R3	8/13/2003	227.25	dry		DRY						
R3	11/20/2003	227.25	dry		DRY						
R3	1/22/2004	227.25	7.30	219.95							
R3	3/30/2004	227.25	7.85	219.4		<50	<0.5	<0.5	<0.5	<0.5	<0.5
R3	6/10/2004	227.25	10.30	216.95		<50	<0.5	<0.5	<0.5	<0.5	<0.5
R3	9/28/2004	227.25	dry		DRY						
R3	12/8/2004	227.25	9.00	218.25		<50	<0.5	<0.5	<0.5	<0.5	<0.5
R3	3/23/2005	227.25	4.90	222.35		<50	<0.5	<0.5	<0.5	<0.5	<0.5
R3	6/1/2005	227.25	8.60	218.65		<50	<0.5	<0.5	<0.5	<0.5	
R3	9/21/2005	227.25	10.80	216.45		<50	<0.5	<0.5	<0.5	<0.5	<0.5
R3	12/7/2005	227.25	11.12	216.13	no sam		shoe of casi				
R3	3/28/2006	227.25	3.72	223.53		<50	<0.5	<0.5	<0.5	<0.5	<0.5
R3	6/21/2006	227.25	8.82	218.43		<50	<0.5	<0.5	<0.5	<0.5	<0.5
R3	9/13/2006	227.25	10.52	216.73		<50	<0.5	<0.5	<0.5	<0.5	<0.5
R3	12/21/2006	227.25	9.97	217.28		<50	<0.5	<0.5	<0.5	<0.5	<0.5
R3	3/12/2007	227.25	7.45	219.8		<50	<0.5	<0.5	<0.5	<0.5	<0.5
R3	6/20/2007	227.25	10.43			<50	<0.5	<0.5	<0.5	<0.5	
R3	9/26/2007	227.25		2	no sam		shoe of casi		10.0	10.0	10.0
R3	12/18/2007	227.25					shoe of casi				
R3	3/12/2008	227.25	7.93	219.32	Juili	<50		<0.5	<0.5	<0.5	<0.5
R3	6/25/2008	227.25		216.38		<50		<0.5		<0.5	
R3	9/17/2008	227.25	10.07	_10.00	no sam		shoe of casi			٧٥.٥	٦٥.٥
R3	12/17/2008	227.25					shoe of casi				
R3	3/31/2009	227.25	7.27	219.98	Juil	<50		<0.5		<0.5	<0.5
R3	9/8/2009	227.25	10.95	216.3		<50	<0.5	<0.5	<0.5	<0.5	
	3/24/2010	227.25	7.22	220.03		<50 <50	<0.5	<0.5	<0.5	<0.5	
R3 R3	6/30/2010	227.25		217.3	-	no samples		<0.5	<0.5	<0.5	<0.5
			9.95					-0 F	-0 F	-n =	<0.5
R3	9/16/2010	227.25	10.95	216.3		<50	<0.5	<0.5	<0.5	<0.5	
R3	4/6/2011	227.25	5.50	221.75 219.55		<50 no samples	<0.5	<0.5	<0.5	<0.5	<0.5
R3	4/27/2011	227.25	7.70								

TABLE 1
GROUNDWATER ELEVATIONS AND CERTIFIED ANALYTICAL LABAORATAORY RESULTS FROM WATER SAMPLES
DESERT PETROLEUM, INC. SITE #793
4035 PARK BOULEVARD, OAKLAND, CALIFORNIA

		(All concentra (AMSL = Abo		•		• •/					
ID#	DATE	WELL	DEPTH TO		free	TPH-G	BENZENE	TOLUENE	ETHYL-	XYLENES	MTBE
	SAMPLED	CASING	GROUND	WATER	phase				BENZENE		
	J	ELEVATION	WATER	ELEVATIO	'						
		(FEET AMSL)		(FEET AMS		(UG/L)	(UG/L)	(UG/L)	(UG/L)	(UG/L)	(UG/L)
CAT.TEOE	 NIA PUBLIC I			(1 LL 1 7 11 11	ft	(00,2)	(1.5)	(150)	(300)	(1800)	(13)
				217.85	- 11			(130)	(300)	(1000)	(13)
R3	6/29/2011	227.25	9.40	217.85		no samples					
Γ1	12/14/1989										
Γ1	09/04/96										
Γ1	12/11/96										
Γ1	2/21/97										
T 1	5/28/97										
T 1	9/2/1997										
Γ1	11/24/1997										
 Г1	2/25/1998										
 Г1	7/8/1998										
г Г1	9/16/1998										
Γ1	11/24/1998										
T 1	2/23/1999										
Γ1	5/5/1999										
T1	8/26/1999	195.11	2.44	192.67		40000	7200	5000	950	8100	53
T 1	11/10/1999	195.11	2.23	192.88		46000	5600	3600	910	6500	<0.5
T 1	2/9/2000	195.11	2.22	192.89		35000	2900	5700	720	6600	<0.5
Γ1	6/30/2000	195.11	2.22	192.89		30000	3400	3200	950	4600	<5
 Г1	8/8/2000	195.11	2.73	192.38		8900	1600	760	260	870	</td
T 1	11/16/2000	195.11	2.72	192.39		4000	1300	92	80	290	<0.5
T1	3/8/2001	195.11	2.12	192.99		25000	4400	3400	770	3200	26
T 1	5/31/2001	195.11	2.12	192.99		8900	940	210	340	1500	<50
Γ1	12/18/2001	195.11	2.20	192.91		48000	3700	5500	1200	5300	24
Γ1	2/19/2002	195.11	1.96	193.15		64000	8600	6000	1700	6800	
T1	5/7/2002	195.11	2.22	192.89		41000	9200	910	2000	6200	62
T 1	8/6/2002	195.11	2.32	192.79		28000	5500	240	1300	2600	32
T 1	11/5/2002	195.11	2.52	192.59		11000	3000	65	660	610	18
T 1	12/12/2002	195.11	2.55	192.56							
T 1	3/13/2003	195.11	2.23	192.88		930	150	17	23	60	2.6
T 1	5/6/2003	195.11	2.37	192.74		6800	1000	230	310	820	10
 Г1	8/13/2003	195.11	2.41	192.7		9600	1500	110	440	910	10
T 1	11/20/2003	195.11	2.50	192.61		10000	1800	120	520	510	11
			2.50	192.01		10000	1800	120	520	510	
T1	1/22/2004	195.11				45000					
T 1	3/30/2004	195.11				15000	1800	660	610	2000	8.6
T 1	6/10/2004	195.11	2.40	192.71		5500	570	2	240	130	2.7
Τ1	9/28/2004	195.11	2.52	192.59		8700	2600	100	450	15	15
Γ1	12/8/2004	195.11	1.96	193.15		2900	820	32	14	47	6.9
Γ1	3/23/2005	195.11	car			2800	220	3	120	76	1.7
Γ1	6/1/2005	195.11	2.25	192.86		46000	14000	650	1900	2900	54
 Г1	9/21/2005	195.11	2.42	192.69		17000	4500	81	620	200	28
T 1	12/7/2005	195.11	2.26	192.85		18000	4000	480	780	1100	25
T 1	3/28/2006	195.11	car	102.00		27000	4400	1600	890	2700	20
<u>г. г. </u>			2.48	192.63		14000				680	19
	6/21/2006	195.11					5200	310	270		
Γ1	9/13/2006	195.11	2.43	192.68	-	12000	5100	88	230	320	22
Γ1	12/21/2006	195.11	2.28	192.83		18000	4600	620	850	2000	21
Γ1	3/12/2007	195.11	2.24	192.87		19000	4700	750	870	2300	16
Γ1	6/20/2007	195.11	2.47	192.64		12000	4300	130	170	250	18
Γ1	9/26/2007	195.11	2.52	192.59	<u> </u>	10000	4200	63	45	68	14
Γ1	12/18/2007	195.11	1.75	193.36		12000	3000	450	360	480	15
Γ1	3/12/2008		2.23	192.88		22000	6600	1200	960		
Г1	6/25/2008		2.55	192.56		13000	5200	160	300		18
Γ1	9/17/2008		3.12			8600	3400	47	29		
г Г1	12/17/2008		2.32			5600	1500	130	140		
Γ1	3/31/2009		2.32	192.79		24000	5800	830	1300		
Γ1	9/8/2009		2.90			7900	2700	57	50		
Γ1	3/24/2010		2.25	192.86		22000	5800	640	1200	2500	18
Γ1	6/30/2010	195.11				no access,	parked cars	3		L	
Γ1	9/16/2010	195.11	2.34	192.77		13000	5100		110	110	<15
г 1	4/6/2011	195.11	2.00	193.11		41000	12000	3000	1200	3300	
г1	4/27/2011	195.11	12.50	182.61		no samples					
T1	5/12/2011	195.11	12.50			no samples					
T 1	6/29/2011	195.11	8.08		-	3500	500	300	65	520	2.8

TABLE 1
GROUNDWATER ELEVATIONS AND CERTIFIED ANALYTICAL LABAORATAORY RESULTS FROM WATER SAMPLES
DESERT PETROLEUM, INC. SITE #793
4035 PARK BOULEVARD, OAKLAND, CALIFORNIA

		(All concentra (AMSL = Abo			[ug/L, pp	pb])					
ID#	DATE	WELL	DEPTH TO		free	TPH-G	BENZENE	TOLLIENE	ETHYL-	XYLENES	MTBE
10#	SAMPLED	CASING		WATER	phase	IFIFG	DLINZLINL	TOLULINL	BENZENE	ATLLINES	IVITOL
	OAWII EED		WATER	ELEVATION					DEINZEINE		
		(FEET AMSL)		(FEET AMS		(UG/L)	(UG/L)	(UG/L)	(UG/L)	(UG/L)	(UG/L)
(CALTFOR	 NIA PUBLIC H			(1 == 1 7 11 11	ft	(00,1)	(1.5)	(150)	(300)	(1800)	(13)
(011111 010						!	(210)	(150)	(500)	(1000)	(25)
T2	1/22/2004	195.3	2.54	192.76		see T1 for	sample result	's			
T2	3/30/2004	195.3	2.50	192.8			sample result				
T 2	6/10/2004	195.3	2.60	192.7			sample result				
T2	9/28/2004	195.3	car			see T1 for	sample result	ts			
T 2	12/8/2004	195.3	2.04	193.26		see T1 for	sample result	ts			
T2	3/23/2005	195.3	car				sample result				
T 2	6/1/2005	195.3	car				sample result				
T 2	9/21/2005	195.3	car				sample result				
T2	12/7/2005	195.3	car				sample result				
T2	3/28/2006	195.3	2.00	193.3			sample result				
T2 T2	6/21/2006	195.3 195.3	car				sample result sample result				
T2	9/13/2006 12/21/2006	195.3	car car				sample result				
T2	3/12/2007	195.3	car				sample result		1		
T2	6/20/2007	195.3	car				sample result				
T2	9/26/2007	195.3	car				sample result				
T 2	12/18/2007	195.3	car				sample result				
T 2	3/12/2008	195.3	car				sample result				
T 2	6/25/2008	195.3	car				sample result				
T2	9/17/2008	195.3	car			see T1 for	sample result	ts			
T 2	12/17/2008	195.3	car				sample result				
T 2	3/31/2009	195.3	car				sample result				
T 2	9/8/2009	195.3	car				sample result				
T2	3/24/2010	195.3	car			see T1 for	sample result	is			
T2	6/30/2010	195.3	car			T4 (
T2 T2	9/16/2010 4/27/2011	195.3 195.3	car 11.00	184.3			sample result sample result				
T2	5/12/2011	195.3	10.98	184.32			sample result				
T2	6/29/2011	195.3	8.18	187.12			sample result				
-	0,20,2011	.00.0	0.10	101112		000 11101	l local				
Т3	1/22/2004	202.38				see T1 for	sample result	ts			
Т3	6/10/2004	202.38	9.80	192.58		see T1 for	sample result	ts			
T3	9/28/2004	202.38	9.90	192.48		see T1 for	sample result	ts			
Т3	12/8/2004	202.38	9.24	193.14			sample result				
Т3	3/23/2005	202.38	car				sample result				
T3	6/1/2005	202.38	car				sample result				
T3	9/21/2005	202.38	car				sample result				
T3	12/7/2005	202.38	car				sample result				
T3 T3	3/28/2006 6/21/2006	202.38 202.38	car				sample result				
T3	9/13/2006	202.38	car				sample result			 	
T3	12/21/2006	202.38	car				sample result				
T3	3/12/2007	202.38	car				sample result				
Т3	6/20/2007	202.38	car				sample result				
Т3	9/26/2007	202.38	car				sample result				
Т3	12/18/2007	202.38	car				sample result				
T 3	3/12/2008	202.38	car				sample result				
T3	6/25/2008	202.38	car				sample result				
T3	9/17/2008	202.38	car				sample result				
T3	12/17/2008	202.38	car				sample result		1	-	
T3 T3	3/31/2009 9/8/2009	202.38 202.38	car car				sample result			 	
T3	3/24/2010	202.38	car				sample result				
T3	6/30/2010	202.38	car			300 11 101	Carripio resul				
T3	9/16/2010	202.38	car			see T1 for	sample result	s			
T3	4/27/2011	202.38	car				sample result				
T3	5/12/2011	202.38	11.30	191.08			sample result				
Т3	6/29/2011	202.38	11.20	191.18		see T1 for	sample result	ts			
	-							-			
T4	1/22/2004	197.48	4.70	192.78			sample result				
T4	3/30/2004	197.48	4.66	192.82			sample result				
T4	6/10/2004	197.48	4.76	192.72		see T1 for	sample result	ts	1		

TABLE 1 GROUNDWATER ELEVATIONS AND CERTIFIED ANALYTICAL LABAORATAORY RESULTS FROM WATER SAMPLES DESERT PETROLEUM, INC. SITE #793 4035 PARK BOULEVARD, OAKLAND, CALIFORNIA

		(All concentra			[ug/L, pp	ob])					
		(AMSL = Abo			r	,		,			,
ID#	DATE	WELL	DEPTH TO		free	TPH-G	BENZENE	TOLUENE	ETHYL-	XYLENES	MTBE
	SAMPLED	CASING	GROUND	WATER	phase				BENZENE		
		ELEVATION		ELEVATIO							
	ļ	(FEET AMSL)		(FEET AMS	. 1	(UG/L)	(UG/L)	(UG/L)	(UG/L)	(UG/L)	(UG/L)
	RNIA PUBLIC I				ft		(1.5)	(150)	(300)	(1800)	(13)
T4	9/28/2004		4.86				sample resul				
T4	12/8/2004	197.48	4.21	193.27			sample resul				
T4	3/23/2005	197.48	4.35	193.13			sample resul				
T4	6/1/2005	197.48	car				sample resul				
T4	9/21/2005		car				sample resul				
T4	12/7/2005		car				sample resul				
T4	3/28/2006	197.48	car				sample resul				
T4	6/21/2006		car				sample resul				
T4	9/13/2006		car				sample resul				
T4	12/21/2006	197.48	car				sample resul				
T4	3/12/2007	197.48	car				sample resul				
T4	6/20/2007	197.48	car				sample resul				
T4	9/26/2007	197.48	car				sample resul				
T4	12/18/2007	197.48	car				sample resul				
T4	3/12/2008	197.48	car				sample resul				
T4	6/25/2008	197.48	car				sample resul				
T4	9/17/2008		car				sample resul				
T4	12/17/2008	197.48	car				sample resul				
T4	3/31/2009	197.48	car				sample resul				
T4	9/8/2009	197.48	car				sample resul				
T4	3/24/2010		car			see T1 for	sample resul	ts			
T4	6/30/2010	197.48	car								
T4	9/16/2010	197.48	car				sample resul				
T4	4/27/2011	197.48	car				sample resul				
T4	5/12/2011	197.48	car				sample resul				
T4	6/29/2011	197.48	car			see T1 for	sample resul	ts			
LF 1	1/22/2004	226.59	29.12	197.47							
LF 1	3/30/2004	226.59	26.45	200.14		<50		<0.5			
LF 1	6/10/2004	226.59	27.57	199.02		<50		<0.5			
LF 1	9/28/2004	226.59	28.72	197.87		<50	<0.5	<0.5	<0.5	<0.5	<0.5
LF 1	12/8/2004	226.59	car								
_F 1	3/23/2005	226.59	car						-		
LF 1	6/1/2005	226.59	car								
LF 1	9/21/2005	226.59	car	400.00							
_F 1	12/7/2005	226.59	26.67	199.92		<50		<0.5			
_F 1	3/28/2006		25.25	201.34		<50		<0.5			
_F 1	6/21/2006	226.59	23.05	203.54		<50		<0.5			
_F 1	9/13/2006	226.59	29.23	197.36		<50		<0.5			
_F 1	12/21/2006	226.59	32.12	194.47		<50		<0.5			
_F 1	3/12/2007	226.59	31.47	195.12		<50		<0.5			
_F 1	6/20/2007	226.59	32.72	193.87		<50		<0.5			
_F 1	9/26/2007	226.59	31.82	194.77		<50	<0.5	<0.5	<0.5	<0.5	<0.5
_F 1	12/18/2007	226.59			car						
_F 1	3/12/2008		32.06	194.53		<50		<0.5	<0.5	<0.5	<0.5
F 1	6/25/2008	226.59			well :	is no lon	ger there				

BELOW LABORATORY DETECTION LIMITS ND TOTAL PETROLEUM HYDROCARBONS AS GASOLINE

MTBE results confirmed by EPA Method 8260 (GC/MS)

LAB REPORT HAD RS-6 AND RS-7 MISLABELED, RESAMPLE ON 7/30/98 CONFIRMED.

WELL CASING ELEVATION SURVEY 8-27-99, WADE HAMMOND No.6163,BENCH MARK CITY OF OAKLAND #2814

SAMPLES ANALYZED USING EPA METHOD 8260B TPH-G

TABLE 2
GROUNDWATER ELEVATIONS AND ELECTRON ACCEPTOR RESULTS FROM WATER SAMPLES
DESERT PETROLEUM, INC. SITE #793
4035 PARK BOULEVARD, OAKLAND, CALIFORNIA

		(All concentra	tions in parts	s per million [mg/	L, ppm] unless o	therwise not	ed)									
		(AMSL = Abo	ve mean sea	a level)												
					FIELD MEASU	REMENTS					CERTIFIED LABO	ORATORY R	ESULTS DI	SSOLVED IN WA		
ID#	DATE	WELL	DEPTH TO	GROUND	DISSOLVED	SULFATE	NITRATE	FERROUS	TEMP-	pН	TOTAL	CARBON	METHANE	AEROBIC	ORTHO-	AMMONIA
	SAMPLED	CASING	GROUND	WATER	OXYGEN			IRON	ERATURE		PETROLEUM	DI OXIDE		HYDROCARBON	PHOSPHATE	as
		ELEVATION	WATER	ELEVATION	O2	SO4	NO3	FE2			HYDROCARBONS	CO2	CH4	DEGRADING	PO4	NITROGEN
		(FEET AMSL)	(FEET)	(FEET AMSL)							GASOLINE			BACTERIA		N
					(MG/L)	(MG/L)	(MG/L)	(MG/L)	(F)		(MG/L)	(MG/L)	(MG/L)	CFU/ML	(MG/L)	(MG/L)
MW-1	8/26/1999	229.57	11.41	218.16	4.9	35	0	0.25	75.4	6.55	< 0.05					
	9/2/1999	229.57	11.65	217.92					72.9	8.16		0.13	<0.00001	10	<1	<0.5
	3/8/2001	229.57	12.30	217.27	4.9				67.6	7.33	< 0.05					
	########	229.57	13.74	215.83	4.4	61	7.6	0	67.1	7.63	< 0.05					
											Ţ.				-	-
RS-2	8/26/1999				0.7	46	2.7	0.65	80.9	6.97	0.2					
	9/2/1999	227.39		215.39								nm	nm	nm	nm	nm
	#########	227.39	6.99	220.4	4.6	>77	11.4	0.07	67.6	7.75	< 0.05					
RS-5	8/26/1999	227.61	16.06	211.55	0.7	31	1.3	0.92	71.7	7.08	35					
	9/2/1999	227.61	16.26	211.35					68.4	7.15		0.16	0.00021	3000	<1	<0.5
	3/8/2001	227.61	27.72	199.89	3.1				59.7	7.46	11					
	########	227.61	15.61	212	1.4	37	8.2	>3.3	66.6	6.83	12			<u></u>	<u></u>	
					T	T						1				1
RS-6	8/26/1999	227.22	13.72	213.5	1.2	76	0.3	>3.3	77.8	6.66	0.69					
	9/2/1999	227.22	14.14	213.08					69	6.69		0.36	<0.00001	400	<1	<0.5
	########	227.22	10.88	216.34	4.3	>77	0	0	66.7	6.84	0.056					
												I		I	I	1
RS-7	8/26/1999	195.99			0.3	>77	0.8	1.27	73.4	6.99	15					
	9/2/1999	195.99		191.85								nm	nm	nm	nm	nm
	########	195.99	4.81	191.18	2.5	1	6	0.87	68.1	6.82	2.7	ļ	L		<u> </u>	L
RS-8	8/26/1999	214.67	7.25	207.42	2.6	0	0	0.54	69.2	6.7	160			I	Ī	1
K9-0	9/2/1999	214.67	7.25	207.42	2.0	U	U	0.54	71.7	5.74	100	0.058	0.000018	6600	<1	<0.5
	3/8/2001	214.67	9.40	207.29	2.2				63.3	6.97	10	0.056	0.000018	6600	<1	<0.5
	########	214.67	7.14	207.53	4.2	49	9.2	0.08	67.3	6.98	0.23			ľ	ı	1
	***************************************	214.67	1.14	207.53	4.2	49	9.2	0.00	01.3	0.98	0.23			J	l	I
RS-9	8/26/1999	195.63	7.46	188.17	2.1	7	0	0.59	73.5	6.95	17					1
110-9	9/2/1999	195.63		188.02	2.1	,	U	0.05	70.9	6.98	- 17	0.25	0.0021	10000	<1	<0.5
	3/8/2001	195.63		190.7	8.1				62.7	6.89	<0.05	0.23	0.0021	10000		VO. 5
	########	195.63	4.81	190.82	WATER TO CL	OLIDA TIGI	-T GREV		68.3	6.8	0.21			ľ	i	
	***************************************	195.05	4.01	190.02	WAILK TO CL	LOUD I, LIGI	II GILLI		00.5	0.0	0.21	l	l	l	l	I

TABLE 2
GROUNDWATER ELEVATIONS AND ELECTRON ACCEPTOR RESULTS FROM WATER SAMPLES
DESERT PETROLEUM, INC. SITE #793
4035 PARK BOULEVARD, OAKLAND, CALIFORNIA

		(All concentra	ations in parts	s per million [mg	/L, ppm] unless o	therwise not	ed)			-						
		(AMSL = Abo	ve mean sea	a level)												
					FIELD MEASU	REMENTS					CERTIFIED LABO	DRATORY F	ESULTS DI	SSOLVED IN WA	TER	
ID#	DATE	WELL	DEPTH TO	GROUND	DISSOLVED	SULFATE	NITRATE	FERROUS	TEMP-	рН	TOTAL	CARBON	METHANE	AEROBIC	ORTHO-	AMMONIA
	SAMPLED	CASING	GROUND	WATER	OXYGEN			IRON	ERATURE		PETROLEUM	DI OXIDE		HYDROCARBON	PHOSPHATE	as
		ELEVATION	WATER	ELEVATION	O2	SO4	NO3	FE2			HYDROCARBONS	CO2	CH4	DEGRADING	PO4	NITROGEN
		(FEET AMSL)	(FEET)	(FEET AMSL)							GASOLINE			BACTERIA		N
					(MG/L)	(MG/L)	(MG/L)	(MG/L)	(F)		(MG/L)	(MG/L)	(MG/L)	CFU/ML	(MG/L)	(MG/L)
RS-10	8/26/1999			204.7	4.2	nm	nm	nm	70.9	8.03	5.1					
-	9/2/1999	208.46	3.96	204.5					73.3	7.24		0.1	0.000037	8800	<1	<0.5
	3/8/2001	208.46	2.82	205.64	3.5				61.5	6.16	0.053					
	########	208.46	2.10	206.36	4.3	46	4.1	0	66.9	6.54	< 0.05					
	1	•				,					-				•	
R1	8/26/1999			213.72	0.4	9	0	>3.3	70.6	6.38	6.5					
	9/2/1999			213.51								nm	nm	nm	nm	nm
	########	227.69	9.90	217.79	5.2	14	4.2	0	66.4	7.24	<0.05]
	T				1							1	1		1	1
R2	8/26/1999				0.4	>77	0.8	0.3	72.7	6.65	6.7					
	9/2/1999			214.05								nm	nm	nm	nm	nm
	########	227.28	12.35	214.93	2.8	>77	1.3	0.07	66.5	6.69	4.9					J
D0	0/00/4000	200.00	40.70	040.50	0.5			0.05	7-	0.05	2.05					1
R3	8/26/1999 9/2/1999			219.56	2.5	>77	0.7	0.05	75	6.95	<0.05					
	########			219.45		>77	0.0	0	67.1	0.04	0.05	nm	nm	nm	nm	nm
	***************************************	230.32	6.79	223.53	5.5	>//	6.2	U	07.1	6.91	<0.05					<u>J</u>
T 1	8/26/1999	195.11	2.44	192.67	0.8	32	0.5	0.03	75.3	7.29	40					1
	9/2/1999	195.11	2.20	192.91	0.0	32	0.0	0.03	78.1	7.57		0.11	0.00019	1300	<1	<0.5
	3/8/2001	195.11	2.18	192.93	3.1				70.1	1.51	25	0.11	0.00013	1300		V0.0
	########	195.11	2.20	192.91	2.8	0	4.3	0.6	66.3	6.52	48					1
			0	.02.01		· ·		0.0	00.0	0.02				Ē		J.
Т2	8/26/1999	195.3	CAR		nm	nm	nm	nm	nm	nm	NA					
	9/2/1999	195.3	CAR									nm	nm	nm	nm	nm
		Į.								ı	Į.				I.	
Т3	8/26/1999	202.38	CAR		nm	nm	nm	nm	nm	nm	NA					
-	9/2/1999	202.38	CAR									nm	nm	nm	nm	nm
T 4	8/26/1999	197.48			nm	nm	nm	nm	nm	nm	NA					
	9/2/1999	197.48	CAR									nm	nm	nm	nm	nm
		ı									T		I		ı	т
LF-1	8/26/1999	226.59	CAR		nm	nm	nm	nm	nm	nm	NA					

TABLE 2
GROUNDWATER ELEVATIONS AND ELECTRON ACCEPTOR RESULTS FROM WATER SAMPLES
DESERT PETROLEUM, INC. SITE #793
4035 PARK BOULEVARD, OAKLAND, CALIFORNIA

		(All concentra (AMSL = Abo			ng/L	., ppm] unless o	therwise not	ed)									
						FIELD MEASU	REMENTS					CERTIFIED LABO	DRATORY R	ESULTS DIS	SSOLVED IN WA	ΓER	
ID#	DATE	WELL	DEPTH TO	GROUND		DISSOLVED	SULFATE	NITRATE	FERROUS	TEMP-	рΗ	TOTAL	CARBON	METHANE	AEROBIC	ORTHO-	AMMONIA
	SAMPLED	CASING	GROUND	WATER		OXYGEN			IRON	ERATURE		PETROLEUM	DI OXIDE		HYDROCARBON	PHOSPHATE	as
		ELEVATION	WATER	ELEVATION		O2	SO4	NO3	FE2			HYDROCARBONS	CO2	CH4	DEGRADING	PO4	NITROGEN
		(FEET AMSL)	(FEET)	(FEET AMSL)								GASOLINE			BACTERIA		N
			,			(MG/L)	(MG/L)	(MG/L)	(MG/L)	(F)		(MG/L)	(MG/L)	(MG/L)	CFU/ML	(MG/L)	(MG/L)
	9/2/1999	226.59	CAR							nm	nm		nm	nm	nm	nm	nm

NA NOT ANALYZED MG/L milligrams per liter (ppm)
nm NOT MEASURED F f degrees Fahrenheit < below laboratory lower detection limits.
CAR PARKED OVER WELL, NO ACCESS CFU/ML colony forming units per milliliter AMSL ABOVE MEAN SEA LEVEL

TABLE 3
WASTEWATER DISCHARGE PERMIT # 5043550 1
FORMER DP #793
4035 PARK BLVD., OAKLAND, CALIFORNIA

		METER	NEW		GALLONS	ACCUMULATIVE	AVERAGE	EPA METHO	D 0200B			
SOURCE ID		READING	METER		DISCHARGED	GALLONS	DISCHARGE	BENZENE	TOLUENE	ETHYL-	XYLENES	MtBE
		IN GALLONS	IN GALLONS		BETWEEN	DISCHARGED	PER MINUTE			BENZENE		
		#35635668	#47083426		VISITS		IN GALLONS	ug/L	ug/L	ug/L	ug/L	ug/L
F1 (PSP No. 1)	5/5/2010			591248	3238	1703149	0.32	remove pump	for cleaning/i	nspection		
F1 (PSP No. 1)	6/10/2010			591248	0	1703149	0.00	re-install pum	p, restart disc	harge		
F1 (PSP No. 1)	6/18/2010			598282	7034	1710183	0.61					
F1 (PSP No. 1)	6/23/2010			602657	4375	1714558	0.61	suspend sew	er discharage	6/30/10		
F1 (PSP No. 1)	6/30/2010			602671.4	14	1714573	0.00	<0.5	<0.5	<0.5	<0.5	
				94921.4	total gallons discha	arged (December 2	9, 2009 - June 30	, 2010)				_
New Permit	issued Decem	ber 2010										
F1 (PSP No. 1)	4/6/2011			602719	48	1714620	0.00	RESTART SY	YSTEM			
F1 (PSP No. 1)	4/10/2011			615841	13122	1727742	2.28	<0.5	<0.5	<0.5	<0.5	
F1 (PSP No. 1)	4/13/2011			615945	104	1727846	0.02					
F1 (PSP No. 1)	4/20/2011			631617	15672	1743518	1.55					
F1 (PSP No. 1)	4/27/2011			648398	16781	1760299	1.66					
						45726.6	total gallons disch	arged (April 2	011)			
F1 (PSP No. 1)	5/4/2011			662264	13866	1774165	1.38					
F1 (PSP No. 1)	5/12/2011			676118	13854	1788019	1.20					
F1 (PSP No. 1)	5/19/2011			683368	7250	1795269	0.72					
F1 (PSP No. 1)	5/26/2011			696545	13177	1808446	1.31					
						48147	total gallons disch	arged (May 20	011)			
								_				
F1 (PSP No. 1)	6/8/2011			714280	17735		0.95					
F1 (PSP No. 1)	6/22/2011			734506	20226	1846407	1.00					
F1 (PSP No. 1)	6/29/2011			743573	9067	1855474	0.90					

47028 total gallons discharged (June 2011)

93873.6 total gallons discharged (December 2010 - May 2011)

< BELOW LABORATORY LOWER DETECTION LIMITS

ug/L micrograms per liter (parts per billion)

WATER DISCHARGED TO SEWER IS FROM PUMPING OF WELL T1, WELL RS5, RAIN WATER COLLECTED IN CONTAINMENT BERM AND PURGED WATER FROM 1/4LY SAMPLING.

TABLE 4
CARBON INFLUENT (TPHg removed)

Desert Petroleum DP 793 4035 Park Blvd., Oakland, CA

Date	Time	Meter	Gallons	Gallons	Cumulitive	Method 82	160						
		Reading	Discharged	pumped	Gallons	TPHg	TPHg	TPHg	Benzene	Toluene	Ethyl-	Xylenes	MtBE
		_	Between	other	pumped	_	REMOVED	accumulative			benzene		
			Readings	sources		mg/L	gallons	gallons	ug/L	ug/L	ug/L	ug/L	ug/L
11/16/2000	12.00	1137441	_		0	23	0.00	0.00	430	2300	1100	4800	<0.5
3/8/2001	12.00	1158270	20829	9455	11374	11	0.47	0.47	360	260	140	1500	2.6
5/31/2001	12.00	1198878.6	40608.6	6016	45966.6	7.5	0.50	0.97	26	11	38	470	<5
7/19/2001	12.00	1231804.3	32925.7	8581	70311.3	12	0.43	1.40	610	1200	100	1500	<5
3/21/2002	12.00	1235760.0	3955.7	484	73783	22	0.09	1.49	460	1700	680	4000	<5
5/7/2002	12.00	1283903.1	48143.1	132	121794.1	0.7	0.73	2.22	170	10	19	67	5.2
8/6/2002	12.00	1340694.7	56791.6	0	178585.7	0.05	0.03	2.25	<0.5	<0.5	<0.5	<0.5	<0.5
11/5/2002	12.00	1392931.0	52236.3	0	230822	12	0.42	2.67	150	360	21	890	<2
3/13/2003	12.00	1477211.2	84280.2	5818	309284.2	0.24	0.69	3.35	5.5	1.9	2.3	9.6	1.4
8/13/2003	12.00	1585901.5	108690.3	8569	409405.5	0.31	0.04	3.39	1.4	<0.5	1	2.9	<0.5
11/20/2003	12.00	1644688.6	58787.1	4065	464127.6	17	0.68	4.07	150	720	240	1800	0.072
3/30/2004	12.00	1722614.0	77925.4	3555	538498	4	1.09	5.16	370	59	13	380	2.6
6/10/2004	12.00	1774349.0	51735	3054	587179	120	4.28	9.44	7	0.88	1.3	4.3	1.3
9/28/2004	12.00	1791275.2	16926.2	3671	600434.2	2.6	1.38	10.82	110	89	75	56	<0.5
12/8/2004	12.00	1826103.7	34828.5	150	635112.7	0.05	0.06	10.89	<0.5	<0.5	<0.5	<0.5	15
3/23/2005	12.00	1903025.7	76922	848	711186.7	7.4	0.38	11.27	890	280	180	940	5.1
6/7/2005	12.00	1962946.5	59920.8	0	771107.5	3.5	0.44	11.70	380	85	59	360	3
9/21/2005	12.00	2027697.0	64750.5	200	835658	0.79	0.19	11.89	34	4.7	0.86	99	<0.5
12/26/2005	12.00	2076346.0	48649	0	884307	2.2	0.10	11.99	65	30	24	200	1.3
3/22/2006	12.00	2145170.0	68824	0	953131	5	0.33	12.32	370	130	70	550	2.4
6/21/2006	12.00	2182331.0	37161	154	990292	0.99	0.15	12.46	42	6.5	2.4	110	<0.5
9/7/2006	12.00	2198734.0	16403	0	1006695	0.24	0.01	12.48	11	3.2	1.2	11	0.085
12/28/2006	12.00	2240156.7	41422.7	0	1048117.7	4.8	0.14	12.62	140	120	130	440	0.078
3/29/2007	12.00	2286519.5	46362.8	0	1094480.5	4.3	0.28	12.90	160	130	110	600	1.5
6/20/2007	12.00	2340026.5	53507	51	1147987.5	0.16	0.16	13.06	7.5	3	2.2	13	0.058
9/26/2007	12.00	2390013.5	49987	63	1197974.5	2.3	0.22	13.28	80	57	19	350	0.059
12/18/2007	12.00	2412728.5	22715	13	1220689.5	0.57	0.01	13.29	15	6.8	7.8	42	<0.5
3/12/2008	12.00	2424303.0	11574.5	0	1232264	4.6	0.05	13.34	330	110	98	440	1.9
6/25/2008	12.00	2488868.5	64565.5	85	1296829.5	0.074	0.03	13.37	3.7	<0.5	0.05	2	0.7
9/5/2008	12.00	2524336.5	35468	0	1332297.5	0.28	0.12	13.48	4.4	1.5	0.55	18	<0.5
12/17/2008	12.00	2560523.5	36187	0	1368484.5	0.45	0.01	13.50	2.3	1.2	1.8	13	<0.5
3/31/2009	12.00	2606106.5	45583	51	1414067.5	0.8	0.03	13.53	120	14	2	54	2.7
9/8/2009	12.00	2662647.5	56541	24	1470608.5	1.1	0.06	13.59	6.3	1	3.9	24	1.4
3/24/2010	12.00	2768886.5	106239	55	1576847.5	1.7	0.18	13.77	200	29	10	110	2.6
6/30/2010	12.00	2808417.9	39531.4	0	1616378.9		0.04	13.80	6.3	1.1	<0.5	19	<0.5
9/16/2010	12.00	2808417.9	0	0	1616378.9	8.4	0.00	13.80	110	31	180	640	<0.5
·	New me	ter for RS5				•							

New meter for RS5

 52122813.0

 3/30/2011
 1.0
 1616378.9
 13.80

TABLE 4
CARBON INFLUENT (TPHg removed)

Desert Petroleum DP 793 4035 Park Blvd., Oakland, CA

Date	Time	Meter	Gallons	Gallons	Cumulitive	Method 82	:60						
		Reading	Discharged	pumped	Gallons	TPHg	TPHg	TPHg	Benzene	Toluene	Ethyl-	Xylenes	MtBE
			Between	other	pumped		REMOVED	accumulative			benzene		
			Readings	sources		mg/L	gallons	gallons	ug/L	ug/L	ug/L	ug/L	ug/L
4/6/2011		4.8	3.8		1616382.7	4.8	0.00	13.80	100	31	200	370	<0.9
6/29/2011		70928.5	70923.7		1687306.4	1.6	0.08	13.88	99	55	11	130	1.3
	New me	eter for T1/T2			gallons pump								
		52122836.0			T1/T2								
3/30/2011		1.0			0								
4/6/2011		4.8	3.8		3.8	41	0.00	0.00	12000	3000	1200	3300	30
6/29/2011		71396.5	71391.7		71395.5	3.5	0.17	0.17	500	300	65	520	2.8

< LESS THAN LABORATORY LOWER DETECTION LIMITS

				, -	IND IIID, ONE						
SAMPLE	SAMPLE	C DATE	DEPTH I	EPA METH	OD 8020						
ID	BY	SAMPLED	SAMPLED	TPHg	BENZENE	TOLUENE	ETHYL-	XYLENES	MTBE	TOC	TBA
			BELOW				BENZENE				
			SURFACE	mg/Kg	mg/Kg	mg/Kg	mg/Kg	mg/Kg	mg/Kg	mg/Kg	mg/Kg
			IN FEET								
		SOIL BORIN	IGS/MONIT	OR WELLS	INSTALLATIO	ONS BY RSI					
DO 1	lno:	40/44/4000					T	1			٦.
RS-1	RSI	12/11/1989	5	16	na	na	na	na			4
RS-1	RSI	12/11/1989	10	33	na	na	na	na			_
RS-1	RSI	12/11/1989	15	<1	na	na	na	na		-	4
RS-1	RSI	12/11/1989	20	<1	<0.003	0.008	<0.003	<0.003			4
RS-1	RSI	12/11/1989	25	10	0.056	0.12	0.041	0.13		-	4
RS-1	RSI	12/11/1989	30	<1	<0.003	0.012	<0.003	<0.003			
RS-2	RSI	12/11/1989	5	<1	20	20	20	20		т —	٦ .
RS-2	RSI	12/11/1989	10	11	na	na	na	na		+	-
RS-2	RSI	12/11/1989	15	<1	na	na	na	na		+	-
RS-2	RSI	12/11/1989	20	<1	na <0.003	na 0.017	na <0.003	na <0.003		+	-
110-2	IVOI	12/11/1909	20	NI.	<0.003	0.017	<0.003	<0.003			_
RS-3	RSI	12/11/1989	5	<1	< 0.003	0.043	< 0.003	0.008			٦ .
RS-3	RSI	12/11/1989	10	<1	<0.003	0.043	<0.003	<0.003		+	1
1.0-5	NOI	12/11/1509	10	×1	\U.UUJ	0.02	\U.UU3	~0.003			_
RS-4	RSI	12/12/1989	5	50	0.78	3.4	0.74	4.1		T	7
RS-4	RSI	12/12/1989	10	8	0.75	0.94	0.17	0.92		+	1
··· ·		,, 1000	.0		J.20	0.04	Ų.11	U.U.			_
RS-5	RSI	12/12/1989	5	<1	na	na	na	na		Т	1
RS-5	RSI	12/12/1989	10	<1	na	na	na	na			-
RS-5	RSI	12/12/1989	15	<1	na	na	na	na		+	1
RS-5	RSI	12/12/1989	20	530	1.5	8.4	3.9	22		+	-
RS-5	RSI	12/12/1989	25	4	0.7	0.42	0.58	0.26		+	-
RS-5	RSI	12/12/1989	30	1600	na	na	na	na		+	-
RS-5	RSI	12/12/1989	35	<1	na	na	na	na		+	1
RS-5	RSI	12/12/1989	40	1	0.036	0.069	0.009	0.043			-
				-				0.0.10			_
RS-6	RSI	12/13/1989	5	<1	na	na	na	na			7
RS-6	RSI	12/13/1989	10	<1	na	na	na	na			7
RS-6	RSI	12/13/1989	15	<1	na	na	na	na			1
RS-6	RSI	12/13/1989	20	<1	0.017	0.007	< 0.003	0.015			1
RS-6	RSI	12/13/1989	25	<1	0.009	0.011	< 0.003	< 0.003			1
RS-6	RSI	12/13/1989	30	<1	na	na	na	na			7
RS-6	RSI	12/13/1989	35	<1	0.005	0.007	< 0.003	0.006			1
											_
RS-7(SB-1)	RSI	12/14/1989	STOCKPI	130	0.46	3.6	1	7.6]
RS-7(SB-2)	RSI	12/14/1989	STOCKPI	370	1.1	13	4.4	29]
•											
		SOIL BORIN	IGS ALONG	SEWER L	ATERAL						
											٦.
DPO-SS1	WWC	7/24/1990	3.5	<1	<0.005	<0.005	<0.005	<0.005			4
DPO-SS1	WWC	7/24/1990	5	<1	0.005	<0.005	<0.005	0.011			J
DBO SB4	WWC	9/24/4000	F	200	2.5	17	0.4	47			٦ .
DPO-SB1	VV VV C	8/21/1990	5	390	2.5	17	9.4	47			L
DPO-SB2	WWC	8/21/1990	FI	44	0.24	1.4	0.02	11		Т	٦ .
	_		5 10	230	0.31	1.4	0.92	4.4		+	-1
DPO-SB2 DPO-SB2	WWC	8/21/1990 8/21/1990	10 15	230 <1	3.5 0.052	21 0.13	5 0.019	43 0.099		+	4
DD0 000		0/04/4000								+	-
DPO-SB2	wwc	8/21/1990	20	<1	0.03	0.033	0.0076	0.03		<u> </u>	_
DPO-SB3	WWC	9/19/1990	15	<1	< 0.005	< 0.005	< 0.005	0.0073		T	7
0 000		5, 15, 1550	.0		10.000	-0.000	-0.000	5.5070			_
		SOIL BORIN	IGS AT 400:	3 AND 4006	BRIGHTON A	AVENUE					
SB-A	LF	9/8/1993	5	<0.2	< 0.005	< 0.005	< 0.005	< 0.005		T	7
SB-A	LF	9/8/1993	15	<0.2	< 0.005	<0.005	<0.005	<0.005		1	7
					•		•			-	-
SB-B	LF	9/8/1993	5	<0.2	<0.005	<0.005	<0.005	<0.005		T	7
	LF LF	9/8/1993 9/8/1993	5 12.5	<0.2 400	<0.005 1.7	<0.005 17	<0.005 8.2	<0.005 44			7

LF-1 LF 9/9/1993 6 <0.2 <0.005 <0.005 <0.005 <0.005

				, -	, -						
SAMPLE	SAMPLE			EPA METHO		TOLLIENE	ET. 0.4	\0.4 E\1E0		T 00	
D	BY	SAMPLED	SAMPLEI BELOW	TPHg	BENZENE	TOLUENE	ETHYL- BENZENE	XYLENES	MTBE	TOC	ТВ
			SURFACE IN FEET	mg/Kg	mg/Kg	mg/Kg	mg/Kg	mg/Kg	mg/Kg	mg/Kg	mg
F-1	LF	9/9/1993	15.5	<0.2	< 0.005	< 0.005	< 0.005	< 0.005			7
										,2	_
		UST AND PI	PING REM	OVAL DOCU	JMENTATION	SAMPLING					
REGULAR LEAI	DED STEEL	UST									_
T1A	WEGE	6/23/1994	14	2	0.022	0.075	0.03	0.16			4
T1B	WEGE	6/23/1994	14	<1	0.027	0.028	0.006	0.026			J
JNLEADED STI	EEL UST										
T2A	WEGE	6/23/1994	14	<1	0.022	0.027	0.005	0.022		T	٦ .
Г2В	WEGE	6/23/1994	14	<1	0.017	0.025	0.005	0.02			
JNLEADED FIB T3A	WEGE	0ST 6/23/1994	14	-1	0.013	0.012	<0.005	<0.015			7
T3B	WEGE	6/23/1994	14	<1 <1	0.013	0.012	<0.005	<0.015			-
.05	WEGE	0/20/1004		<u> </u>	0.010	0.011	40.000	40.010			
WASTE OIL US	_										_
NO-1	WEGE	6/23/1994	7.5	3	0.063	0.34	0.048	0.23			J
PRODUCT DISF	DENSING 9	YSTEM									
PL-1	WEGE	6/23/1994	2.5	<1	0.01	<0.005	<0.005	0.02		T	7
PL-2	WEGE	6/23/1994	2.5	<1	0.01	0.031	0.0059	0.032		t	1
											-
SWA -13 SWB-6	WEGE	8/8/1995 8/8/1995	13 6	3 <1	0.005 <0.005	0.009 <0.005	0.046 <0.005	0.36 <0.005			1
SWC-13	WEGE	8/8/1995	13	3	<0.005	<0.005	<0.005	0.022		1	-
SWD-6	WEGE	8/8/1995	6	<1	< 0.005	<0.005	<0.005	< 0.005		t	1
SWE-11.5	WEGE	8/8/1995	11.5	<1	< 0.005	< 0.005	< 0.005	< 0.005			
-14	WEGE	8/8/1995	14	3	0.12	0.24	0.053	0.29			
G-17	WEGE	8/8/1995	17	6	0.16	0.31	0.11	0.68			
H-SW-BOT-16	WEGE	8/10/1995	16	1000	3.6	31	14	77			_
I-SW BUILD 8	WEGE	8/10/1995	8	2000	4.5	35	18	130			4
J-BOT WEST K-SW WEST 8	WEGE	8/11/1995 8/11/1995	13 8	<1 <1	<0.005 <0.005	<0.005 <0.005	<0.005 <0.005	<0.005 0.005		<u> </u>	-
K-3W WLSI O	WLGL	0/11/1993	0	<u> </u>	<0.003	<0.005	<0.003	0.003			
SIDEWALLS AN	ND BASE O	F EXCAVATION	N SOUTH	OF PUMP IS	SLANDS AND	DISPENSER	RAREAS				_
PI-1	WEGE	8/14/1995	12	<1	<0.005	<0.005	<0.005	<0.005			4
PI-2	WEGE	8/14/1995	7	<1	0.011	<0.005	0.005	0.03		 	-
인-3 인-4	WEGE WEGE	8/14/1995 8/14/1995	8 6	<1 <1	<0.005 <0.005	<0.005 <0.005	<0.005 <0.005	<0.005 <0.005		 	1
1-4	WLGE	0/14/1993	υ	<u> </u>	<0.005	<0.003	<0.003	<0.003			
HYDRAULIC HO	DIST AREAS	S									_
SLP-7	WEGE	8/16/1995	7	na							1
SLP-14.5	WEGE	8/16/1995	14.5	1200	8.8	25	18	92			
NPL-7	WEGE	8/16/1995	7	na						<u> </u>	J
WASTE OIL US	т										
Γ1-17	WEGE	8/31/1995	17	940	2.1	3.3	7.9	33			1
EXPLORATORY	PIT WEST	OF BUILDIN	G								_
Γ2-11.5	WEGE	8/31/1995	11.5	<1	<0.005	<0.005	<0.005	< 0.005			1
Γ2-17.5	WEGE	8/31/1995	17.5	4	0.05	0.07	0.062	0.31			J
		BORING FO	R MONITOI	R WELL MW	V1, REPLACE	D RS-1 WHI	CH WAS OVE	R-FXCAV/ATI	FD		
MW1-5	WEGE	9/5/1995	5	<1	0.005	0.005	< 0.005	0.015		T T	1
MW1-10	WEGE	9/5/1995	10	<1	<0.005	<0.005	<0.005	<0.005		t	1
MW1-15	WEGE	9/5/1995	15	<1	<0.005	<0.005	<0.005	<0.005			1
MW1-20	WEGE	9/5/1995	20	<1	<0.005	<0.005	<0.005	<0.005			1
	·	0514/55 : :					· · · · ·		· <u> </u>	-	-
114.5	IMEGE	SEWER LAT				.0.005	.0.005	.0.005			٠
3H1-5	WEGE	5/1/1996	5	<0.2	<0.005	<0.005	<0.005	<0.005]	J

					KLAND, CAL						
SAMPLE	SAMPLE	DATE	DEPTH	EPA METHO	DD 8020						
ID	BY		SAMPLED			TOLUENE	ETHYL-	XYLENES	MTBE	TOC	TBA
			BELOW	Ü			BENZENE				
			SURFACE	mg/Kg	mg/Kg	mg/Kg	mg/Kg	mg/Kg	mg/Kg	mg/Kg	mg/Kg
			IN FEET								
BH1-10	WEGE	5/1/1996	10	31	<0.005	0.16	0.22	0.71		390	
BH2-5.5	WEGE	5/2/1996	5.5	<0.2	<0.005	<0.005	<0.005	<0.005		2400	ľ
БП2-3.3	WEGE	5/2/1996	5.5	<0.2	<0.003	<0.005	<0.005	<0.005		2400	
BH3-5	WEGE	5/2/1996	5	<0.2	< 0.005	< 0.005	< 0.005	< 0.005			ì
BH3-8.5	WEGE	5/2/1996	8.5	<0.2	<0.005	<0.005	<0.005	< 0.005			
BH3-10.5	WEGE	5/2/1996	10.5	<0.2	0.09	< 0.005	< 0.005	0.021		340	
	1										l
BH4-6.5	WEGE	5/2/1996	6.5	<0.2	< 0.005	< 0.005	< 0.005	< 0.005			Ĭ
BH4-8.5	WEGE	5/2/1996	8.5	<0.2	< 0.005	< 0.005	< 0.005	< 0.005		460	
	-				•		•				
BH5-5	WEGE	5/2/1996	5	<0.2	< 0.005	< 0.005	< 0.005	< 0.005			
BH5-6.5	WEGE	5/2/1996	6.5	<0.2	< 0.005	< 0.005	< 0.005	< 0.005		5700	
AUGER 1	WEGE	1/17/1997	0.9	0.5	<0.005	0.017	<0.005	<0.01	0.14		
AUGER 2	WEGE	1/17/1997	7	0.68	0.024	0.032	0.009	0.024	0.07		
AUGER 3	WEGE	1/17/1997	4.5	<0.5	<0.005	0.017	<0.005	<0.01	0.085		
		ADDITIONA	L MONITO	R WELLS AL	ONG SEWER	RLATERAL					
D00.40	WE	0/0/:		4							Y
RS8-10	WEGE	8/2/1999	10	160	0.49	0.79	2.6	6.2	<0.005		
D00 0	IWE OF	0/0/4000	_	0.5	0.005	0.005	0.005	0.04	0.005		Y
RS9-6	WEGE	8/3/1999	6	<0.5	<0.005	<0.005	<0.005	<0.01	<0.005		
RS9-10	WEGE	8/3/1999	10	67	0.41	2	0.87	4.9	<0.005		J
DC40.C	WEGE	0/5/4000		.O. F	0.005	-0.005	-0.005	-0.04	-0.005		i .
RS10-6		8/5/1999	6	< 0.5	0.005	<0.005	<0.005	<0.01	<0.005		
RS10-9.5	WEGE	8/5/1999	9.5	870	11	62	21	120	<0.005		
		RECEPTOR	TRENCH	DOCUMENT	ATION SAMP	LES					
TDENOU A 45	WEOE	0/4/4000	45	0.5	0.070	0.044	0.000	0.045	0.005		ì
TRENCH-A-15	WEGE	8/4/1999	15	< 0.5	0.072	0.011	0.008	0.015	< 0.005		
TDENOULD 40								40	0.005		
TRENCH-B-10	WEGE	8/4/1999	10	140	2	4	2.4	10	<0.005		
TRENCH-C-14	WEGE WEGE	8/4/1999 8/4/1999	10 14	140 <0.5	2 0.009	4 0.017	0.005	0.031	<0.005		
TRENCH-C-14 TRENCH-D-10.5	WEGE WEGE WEGE	8/4/1999 8/4/1999 8/5/1999	10 14 10.5	140 <0.5 <0.5	2 0.009 <0.005	4 0.017 0.006	0.005 < 0.005	0.031 0.017	<0.005 <0.005		
TRENCH-C-14 TRENCH-D-10.5 TRENCH-E-5	WEGE WEGE WEGE	8/4/1999 8/4/1999 8/5/1999 8/5/1999	10 14 10.5 5	140 <0.5 <0.5 4000	2 0.009 <0.005 17	4 0.017 0.006 260	0.005 <0.005 110	0.031 0.017 580	<0.005 <0.005 <0.005		
TRENCH-C-14 TRENCH-D-10.5 TRENCH-E-5 TRENCH-F-10.5	WEGE WEGE WEGE WEGE	8/4/1999 8/4/1999 8/5/1999 8/5/1999 8/5/1999	10 14 10.5 5 10.5	140 <0.5 <0.5 4000 <0.5	2 0.009 <0.005 17 0.064	4 0.017 0.006 260 0.015	0.005 <0.005 110 0.01	0.031 0.017 580 0.046	<0.005 <0.005 <0.005 <0.005		
TRENCH-C-14 TRENCH-D-10.5 TRENCH-E-5 TRENCH-F-10.5 TRENCH-G-7	WEGE WEGE WEGE WEGE WEGE WEGE	8/4/1999 8/4/1999 8/5/1999 8/5/1999 8/5/1999 8/6/1999	10 14 10.5 5 10.5 7	140 <0.5 <0.5 4000 <0.5 1100	2 0.009 <0.005 17 0.064 1.4	4 0.017 0.006 260 0.015 70	0.005 <0.005 110 0.01 34	0.031 0.017 580 0.046 180	<0.005 <0.005 <0.005 <0.005 4.5		
TRENCH-C-14 TRENCH-D-10.5 TRENCH-E-5 TRENCH-F-10.5 TRENCH-G-7 TRENCH-H-10.5	WEGE WEGE WEGE WEGE WEGE WEGE WEGE WEGE	8/4/1999 8/4/1999 8/5/1999 8/5/1999 8/5/1999 8/6/1999	10 14 10.5 5 10.5 7 10.5	140 <0.5 <0.5 4000 <0.5 1100 <0.5	2 0.009 <0.005 17 0.064 1.4 <0.005	4 0.017 0.006 260 0.015 70 <0.005	0.005 <0.005 110 0.01 34 <0.005	0.031 0.017 580 0.046 180 0.018	<0.005 <0.005 <0.005 <0.005 4.5 <0.005		
TRENCH-C-14 TRENCH-D-10.5 TRENCH-E-5 TRENCH-F-10.5 TRENCH-G-7 TRENCH-H-10.5 TRENCH-H-10.5	WEGE WEGE WEGE WEGE WEGE WEGE WEGE WEGE	8/4/1999 8/4/1999 8/5/1999 8/5/1999 8/5/1999 8/6/1999 8/6/1999	10 14 10.5 5 10.5 7 10.5 5	140 <0.5 <0.5 4000 <0.5 1100 <0.5 <0.5	2 0.009 <0.005 17 0.064 1.4 <0.005 <0.005	4 0.017 0.006 260 0.015 70 <0.005 <0.005	0.005 <0.005 110 0.01 34 <0.005 <0.005	0.031 0.017 580 0.046 180 0.018 <0.01	<0.005 <0.005 <0.005 <0.005 4.5 <0.005 <0.005		
TRENCH-C-14 TRENCH-D-10.5 TRENCH-E-5 TRENCH-F-10.5 TRENCH-G-7 TRENCH-H-10.5 TRENCH-I-5 TRENCH-I-5	WEGE WEGE WEGE WEGE WEGE WEGE WEGE WEGE	8/4/1999 8/4/1999 8/5/1999 8/5/1999 8/5/1999 8/6/1999 8/6/1999 8/6/1999	10 14 10.5 5 10.5 7 10.5 5	140 <0.5 <0.5 4000 <0.5 1100 <0.5 <0.5 <0.5	2 0.009 <0.005 17 0.064 1.4 <0.005 <0.005	4 0.017 0.006 260 0.015 70 <0.005 <0.005	0.005 <0.005 110 0.01 34 <0.005 <0.005	0.031 0.017 580 0.046 180 0.018 <0.01	<0.005 <0.005 <0.005 <0.005 4.5 <0.005 <0.005 <0.005		
TRENCH-C-14 TRENCH-D-10.5 TRENCH-E-5 TRENCH-F-10.5 TRENCH-G-7 TRENCH-H-10.5 TRENCH-H-5 TRENCH-I-5 TRENCH-J-10 TRENCH-J-10	WEGE WEGE WEGE WEGE WEGE WEGE WEGE WEGE	8/4/1999 8/4/1999 8/5/1999 8/5/1999 8/5/1999 8/6/1999 8/6/1999 8/6/1999 8/6/1999	10 14 10.5 5 10.5 7 10.5 5 10 12.5	140 <0.5 <0.5 4000 <0.5 1100 <0.5 <0.5 <0.5 <0.5	2 0.009 <0.005 17 0.064 1.4 <0.005 <0.005 0.021 <0.005	4 0.017 0.006 260 0.015 70 <0.005 <0.005 0.079 <0.005	0.005 <0.005 110 0.01 34 <0.005 <0.005 0.011 <0.005	0.031 0.017 580 0.046 180 0.018 <0.01 0.057 <0.01	<0.005 <0.005 <0.005 <0.005 <0.005 4.5 <0.005 <0.005 <0.005 <0.005 <0.005		
TRENCH-C-14 TRENCH-D-10.5 TRENCH-E-5 TRENCH-F-10.5 TRENCH-G-7 TRENCH-H-10.5 TRENCH-I-5 TRENCH-I-5 TRENCH-J-10 TRENCH-K-12.5 TRENCH-K-12.5	WEGE WEGE WEGE WEGE WEGE WEGE WEGE WEGE	8/4/1999 8/4/1999 8/5/1999 8/5/1999 8/5/1999 8/6/1999 8/6/1999 8/6/1999 8/9/1999 8/9/1999	10 14 10.5 5 10.5 7 10.5 5 10 12.5	140 <0.5 <0.5 4000 <0.5 1100 <0.5 <0.5 <0.5 <0.5 <0.5	2 0.009 <0.005 17 0.064 1.4 <0.005 <0.005 0.021 <0.005 <0.005	4 0.017 0.006 260 0.015 70 <0.005 <0.005 0.079 <0.005	0.005 <0.005 110 0.01 34 <0.005 <0.005 0.011 <0.005 <0.005	0.031 0.017 580 0.046 180 0.018 <0.01 0.057 <0.01	<0.005 <0.005 <0.005 <0.005 <0.005 <0.005 <0.005 <0.005 <0.005 <0.005		
TRENCH-C-14 TRENCH-D-10.5 TRENCH-E-5 TRENCH-G-7 TRENCH-G-7 TRENCH-H-10.5 TRENCH-I-5 TRENCH-J-10 TRENCH-L-12.5 TRENCH-L-10 TRENCH-L-10 TRENCH-L-10	WEGE WEGE WEGE WEGE WEGE WEGE WEGE WEGE	8/4/1999 8/4/1999 8/5/1999 8/5/1999 8/6/1999 8/6/1999 8/6/1999 8/6/1999 8/9/1999 8/9/1999 8/12/1999	10 14 10.5 5 10.5 7 10.5 5 10 12.5 10 6	140 <0.5 <0.5 4000 <0.5 1100 <0.5 <0.5 <0.5 <0.5 <0.5 <0.5 <0.5	2 0.009 <0.005 17 0.064 1.4 <0.005 <0.005 0.021 <0.005 <0.005 <0.005	4 0.017 0.006 260 0.015 70 <0.005 <0.005 <0.005 <0.005 <0.005	0.005 <0.005 110 0.01 34 <0.005 <0.005 0.011 <0.005 <0.005 <0.005	0.031 0.017 580 0.046 180 0.018 <0.01 0.057 <0.01 <0.01 <0.01	<0.005 <0.005 <0.005 <0.005 <0.005 4.5 <0.005 <0.005 <0.005 <0.005 <0.005 <0.005		
TRENCH-C-14 TRENCH-D-10.5 TRENCH-E-5 TRENCH-F-10.5 TRENCH-G-7 TRENCH-H-10.5 TRENCH-I-5 TRENCH-I-5 TRENCH-I-5 TRENCH-I-10 TRENCH-L-10 TRENCH-M-6 TRENCH-M-6	WEGE WEGE WEGE WEGE WEGE WEGE WEGE WEGE	8/4/1999 8/4/1999 8/5/1999 8/5/1999 8/5/1999 8/6/1999 8/6/1999 8/6/1999 8/9/1999 8/9/1999 8/12/1999	10 14 10.5 5 10.5 7 10.5 5 10 12.5 10 6 8	140 <0.5 <0.5 4000 <0.5 1100 <0.5 <0.5 <0.5 <0.5 <0.5 <0.5 <0.5 <0.5	2 0.009 <0.005 17 0.064 1.4 <0.005 <0.005 0.021 <0.005 <0.005 <0.005 0.005	4 0.017 0.006 260 0.015 70 <0.005 <0.005 0.079 <0.005 <0.005 0.005	0.005 <0.005 110 0.01 34 <0.005 <0.005 0.011 <0.005 <0.005 <0.005	0.031 0.017 580 0.046 180 0.018 <0.01 0.057 <0.01 <0.01 <0.01	<0.005 <0.005 <0.005 <0.005 <0.005 4.5 <0.005 <0.005 <0.005 <0.005 <0.005 <0.005 <0.005 <0.005 <0.005		
TRENCH-C-14 TRENCH-D-10.5 TRENCH-E-5 TRENCH-E-5 TRENCH-G-7 TRENCH-H-10.5 TRENCH-I-5 TRENCH-I-5 TRENCH-I-5 TRENCH-I-0 TRENCH-L-10 TRENCH-L-10 TRENCH-L-10 TRENCH-L-10	WEGE WEGE WEGE WEGE WEGE WEGE WEGE WEGE	8/4/1999 8/4/1999 8/5/1999 8/5/1999 8/5/1999 8/6/1999 8/6/1999 8/6/1999 8/9/1999 8/9/1999 8/12/1999 8/12/1999	10 14 10.5 5 10.5 7 10.5 5 10 12.5 10 6 8	140 <0.5 <0.5 4000 <0.5 1100 <0.5 <0.5 <0.5 <0.5 <0.5 <0.5 <0.5 <0.5 <0.5	2 0.009 <0.005 17 0.064 1.4 <0.005 <0.005 0.021 <0.005 <0.005 0.005 0.012	4 0.017 0.006 260 0.015 70 <0.005 <0.005 0.079 <0.005 <0.005 <0.005 <0.005 <0.005 <0.005	0.005 <0.005 110 0.01 34 <0.005 <0.005 0.011 <0.005 <0.005 <0.005 <0.005 <0.005	0.031 0.017 580 0.046 180 0.018 <0.01 0.057 <0.01 <0.01 <0.01 0.012	<0.005 <0.005 <0.005 <0.005 <0.005 4.5 <0.005 <0.005 <0.005 <0.005 <0.005 <0.005 <0.005 <0.005		
TRENCH-C-14 TRENCH-D-10.5 TRENCH-E-5 TRENCH-F-10.5 TRENCH-G-7 TRENCH-H-10.5 TRENCH-I-5 TRENCH-I-5 TRENCH-I-5 TRENCH-I-10 TRENCH-L-10 TRENCH-M-6 TRENCH-M-6	WEGE WEGE WEGE WEGE WEGE WEGE WEGE WEGE	8/4/1999 8/4/1999 8/5/1999 8/5/1999 8/5/1999 8/6/1999 8/6/1999 8/6/1999 8/9/1999 8/9/1999 8/12/1999	10 14 10.5 5 10.5 7 10.5 5 10 12.5 10 6 8	140 <0.5 <0.5 4000 <0.5 1100 <0.5 <0.5 <0.5 <0.5 <0.5 <0.5 <0.5 <0.5	2 0.009 <0.005 17 0.064 1.4 <0.005 <0.005 0.021 <0.005 <0.005 <0.005 0.005	4 0.017 0.006 260 0.015 70 <0.005 <0.005 0.079 <0.005 <0.005 0.005	0.005 <0.005 110 0.01 34 <0.005 <0.005 0.011 <0.005 <0.005 <0.005	0.031 0.017 580 0.046 180 0.018 <0.01 0.057 <0.01 <0.01 <0.01	<0.005 <0.005 <0.005 <0.005 <0.005 4.5 <0.005 <0.005 <0.005 <0.005 <0.005 <0.005 <0.005 <0.005 <0.005		
TRENCH-C-14 TRENCH-D-10.5 TRENCH-E-5 TRENCH-F-10.5 TRENCH-G-7 TRENCH-H-10.5 TRENCH-I-5 TRENCH-I-5 TRENCH-I-5 TRENCH-I-10 TRENCH-L-10 TRENCH-L-10 TRENCH-N-8 TRENCH-N-8	WEGE WEGE WEGE WEGE WEGE WEGE WEGE WEGE	8/4/1999 8/4/1999 8/5/1999 8/5/1999 8/5/1999 8/6/1999 8/6/1999 8/6/1999 8/9/1999 8/9/1999 8/12/1999 8/12/1999	10 14 10.5 5 10.5 7 10.5 5 10 12.5 10 6 8 10 6	140 <0.5 <0.5 <0.5 1100 <0.5 <0.5 <0.5 <0.5 <0.5 <0.5 <0.5 <0.5 <0.5 <0.5 <0.5 <0.5 <0.5 <0.5	2 0.009 <0.005 17 0.064 1.4 <0.005 <0.005 0.021 <0.005 <0.005 0.005 0.012	4 0.017 0.006 260 0.015 70 <0.005 <0.005 0.079 <0.005 <0.005 <0.005 <0.005 <0.005 <0.005	0.005 <0.005 110 0.01 34 <0.005 <0.005 0.011 <0.005 <0.005 <0.005 <0.005 <0.005	0.031 0.017 580 0.046 180 0.018 <0.01 0.057 <0.01 <0.01 <0.01 0.012	<0.005 <0.005 <0.005 <0.005 <0.005 4.5 <0.005 <0.005 <0.005 <0.005 <0.005 <0.005 <0.005 <0.005		
TRENCH-C-14 TRENCH-D-10.5 TRENCH-E-5 TRENCH-G-7 TRENCH-G-7 TRENCH-H-10.5 TRENCH-I-5 TRENCH-I-5 TRENCH-L-10 TRENCH-L-10 TRENCH-K-12.5 TRENCH-L-10 TRENCH-M-6 TRENCH-N-8 TRENCH-N-8 TRENCH-O-10 TRENCH-P-6	WEGE WEGE WEGE WEGE WEGE WEGE WEGE WEGE	8/4/1999 8/4/1999 8/5/1999 8/5/1999 8/6/1999 8/6/1999 8/6/1999 8/6/1999 8/9/1999 8/12/1999 8/12/1999 8/12/1999	10 14 10.5 5 10.5 7 10.5 5 10 12.5 10 6 8 10 6	140 <0.5 <0.5 <0.5 1100 <0.5 <0.5 <0.5 <0.5 <0.5 <0.5 <0.5 <0.5 <0.5 <0.5 <0.5 <0.5 <0.5 <0.5	2 0.009 <0.005 17 0.064 1.4 <0.005 <0.005 0.021 <0.005 <0.005 0.005 0.012	4 0.017 0.006 260 0.015 70 <0.005 <0.005 0.079 <0.005 <0.005 <0.005 <0.005 <0.005 <0.005	0.005 <0.005 110 0.01 34 <0.005 <0.005 0.011 <0.005 <0.005 <0.005 <0.005 <0.005	0.031 0.017 580 0.046 180 0.018 <0.01 0.057 <0.01 <0.01 <0.01 0.012	<0.005 <0.005 <0.005 <0.005 <0.005 4.5 <0.005 <0.005 <0.005 <0.005 <0.005 <0.005 <0.005 <0.005		
TRENCH-C-14 TRENCH-D-10.5 TRENCH-E-5 TRENCH-E-5 TRENCH-G-7 TRENCH-H-10.5 TRENCH-H-10.5 TRENCH-I-5 TRENCH-I-5 TRENCH-I-10 TRENCH-L-10 TRENCH-L-10 TRENCH-N-8 TRENCH-N-8 TRENCH-O-10 TRENCH-P-6 CORE HOLE 1	WEGE WEGE WEGE WEGE WEGE WEGE WEGE WEGE	8/4/1999 8/4/1999 8/5/1999 8/5/1999 8/5/1999 8/6/1999 8/6/1999 8/6/1999 8/9/1999 8/12/1999 8/12/1999 8/12/1999 8/12/1999	10 14 10.5 5 10.5 7 10.5 5 10 12.5 10 6 8 10 6 S DECEMBE	140 <0.5 <0.5 <40.0 <0.5 1100 <0.5 <0.5 <0.5 <0.5 <0.5 <0.5 <0.5 <0	2 0.009 <0.005 17 0.064 1.4 <0.005 <0.005 <0.005 <0.005 <0.005 0.001 0.001 0.001 0.001	4 0.017 0.006 260 0.015 70 <0.005 <0.005 <0.005 <0.005 <0.005 <0.005 <0.005 <0.005 <0.005 <0.005	0.005 <0.005 110 0.01 34 <0.005 <0.005 0.011 <0.005 <0.005 <0.005 <0.005 <0.005 <0.005	0.031 0.017 580 0.046 180 0.018 <0.01 0.057 <0.01 <0.01 <0.01 <0.01 <0.01 <0.01 <0.01	<0.005 <0.005 <0.005 <0.005 <0.005 <0.005 <0.005 <0.005 <0.005 <0.005 <0.005 <0.005 <0.005 <0.005 <0.005 <0.005 <0.005		
TRENCH-C-14 TRENCH-D-10.5 TRENCH-D-10.5 TRENCH-F-10.5 TRENCH-F-10.5 TRENCH-G-7 TRENCH-H-10.5 TRENCH-J-10 TRENCH-J-10 TRENCH-J-10 TRENCH-L-10 TRENCH-L-10 TRENCH-M-6 TRENCH-N-8 TRENCH-O-10 TRENCH-O-10 TRENCH-P-6	WEGE WEGE WEGE WEGE WEGE WEGE WEGE WEGE	8/4/1999 8/4/1999 8/5/1999 8/5/1999 8/6/1999 8/6/1999 8/6/1999 8/6/1999 8/9/1999 8/12/1999 8/12/1999 8/12/1999 8/12/1999	10 14 10.5 5 10.5 7 10.5 5 10 12.5 10 6 8 10 6	140 <0.5 <0.5 4000 <0.5 1100 <0.5 1100 <0.5 <0.5 <0.5 <0.5 <0.5 <0.5 <0.5 <0	2 0.009 <0.005 17 0.064 1.4 <0.005 0.021 <0.005 <0.005 <0.005 0.012 0.011 0.045	4 0.017 0.006 260 0.015 70 <0.005 <0.005 0.005 <0.005 <0.005 <0.005 <0.005 <0.005 <0.005 <0.005 <0.005 <0.005	0.005 <0.005 110 0.01 34 <0.005 <0.005 <0.005 <0.005 <0.005 <0.005 <0.005 <0.005	0.031 0.017 580 0.046 180 0.018 <0.01 0.057 <0.01 <0.01 <0.01 <0.01 <0.01 <0.01 <0.01 <0.01 <0.01 <0.01	<0.005 <0.005 <0.005 <0.005 <0.005 <0.005 <0.005 <0.005 <0.005 <0.005 <0.005 <0.005 <0.005 <0.005 <0.005 <0.005 <0.005 <0.005 <0.005 <0.005		
TRENCH-C-14 TRENCH-D-10.5 TRENCH-D-10.5 TRENCH-F-10.5 TRENCH-F-10.5 TRENCH-H-10.5 TRENCH-H-10.5 TRENCH-J-10 TRENCH-J-10 TRENCH-L-10 TRENCH-L-10 TRENCH-M-6 TRENCH-M-6 TRENCH-M-6 TRENCH-O-10 TRENCH-O-10 TRENCH-D-10	WEGE WEGE WEGE WEGE WEGE WEGE WEGE WEGE	8/4/1999 8/4/1999 8/5/1999 8/5/1999 8/6/1999 8/6/1999 8/6/1999 8/9/1999 8/12/1999 8/12/1999 8/12/1999 8/12/1999 8/12/1999	10 14 10.5 5 10.5 7 10.5 5 10 12.5 10 6 8 10 6 8 10 6 S DECEME	140 <0.5 <0.5 <1000 <0.5 1100 <0.5 <0.5 <0.5 <0.5 <0.5 <0.5 <0.5 <0	2 0.009 <0.005 17 0.064 1.4 <0.005 <0.005 0.021 <0.005 <0.005 <0.005 0.012 0.011 0.045	4 0.017 0.006 260 0.015 70 <0.005 <0.005 <0.005 <0.005 <0.005 <0.005 <0.005 <0.005 <0.005 <0.005 <0.005 <0.005 <0.005	0.005 <0.005 110 0.01 34 <0.005 <0.005 <0.005 <0.005 <0.005 <0.005 <0.005 <0.005 <0.005 <0.005 <0.005 <0.005 <0.005 <0.005	0.031 0.017 580 0.046 180 0.018 <0.01 0.057 <0.01 <0.01 <0.01 <0.01 <0.01 <0.01 <0.01 <0.01 <0.01 <0.01 <0.01 <0.01	<0.005 <0.005 <0.005 <0.005 <0.005 <0.005 <0.005 <0.005 <0.005 <0.005 <0.005 <0.005 <0.005 <0.005 <0.005 <0.005 <0.005 <0.005 <0.005 <0.005 <0.005 <0.005 <0.005		
TRENCH-C-14 TRENCH-D-10.5 TRENCH-E-10.5 TRENCH-F-10.5 TRENCH-G-7 TRENCH-H-10.5 TRENCH-H-10.5 TRENCH-J-10 TRENCH-L-10 TRENCH-L-10 TRENCH-L-10 TRENCH-L-10 TRENCH-C-10 TRENCH-G-10 TRENCH-D-10	WEGE WEGE WEGE WEGE WEGE WEGE WEGE WEGE	8/4/1999 8/4/1999 8/5/1999 8/5/1999 8/6/1999 8/6/1999 8/6/1999 8/6/1999 8/9/1999 8/12/1999 8/12/1999 8/12/1999 8/12/1999 8/12/1999 8/12/1999 8/12/1999	10 14 10.5 5 5 10.5 7 10.5 5 10 12.5 10 6 8 10 6 8 10 6	140 <0.5 <0.5 <0.5 <10.5 <0.5 1100 <0.5 <0.5 <0.5 <0.5 <0.5 <0.5 <0.5 <0	2 0.009 <0.005 17 0.064 1.4 <0.005 <0.005 <0.005 <0.005 <0.005 0.012 0.011 0.045	4 0.017 0.006 260 0.015 70 <0.005 <0.005 <0.005 <0.005 <0.005 <0.005 <0.005 <0.005 <0.005 <0.005 <0.005 <0.005	0.005 <0.005 110 0.01 34 <0.005 <0.005 <0.005 <0.005 <0.005 <0.005 <0.005 <0.005 <0.005 <0.005 <0.005 <0.005 <0.005 <0.005 <0.005 <0.005	0.031 0.017 580 0.046 180 0.018 <0.01 0.057 <0.01 <0.01 <0.01 <0.01 <0.01 <0.01 <0.01 <0.01 <0.01 <0.01 <0.01 <0.01	<0.005 <0.005 <0.005 <0.005 <0.005 <0.005 <0.005 <0.005 <0.005 <0.005 <0.005 <0.005 <0.005 <0.005 <0.005 <0.005 <0.005 <0.005 <0.005 <0.005 <0.005 <0.005 <0.005 <0.005		
TRENCH-C-14 TRENCH-D-10.5 TRENCH-E-5 TRENCH-F-10.5 TRENCH-G-7 TRENCH-H-10.5 TRENCH-H-10.5 TRENCH-L-10 TRENCH-L-10 TRENCH-L-10 TRENCH-L-10 TRENCH-M-6 TRENCH-N-8 TRENCH-N-8 TRENCH-O-10 TRENCH-P-6 CORE HOLE 1 C1-8/8.25 C1-12/12.25 C1-23.75/24	WEGE WEGE WEGE WEGE WEGE WEGE WEGE WEGE	8/4/1999 8/4/1999 8/5/1999 8/5/1999 8/5/1999 8/6/1999 8/6/1999 8/6/1999 8/9/1999 8/12/1999 8/12/1999 8/12/1999 8/12/1999 8/12/1999 12/9/2004 12/9/2004	10 14 10.5 5 10.5 7 10.5 5 10 12.5 10 6 8 10 6 S DECEME 8.25 12.25 20.25	140 <0.5 <0.5 <40.0 <0.5 1100 <0.5 <0.5 <0.5 <0.5 <0.5 <0.5 <0.5 <0	2 0.009 <0.005 17 0.064 1.4 <0.005 <0.005 <0.005 <0.005 <0.005 0.012 0.011 0.045	4 0.017 0.006 260 0.015 70 <0.005 <0.005 <0.005 <0.005 <0.005 <0.005 <0.005 <0.005 <0.005 <0.005 <0.005 <0.005 <0.005 <0.005 <0.005 <0.005 <0.005	0.005 <0.005 110 0.01 34 <0.005 <0.005 <0.005 <0.005 <0.005 <0.005 <0.005 <0.005 <0.005 <0.005 <0.005 <0.005 <0.005 <0.005 <0.005 <0.005 <0.005 <0.005	0.031 0.017 580 0.046 180 0.018 <0.01 0.057 <0.01 <0.01 <0.01 <0.01 <0.01 <0.01 <0.01 <0.01 <0.01 <0.01 <0.01 <0.01 <0.01 <0.01 <0.01 <0.01 <0.01 <0.01 <0.01 <0.01 <0.01 <0.01 <0.01 <0.01 <0.01 <0.01 <0.01 <0.001 <0.001 <0.005	<0.005 <0.005 <0.005 <0.005 <0.005 <0.005 <0.005 <0.005 <0.005 <0.005 <0.005 <0.005 <0.005 <0.005 <0.005 <0.005 <0.005 <0.005 <0.005 <0.005 <0.005 <0.005 <0.005 <0.005 <0.005 <0.005 <0.005		
TRENCH-C-14 TRENCH-D-10.5 TRENCH-D-10.5 TRENCH-F-10.5 TRENCH-F-10.5 TRENCH-G-7 TRENCH-H-10.5 TRENCH-J-10 TRENCH-J-10 TRENCH-J-10 TRENCH-L-10 TRENCH-L-10 TRENCH-L-10 TRENCH-L-10 TRENCH-D-10 TRENCH-D-10 TRENCH-P-6 CORE HOLE 1 C1-8/8.25 C1-12/12.25 C1-12/12.25 C1-23.75/24 C1-39.75/40	WEGE WEGE WEGE WEGE WEGE WEGE WEGE WEGE	8/4/1999 8/4/1999 8/5/1999 8/5/1999 8/5/1999 8/6/1999 8/6/1999 8/6/1999 8/9/1999 8/12/1999 8/12/1999 8/12/1999 8/12/1999 8/12/1999 12/9/2004 12/9/2004 12/9/2004 12/9/2004	10 14 10.5 5 10.5 7 10.5 5 10 12.5 10 6 8 10 6 S DECEMB 8.25 12.25 20.25 24	140 <0.5 <0.5 <4000 <0.5 1100 <0.5 1100 <0.5 <0.5 <0.5 <0.5 <0.5 <0.5 <0.5 <1.5 <0.5 <0.5 <1.5 <0.5 <0.5 <0.5 <0.5 <0.5 <0.5 <0.5 <0	2 0.009 <0.005 17 0.064 1.4 <0.005 <0.005 <0.005 <0.005 <0.005 <0.005 <0.005 <0.005 <0.005 <0.005 <0.005 <0.005 <0.005 <0.005 <0.005 <0.005 <0.005 <0.005 <0.005 <0.005 <0.005 <0.005 <0.005 <0.005 <0.005 <0.005	4 0.017 0.006 260 0.015 70 <0.005 <0.005 <0.005 <0.005 <0.005 <0.005 <0.005 <0.005 <0.005 <0.005 <0.005 <0.005 <0.005 <0.005 <0.005 <0.005 <0.005 <0.005 <0.005 <0.005 <0.005 <0.005 <0.005	0.005 <0.005 110 0.01 34 <0.005 <0.005 <0.005 <0.005 <0.005 <0.005 <0.005 <0.005 <0.005 <0.005 <0.005 <0.005 <0.005 <0.005 <0.005 <0.005 <0.005 <0.005	0.031 0.017 580 0.046 180 0.018 <0.01 0.057 <0.01 <0.01 <0.01 <0.01 <0.01 <0.010 <0.015 <0.005 <0.005 <0.005 <0.005 <0.005 <0.005 <0.005	<0.005 <0.005 <0.005 <0.005 <0.005 <0.005 <0.005 <0.005 <0.005 <0.005 <0.005 <0.005 <0.005 <0.005 <0.005 <0.005 <0.005 <0.005 <0.005 <0.005 <0.005 <0.005 <0.005 <0.005 <0.005 <0.005 <0.005 <0.005 <0.005 <0.005 <0.005 <0.005 <0.005 <0.005 <0.005 <0.005 <0.005 <0.005 <0.005 <0.005 <0.005 <0.005 <0.005 <0.005 <0.005 <0.005 <0.005 <0.005 <0.005 <0.005 <0.005 <0.005 <0.005 <0.005 <0.005 <0.005 <0.005 <0.005 <0.005 <0.005 <0.005 <0.005 <0.005 <0.005 <0.005 <0.005 <0.005 <0.005 <0.005 <0.005 <0.005 <0.005 <0.005 <0.005 <0.005 <0.005 <0.005 <0.005 <0.005 <0.005 <0.005 <0.005 <0.005 <0.005 <0.005 <0.005 <0.005 <0.005 <0.005 <0.005 <0.005 <0.005 <0.005 <0.005 <0.005 <0.005 <0.005 <0.005 <0.005 <0.005 <0.005 <0.005 <0.005 <0.005 <0.005 <0.005 <0.005 <0.005 <0.005 <0.005 <0.005 <0.005 <0.005 <0.005 <0.005 <0.005 <0.005 <0.005 <0.005 <0.005 <0.005 <0.005 <0.005 <0.005 <0.005 <0.005 <0.005 <0.005 <0.005 <0.005 <0.005 <0.005 <0.005 <0.005 <0.005 <0.005 <0.005 <0.005 <0.005 <0.005 <0.005		
TRENCH-C-14 TRENCH-D-10.5 TRENCH-D-10.5 TRENCH-F-10.5 TRENCH-G-7 TRENCH-H-10.5 TRENCH-I-5 TRENCH-I-5 TRENCH-I-5 TRENCH-I-5 TRENCH-I-10 TRE	WEGE WEGE WEGE WEGE WEGE WEGE WEGE WEGE	8/4/1999 8/4/1999 8/4/1999 8/5/1999 8/5/1999 8/6/1999 8/6/1999 8/6/1999 8/9/1999 8/12/1999 8/12/1999 8/12/1999 8/12/1999 8/12/1999 8/12/1999 8/12/1999 12/9/2004 12/9/2004 12/9/2004 12/9/2004	10 14 10.5 5 10.5 7 10.5 5 10 12.5 10 6 8 10 6 S DECEME 8.25 12.25 20.25 24 40 46	140 <0.5 <0.5 <4000 <0.5 1100 <0.5 1100 <0.5 <0.5 <0.5 <0.5 <0.5 <0.5 <0.5 <1.5 <0.5 <0.5 <0.5 <0.5 <0.5 <0.5 <0.5 <0	2 0.009 <0.005 17 0.064 1.4 <0.005 <0.005 <0.005 <0.005 <0.005 <0.005 <0.005 <0.005 <0.005 <0.005 <0.005 <0.005 <0.005 <0.005 <0.005 <0.005 <0.005 <0.005 <0.005 <0.005 <0.005 <0.005 <0.005 <0.005 <0.005 <0.005 <0.005	4 0.017 0.006 260 0.015 70 <0.005 <0.005 <0.005 <0.005 <0.005 <0.005 <0.005 <0.005 <0.005 <0.005 <0.005 <0.005 <0.005 <0.005 <0.005 <0.005 <0.005 <0.005 <0.005 <0.005 <0.005 <0.005 <0.005 <0.005 <0.005 <0.005 <0.005	0.005 <0.005 110 0.01 34 <0.005 <0.005 <0.005 <0.005 <0.005 <0.005 <0.005 <0.005 <0.005 <0.005 <0.005 <0.005 <0.005 <0.005 <0.005 <0.005 <0.005 <0.005 <0.005 <0.005 <0.005 <0.005 <0.005 <0.005 <0.005 <0.005 <0.005 <0.005	0.031 0.017 580 0.046 180 0.018 <0.01 0.057 <0.01 <0.01 <0.01 <0.01 <0.01 <0.01 <0.01 <0.005 <0.005 <0.005 <0.005 <0.005 <0.005 <0.005 <0.005 <0.005	<0.005 <0.005 <0.005 <0.005 <0.005 <0.005 <0.005 <0.005 <0.005 <0.005 <0.005 <0.005 <0.005 <0.005 <0.005 <0.005 <0.005 <0.005 <0.005 <0.005 <0.005 <0.005 <0.005 <0.005 <0.005 <0.005 <0.005 <0.005 <0.005 <0.005 <0.005 <0.005 <0.005 <0.005 <0.005 <0.005 <0.005 <0.005 <0.005 <0.005 <0.005 <0.005 <0.005 <0.005 <0.005 <0.005 <0.005		
TRENCH-C-14 TRENCH-D-10.5 TRENCH-D-10.5 TRENCH-F-10.5 TRENCH-G-7 TRENCH-H-10.5 TRENCH-I-5 TRENCH-I-5 TRENCH-I-5 TRENCH-I-5 TRENCH-I-10 TRE	WEGE WEGE WEGE WEGE WEGE WEGE WEGE WEGE	8/4/1999 8/4/1999 8/5/1999 8/5/1999 8/5/1999 8/6/1999 8/6/1999 8/6/1999 8/9/1999 8/12/1999 8/12/1999 8/12/1999 8/12/1999 8/12/1999 12/9/2004 12/9/2004 12/9/2004 12/9/2004	10 14 10.5 5 10.5 7 10.5 5 10 12.5 10 6 8 10 6 S DECEMB 8.25 12.25 20.25 24	140 <0.5 <0.5 <4000 <0.5 1100 <0.5 1100 <0.5 <0.5 <0.5 <0.5 <0.5 <0.5 <0.5 <1.5 <0.5 <0.5 <1.5 <0.5 <0.5 <0.5 <0.5 <0.5 <0.5 <0.5 <0	2 0.009 <0.005 17 0.064 1.4 <0.005 <0.005 <0.005 <0.005 <0.005 <0.005 <0.005 <0.005 <0.005 <0.005 <0.005 <0.005 <0.005 <0.005 <0.005 <0.005 <0.005 <0.005 <0.005 <0.005 <0.005 <0.005 <0.005 <0.005 <0.005 <0.005	4 0.017 0.006 260 0.015 70 <0.005 <0.005 <0.005 <0.005 <0.005 <0.005 <0.005 <0.005 <0.005 <0.005 <0.005 <0.005 <0.005 <0.005 <0.005 <0.005 <0.005 <0.005 <0.005 <0.005 <0.005 <0.005 <0.005	0.005 <0.005 110 0.01 34 <0.005 <0.005 <0.005 <0.005 <0.005 <0.005 <0.005 <0.005 <0.005 <0.005 <0.005 <0.005 <0.005 <0.005 <0.005 <0.005 <0.005 <0.005	0.031 0.017 580 0.046 180 0.018 <0.01 0.057 <0.01 <0.01 <0.01 <0.01 <0.01 <0.010 <0.015 <0.005 <0.005 <0.005 <0.005 <0.005 <0.005 <0.005	<0.005 <0.005 <0.005 <0.005 <0.005 <0.005 <0.005 <0.005 <0.005 <0.005 <0.005 <0.005 <0.005 <0.005 <0.005 <0.005 <0.005 <0.005 <0.005 <0.005 <0.005 <0.005 <0.005 <0.005 <0.005 <0.005 <0.005 <0.005 <0.005 <0.005 <0.005 <0.005 <0.005 <0.005 <0.005 <0.005 <0.005 <0.005 <0.005 <0.005 <0.005 <0.005 <0.005 <0.005 <0.005 <0.005 <0.005 <0.005 <0.005 <0.005 <0.005 <0.005 <0.005 <0.005 <0.005 <0.005 <0.005 <0.005 <0.005 <0.005 <0.005 <0.005 <0.005 <0.005 <0.005 <0.005 <0.005 <0.005 <0.005 <0.005 <0.005 <0.005 <0.005 <0.005 <0.005 <0.005 <0.005 <0.005 <0.005 <0.005 <0.005 <0.005 <0.005 <0.005 <0.005 <0.005 <0.005 <0.005 <0.005 <0.005 <0.005 <0.005 <0.005 <0.005 <0.005 <0.005 <0.005 <0.005 <0.005 <0.005 <0.005 <0.005 <0.005 <0.005 <0.005 <0.005 <0.005 <0.005 <0.005 <0.005 <0.005 <0.005 <0.005 <0.005 <0.005 <0.005 <0.005 <0.005 <0.005 <0.005 <0.005 <0.005 <0.005 <0.005 <0.005 <0.005 <0.005 <0.005 <0.005 <0.005 <0.005 <0.005 <0.005 <0.005 <0.005 <0.005 <0.005 <0.005 <0.005 <0.005 <0.005		
TRENCH-C-14 TRENCH-D-10.5 TRENCH-E-5 TRENCH-G-7 TRENCH-G-7 TRENCH-G-7 TRENCH-H-10.5 TRENCH-I-5 TRENCH-I-5 TRENCH-I-5 TRENCH-I-6 TRENCH-I-10 TRENCH-I-1	WEGE WEGE WEGE WEGE WEGE WEGE WEGE WEGE	8/4/1999 8/4/1999 8/4/1999 8/5/1999 8/5/1999 8/6/1999 8/6/1999 8/6/1999 8/9/1999 8/12/1999 8/12/1999 8/12/1999 8/12/1999 8/12/1999 8/12/1999 8/12/1999 12/9/2004 12/9/2004 12/9/2004 12/9/2004	10 14 10.5 5 10.5 7 10.5 5 10 12.5 10 6 8 10 6 S DECEME 8.25 12.25 20.25 24 40 46	140 <0.5 <0.5 <4000 <0.5 1100 <0.5 1100 <0.5 <0.5 <0.5 <0.5 <0.5 <0.5 <0.5 <1.5 <0.5 <0.5 <0.5 <0.5 <0.5 <0.5 <0.5 <0	2 0.009 <0.005 17 0.064 1.4 <0.005 <0.005 <0.005 <0.005 <0.005 <0.005 <0.005 <0.005 <0.005 <0.005 <0.005 <0.005 <0.005 <0.005 <0.005 <0.005 <0.005 <0.005 <0.005 <0.005 <0.005 <0.005 <0.005 <0.005 <0.005 <0.005 <0.005	4 0.017 0.006 260 0.015 70 <0.005 <0.005 <0.005 <0.005 <0.005 <0.005 <0.005 <0.005 <0.005 <0.005 <0.005 <0.005 <0.005 <0.005 <0.005 <0.005 <0.005 <0.005 <0.005 <0.005 <0.005 <0.005 <0.005 <0.005 <0.005 <0.005 <0.005	0.005 <0.005 110 0.01 34 <0.005 <0.005 <0.005 <0.005 <0.005 <0.005 <0.005 <0.005 <0.005 <0.005 <0.005 <0.005 <0.005 <0.005 <0.005 <0.005 <0.005 <0.005 <0.005 <0.005 <0.005 <0.005 <0.005 <0.005 <0.005 <0.005 <0.005 <0.005	0.031 0.017 580 0.046 180 0.018 <0.01 0.057 <0.01 <0.01 <0.01 <0.01 <0.01 <0.01 <0.01 <0.005 <0.005 <0.005 <0.005 <0.005 <0.005 <0.005 <0.005 <0.005	<0.005 <0.005 <0.005 <0.005 <0.005 <0.005 <0.005 <0.005 <0.005 <0.005 <0.005 <0.005 <0.005 <0.005 <0.005 <0.005 <0.005 <0.005 <0.005 <0.005 <0.005 <0.005 <0.005 <0.005 <0.005 <0.005 <0.005 <0.005 <0.005 <0.005 <0.005 <0.005 <0.005 <0.005 <0.005 <0.005 <0.005 <0.005 <0.005 <0.005 <0.005 <0.005 <0.005 <0.005 <0.005 <0.005 <0.005		
TRENCH-C-14 TRENCH-D-10.5 TRENCH-D-10.5 TRENCH-F-10.5 TRENCH-F-10.5 TRENCH-G-7 TRENCH-H-10.5 TRENCH-J-10 TRENCH-J-	WEGE WEGE WEGE WEGE WEGE WEGE WEGE WEGE	8/4/1999 8/4/1999 8/5/1999 8/5/1999 8/6/1999 8/6/1999 8/6/1999 8/6/1999 8/9/1999 8/12/1999 8/12/1999 8/12/1999 8/12/1999 8/12/1999 12/9/2004 12/9/2004 12/9/2004 12/9/2004 12/9/2004	10 14 10.5 5 10.5 7 10.5 5 10 12.5 10 6 8 10 6 S DECEME 8.25 12.25 20.25 24 40 46	140 <0.5 <0.5 <4000 <0.5 1100 <0.5 1100 <0.5 <0.5 <0.5 <0.5 <0.5 <0.5 <0.5 <1.5 <0.5 <0.5 <0.5 <0.5 <0.5 <0.5 <0.5 <0	2 0.009 <0.005 17 0.064 1.4 <0.005 <0.005 <0.005 <0.005 <0.005 <0.005 <0.005 <0.005 <0.005 <0.005 <0.005 <0.005 <0.005 <0.005 <0.005 <0.005 <0.005 <0.005 <0.005 <0.005 <0.005 <0.005 <0.005 <0.005 <0.005 <0.005 <0.005	4 0.017 0.006 260 0.015 70 <0.005 <0.005 <0.005 <0.005 <0.005 <0.005 <0.005 <0.005 <0.005 <0.005 <0.005 <0.005 <0.005 <0.005 <0.005 <0.005 <0.005 <0.005 <0.005 <0.005 <0.005 <0.005 <0.005 <0.005 <0.005 <0.005 <0.005	0.005 <0.005 110 0.01 34 <0.005 <0.005 <0.005 <0.005 <0.005 <0.005 <0.005 <0.005 <0.005 <0.005 <0.005 <0.005 <0.005 <0.005 <0.005 <0.005 <0.005 <0.005 <0.005 <0.005 <0.005 <0.005 <0.005 <0.005 <0.005 <0.005 <0.005 <0.005	0.031 0.017 580 0.046 180 0.018 <0.01 0.057 <0.01 <0.01 <0.01 <0.01 <0.01 <0.01 <0.01 <0.005 <0.005 <0.005 <0.005 <0.005 <0.005 <0.005 <0.005 <0.005	<0.005 <0.005 <0.005 <0.005 <0.005 <0.005 <0.005 <0.005 <0.005 <0.005 <0.005 <0.005 <0.005 <0.005 <0.005 <0.005 <0.005 <0.005 <0.005 <0.005 <0.005 <0.005 <0.005 <0.005 <0.005 <0.005 <0.005 <0.005 <0.005 <0.005 <0.005 <0.005 <0.005 <0.005 <0.005 <0.005 <0.005 <0.005 <0.005 <0.005 <0.005 <0.005 <0.005 <0.005 <0.005 <0.005 <0.005		
TRENCH-C-14 TRENCH-D-10.5 TRENCH-E-10.5 TRENCH-F-10.5 TRENCH-F-10.5 TRENCH-H-10.5 TRENCH-J-10 TRENCH-J-10 TRENCH-L-10 TRENCH-L-10 TRENCH-M-6 TRENCH-M-6 TRENCH-M-6 TRENCH-O-10 TRENCH-O-10 TRENCH-P-6	WEGE WEGE WEGE WEGE WEGE WEGE WEGE WEGE	8/4/1999 8/4/1999 8/4/1999 8/5/1999 8/5/1999 8/6/1999 8/6/1999 8/6/1999 8/9/1999 8/12/1999 8/12/1999 8/12/1999 8/12/1999 8/12/1999 8/12/1999 8/12/1999 12/9/2004 12/9/2004 12/9/2004 12/9/2004	10 14 10.5 5 10.5 7 10.5 5 10 12.5 10 6 8 10 6 8 10 6 S DECEME 8.25 12.25 20.25 24 40 46 49.5	140 <0.5 <0.5 <0.5 <1100 <0.5 1100 <0.5 <0.5 <0.5 <0.5 <0.5 <0.5 <0.5 <0	2 0.009 <0.005 17 0.064 1.4 <0.005 <0.005 <0.005 <0.005 <0.005 <0.005 <0.005 <0.005 <0.005 <0.005 <0.005 <0.005 <0.005 <0.005 <0.005 <0.005 <0.005 <0.005 <0.005 <0.005 <0.005 <0.005 <0.005 <0.005 <0.005 <0.005	4 0.017 0.006 260 0.015 70 <0.005 <0.005 <0.005 <0.005 <0.005 <0.005 <0.005 <0.005 <0.005 <0.005 <0.005 <0.005 <0.005 <0.005 <0.005 <0.005 <0.005 <0.005 <0.005 <0.005 <0.005 <0.005 <0.005 <0.005 <0.005 <0.005 <0.005	0.005 <0.005 110 0.01 34 <0.005 <0.005 <0.005 <0.005 <0.005 <0.005 <0.005 <0.005 <0.005 <0.005 <0.005 <0.005 <0.005 <0.005 <0.005 <0.005 <0.005 <0.005 <0.005 <0.005 <0.005 <0.005 <0.005	0.031 0.017 580 0.046 180 0.018 <0.01 0.057 <0.01 <0.01 <0.01 <0.01 <0.01 <0.015 <0.005 <0.005 <0.005 <0.005 <0.005 <0.005 <0.005 <0.005	<0.005 <0.005 <0.005 <0.005 <0.005 <0.005 <0.005 <0.005 <0.005 <0.005 <0.005 <0.005 <0.005 <0.005 <0.005 <0.005 <0.005 <0.005 <0.005 <0.005 <0.005 <0.005 <0.005 <0.005 <0.005 <0.005 <0.005 <0.005 <0.005 <0.005 <0.005 <0.005 <0.005 <0.005 <0.005 <0.005 <0.005 <0.005 <0.005 <0.005 <0.005 <0.005 <0.005 <0.005 <0.005 <0.005 <0.005 <0.005 <0.005 <0.005 <0.005 <0.005 <0.005 <0.005 <0.005 <0.005 <0.005 <0.005 <0.005 <0.005 <0.005 <0.005 <0.005 <0.005 <0.005 <0.005 <0.005 <0.005 <0.005 <0.005 <0.005 <0.005 <0.005 <0.005 <0.005 <0.005 <0.005 <0.005 <0.005 <0.005 <0.005 <0.005 <0.005 <0.005 <0.005 <0.005 <0.005 <0.005 <0.005 <0.005 <0.005 <0.005 <0.005 <0.005 <0.005 <0.005 <0.005 <0.005 <0.005 <0.005 <0.005 <0.005 <0.005 <0.005 <0.005 <0.005 <0.005 <0.005 <0.005 <0.005 <0.005 <0.005 <0.005 <0.005 <0.005 <0.005 <0.005 <0.005 <0.005 <0.005 <0.005 <0.005 <0.005 <0.005 <0.005 <0.005 <0.005 <0.005 <0.005 <0.005 <0.005 <0.005 <0.005 <0.005 <0.005 <0.005 <0.005 <0.005 <0.005 <0.005 <0.005 <0.005 <0.005 <0.005 <0.005 <0.005 <0.005 <0.005 <0.005 <0.005 <0.005 <0.005 <0.005 <0.005 <0.005 <0.005 <0.005 <0.005 <0.005 <0.005 <0.005 <0.005 <0.005 <0.005 <0.005 <0.005 <0.005 <0.005 <0.005 <0.005 <0.005 <0.005 <0.005 <0.005 <0.005 <0.005 <0.005 <0.005 <0.005 <0.005 <0.005 <0.005 <0.005 <0.005 <0.005 <0.005 <0.005 <0.005 <0.005 <0.005 <0.005 <0.005 <0.005 <0.005 <0.005 <0.005 <0.005 <0.005 <0.005 <0.005 <0.005 <0.005 <0.005 <0.005 <0.005 <0.005 <0.005 <0.005 <0.005 <0.005 <0.005 <0.005 <0.005 <0.005 <0.005 <0.005 <0.005 <0.005 <0.005 <0.005 <0.005 <0.005 <0.005 <0.005 <0.005 <0.005 <0.005 <0.005 <0.005 <0.005 <0.005 <0.005 <0.005 <0.005 <0.005 <0.005 <0.005 <0.005 <0.005 <0.005 <0.005 <0.005 <0.005 <0.005 <0.005 <0.005 <0.005 <0.005 <0.005 <0.005 <0.005 <0.005 <0.005 <0.005 <0.005 <0.005 <0.005 <0.005 <0.005 <0.005 <0.005 <0.005 <0.005 <0.005 <0.005 <0.005 <0.005 <0.005 <0.005 <0.005 <0.005 <0.005 <0.005 <0.005 <0.005 <0.005 <0.005 <0.005 <0.005 <0.005 <0.005 <0.005 <0.005 <0.005 <0.005 <0.005 <0.005 <0.005 <0.005 <0.005 <0.005 <0.005 <0		0.
TRENCH-C-14 TRENCH-D-10.5 TRENCH-E-5 TRENCH-E-10.5 TRENCH-F-10.5 TRENCH-H-10.5 TRENCH-H-10.5 TRENCH-I-5 TRENCH-I-5 TRENCH-I-5 TRENCH-I-5 TRENCH-I-10 T	WEGE WEGE WEGE WEGE WEGE WEGE WEGE WEGE	8/4/1999 8/4/1999 8/4/1999 8/5/1999 8/5/1999 8/6/1999 8/6/1999 8/6/1999 8/9/1999 8/12/1999 8/12/1999 8/12/1999 8/12/1999 8/12/1999 8/12/1999 8/12/1999 12/9/2004 12/9/2004 12/9/2004 12/9/2004 12/9/2004 12/9/2004 12/9/2004	10 14 10.5 5 10.5 7 10.5 5 10 12.5 10 6 8 10 6 S DECEME 8.25 12.25 20.25 24 40 46 49.5	140 <0.5 <0.5 <0.5 1100 <0.5 1100 <0.5 <0.5 <0.5 <0.5 <0.5 <0.5 <0.5 <0	2 0.009 <0.005 17 0.064 1.4 <0.005 <0.005 <0.005 <0.005 <0.005 <0.005 <0.005 <0.005 <0.005 <0.005 <0.005 <0.005 <0.005 <0.005 <0.005 <0.005 <0.005 <0.005 <0.005 <0.005 <0.005 <0.005 <0.005 <0.005 <0.005 <0.005 <0.005 <0.005 <0.005	4 0.017 0.006 260 0.015 70 <0.005 <0.005 <0.005 <0.005 <0.005 <0.005 <0.005 <0.005 <0.005 <0.005 <0.005 <0.005 <0.005 <0.005 <0.005 <0.005 <0.005 <0.005 <0.005 <0.005 <0.005 <0.005 <0.005 <0.005 <0.005 <0.005 <0.005 <0.005 <0.005 <0.005	0.005 <0.005 110 0.01 34 <0.005 <0.005 <0.005 <0.005 <0.005 <0.005 <0.005 <0.005 <0.005 <0.005 <0.005 <0.005 <0.005 <0.005 <0.005 <0.005 <0.005 <0.005 <0.005 <0.005 <0.005 <0.005 <0.005 <0.005 <0.005 <0.005 <0.005 <0.005 <0.005	0.031 0.017 580 0.046 180 0.018 <0.01 0.057 <0.01 <0.01 <0.01 <0.01 <0.01 <0.015 <0.005 <0.005 <0.005 <0.005 <0.005 <0.005 <0.005 <0.005 <0.005	<0.005 <0.005 <0.005 <0.005 <0.005 <0.005 <0.005 <0.005 <0.005 <0.005 <0.005 <0.005 <0.005 <0.005 <0.005 <0.005 <0.005 <0.005 <0.005 <0.005 <0.005 <0.005 <0.005 <0.005 <0.005 <0.005 <0.005 <0.005 <0.005 <0.005 <0.005 <0.005 <0.005 <0.005 <0.005 <0.005 <0.005 <0.005 <0.005 <0.005 <0.005 <0.005 <0.005 <0.005 <0.005 <0.005 <0.005 <0.005 <0.005 <0.005 <0.005 <0.005 <0.005 <0.005 <0.005 <0.005 <0.005 <0.005 <0.005 <0.005 <0.005		0.0
TRENCH-C-14 TRENCH-D-10.5 TRENCH-D-10.5 TRENCH-F-10.5 TRENCH-F-10.5 TRENCH-F-10.5 TRENCH-H-10.5 TRENCH-I-5 TRENCH-I-5 TRENCH-I-5 TRENCH-I-10 TRENCH-I-	WEGE WEGE WEGE WEGE WEGE WEGE WEGE WEGE	8/4/1999 8/4/1999 8/4/1999 8/5/1999 8/6/1999 8/6/1999 8/6/1999 8/6/1999 8/9/1999 8/12/1999 8/12/1999 8/12/1999 8/12/1999 8/12/1999 8/12/1999 12/9/2004 12/9/2004 12/9/2004 12/9/2004 12/9/2004	10 14 10.5 5 10.5 7 10.5 5 10 12.5 10 6 8 10 6 8 10 6 S DECEME 8.25 12.25 20.25 24 40 46 49.5	140 <0.5 <0.5 <0.5 1100 <0.5 1100 <0.5 <0.5 <0.5 <0.5 <0.5 <0.5 <0.5 <0	2 0.009 <0.005 17 0.064 1.4 <0.005 <0.005 <0.005 <0.005 <0.005 <0.005 <0.005 <0.005 <0.005 <0.005 <0.005 <0.005 <0.005 <0.005 <0.005 <0.005 <0.005 <0.005 <0.005 <0.005 <0.005 <0.005 <0.005 <0.005 <0.005 <0.005 <0.005 <0.005 <0.005	4 0.017 0.006 260 0.015 70 <0.005 <0.005 <0.005 <0.005 <0.005 <0.005 <0.005 <0.005 <0.005 <0.005 <0.005 <0.005 <0.005 <0.005 <0.005 <0.005 <0.005 <0.005 <0.005 <0.005 <0.005 <0.005 <0.005 <0.005 <0.005 <0.005 <0.005 <0.005 <0.005 <0.005 <0.005	0.005 <0.005 110 0.01 34 <0.005 <0.005 <0.005 <0.005 <0.005 <0.005 <0.005 <0.005 <0.005 <0.005 <0.005 <0.005 <0.005 <0.005 <0.005 <0.005 <0.005 <0.005 <0.005 <0.005 <0.005 <0.005 <0.005 <0.005 <0.005 <0.005 <0.005 <0.005	0.031 0.017 580 0.046 180 0.018 <0.01 0.057 <0.01 <0.01 <0.01 <0.01 <0.01 <0.01 <0.005 <0.005 <0.005 <0.005 <0.005 <0.005 <0.005 <0.005 <0.005 <0.005	<0.005 <0.005 <0.005 <0.005 <0.005 <0.005 <0.005 <0.005 <0.005 <0.005 <0.005 <0.005 <0.005 <0.005 <0.005 <0.005 <0.005 <0.005 <0.005 <0.005 <0.005 <0.005 <0.005 <0.005 <0.005 <0.005 <0.005 <0.005 <0.005 <0.005 <0.005 <0.005 <0.005 <0.005 <0.005 <0.005 <0.005 <0.005 <0.005 <0.005 <0.005 <0.005 <0.005 <0.005 <0.005 <0.005 <0.005 <0.005 <0.005 <0.005 <0.005 <0.005 <0.005 <0.005 <0.005 <0.005 <0.005		0.0

CAMPLE	CAMPLE	r DATE	DEDTU	EDA METU	OD 0000						
SAMPLE ID	SAMPLE BY		SAMPLEC	EPA METHO		TOLUENE	ETHYL-	XYLENES	MTBE	TOC	TBA
ib	Б1	OAIVII LLD	BELOW	iiiig	DEINZEINE	TOLOLINE	BENZENE	XILLINEO	WITEL	100	IDA
			SURFACE	mg/Kg	mg/Kg	mg/Kg	mg/Kg	mg/Kg	mg/Kg	ma/Ka	mg/Kg
			IN FEET	99	99	99	99	99	99	55	99
CORE HOLE 3											
C3-7.75/8	WEGE	12/15/2004	8	<1	< 0.005	< 0.005	< 0.005	< 0.005	< 0.005		
C3-15/15.5	WEGE	12/15/2004	15.5	270	0.16	0.14	4.2	2.3	< 0.05		
C3-31.75/32	WEGE	12/15/2004	32	<1	< 0.005	< 0.005	< 0.005	< 0.005	< 0.005		
C3-35.75/36	WEGE	12/15/2004	36	<1	< 0.005	< 0.005	< 0.005	< 0.005	< 0.005		
C3-41.75/42	WEGE	12/15/2004	42	<1	< 0.005	< 0.005	< 0.005	< 0.005	<0.005		
CORE HOLE 4											
C4-7.75/8	WEGE	12/16/2004	8	<1	<0.005	<0.005	<0.005	<0.005	<0.005		11
C4-19.5/20	WEGE	12/16/2004	20	58	0.044	0.83	1.1	2.1	<0.005		0.092
C4-25.75/26	WEGE	12/16/2004	26	<1	<0.005	<0.005	<0.005	0.0056 <0.005	<0.005		
C4-39.75/40	WEGE	12/16/2004	40	<1	<0.005	<0.005	<0.005	<0.005	<0.005		
CORE HOLE 5,	NOT DRILL	FD									
OOKE HOLE 3,	, NOT DIVILL										
CORE HOLE 6											
C6-7.75/8	WEGE	12/13/2004	8	<1	< 0.005	< 0.005	< 0.005	< 0.005	< 0.005		
C6-15.75/16	WEGE	12/13/2004	16	120	0.22	<0.025	0.16	<0.05	<0.025		
C6-16.5/17	WEGE	12/13/2004	17	1600	0.99	<0.25	23	3.2	<0.25		
C6-31.75/32	WEGE	12/13/2004	32	<1	< 0.005	< 0.005	< 0.005	< 0.005	< 0.005		
C6-34.75/35	WEGE	12/13/2004	35	<1	0.035	< 0.005	< 0.005	< 0.005	< 0.005		
		•				•	•				
CORE HOLE 7											
C7-7.75/8	WEGE	12/15/2004	8	<1	< 0.005	< 0.005	< 0.005	< 0.005	< 0.005		
C7-18/18.25	WEGE	12/15/2004	18.25	220	0.055	0.031	0.64	0.05	< 0.025		
C7-29.75/30	WEGE	12/15/2004	30	<1	0.14	0.028	0.013	0.029	< 0.005		
C7-45.75/46	WEGE	12/15/2004	46	<1	< 0.005	< 0.005	< 0.005	< 0.005	<0.005		
C7-48.75/49	WEGE	12/15/2004	49	<1	< 0.005	<0.005	< 0.005	< 0.005	<0.005		
CORE HOLE 8	_	40/44/0004			0.005		0.005	0.005	0.005		
C8-7.75/8	WEGE	12/14/2004	8	<1	<0.005	<0.005	<0.005	<0.005	<0.005		
C8-11.75/12.0	WEGE	12/14/2004	12	470	<0.1	<0.1	0.13	<0.1	<0.1		
C8-15.75/16.0	WEGE	12/14/2004	16	7.2	0.08	0.043	0.25	0.3	<0.005		
C8-29.75/30.0 C8-37.75/38	WEGE WEGE	12/14/2004 12/14/2004	30 38	<1 <1	<0.005 <0.005	<0.005 <0.005	<0.005 <0.005	<0.005 <0.005	<0.005 <0.005		
C6-31.13/30	WLGL	12/14/2004	30	<u> </u>	<0.003	<0.003	<0.003	<0.003	<0.003		
CORE HOLE 9											
C9-7.75/8	WEGE	12/14/2004	8	520	< 0.25	<0.25	4.2	5.4	< 0.25		
C9-11.75/12	WEGE	12/14/2004	12	1300	< 0.25	0.72	17	75	<0.25		
C9-23.75/24	WEGE	12/14/2004	24	<1	< 0.005	< 0.005	< 0.005	< 0.005	< 0.005		
C9-30.75/31	WEGE	12/14/2004	31	<1	< 0.005	< 0.005	< 0.005	< 0.005	< 0.005		
	•	•				•	•				
CORE HOLE 10	0										
C10-7.75/8	WEGE	12/13/2004	8	<1	<0.005	<0.005	<0.005	<0.005	<0.005		
C10-16/16.25	WEGE	12/13/2004	16.25	1.1	0.005	<0.005	0.026	0.067	< 0.005		
C10-29.75/30	WEGE	12/13/2004	30	<1	0.085	<0.005	<0.005	<0.005	0.0066		
C10-33.75/34	WEGE	12/13/2004	34	<1	<0.005	<0.005	<0.005	< 0.005	<0.005		
0005.1015											
CORE HOLE 11		40/40/225			0.00=	0.00=	0.00=	0.00=	0.00=		
C11-7.75/8	WEGE	12/13/2004	8	<1	<0.005	<0.005	<0.005	<0.005	<0.005		
C11-17.5/18	WEGE	12/13/2004		2.4	0.012	< 0.005	0.013	0.028	<0.005 <0.025		
C11-23.75/24.0	WEGE WEGE	12/13/2004	24	210	3.9 <0.005	15	4.4	23			
C11-28.75/29 C11-31.75/32	WEGE	12/13/2004 12/13/2004	29 32	<1 <1	<0.005 0.027	<0.005 <0.005	<0.005 <0.005	<0.005 <0.005	<0.005 <0.005		
011-31.73/32	WEGE	12/13/2004	JZ	×1	0.027	<0.005	<0.005	₹0.003	<0.000		
CORE HOLE 12	2										
C12-5.75/6.0	WEGE	12/10/2004	6	<1	< 0.005	< 0.005	<0.005	<0.005	<0.005		
C12-15.75/16	WEGE	12/10/2004	16	6	<0.005	<0.005	0.056	<0.005	<0.005		
C12-19.75/20	WEGE	12/10/2004	20	3.2	<0.005	<0.005	< 0.005	<0.005	<0.005		
C12-19.75/20	WEGE	12/10/2004	30	4.4	<0.005	<0.005	<0.005	<0.005	<0.005		
J 12 20.15/50	*****	12/10/2004	50	7.7	NO.000	10.000	NO.000	~0.000	~0.000		
CORE HOLE 13	3										
C13-3.75/4.0	WEGE	12/9/2004	4	<1	< 0.005	< 0.005	< 0.005	< 0.005	< 0.005		
C13-13.75/14	WEGE	12/9/2004	14	23	0.097	<0.005	0.31	0.46	<0.005		

TABLE 5
SOIL SAMPLE (CERTIFIED LABORATORY RESULTS)

FORMER DP #793

4035 PARK BLVD., OAKLAND, CALIFORNIA

SAMPLE SAMPLEC DATE

ID

DEPTH EPA METHOD 8020
SAMPLED SAMPLEC TPHG BENZE
BELOW BENZENE TOLUENE ETHYL-XYLENES MTBE

BENZENE

SURFACE mg/Kg mg/Kg mg/Kg mg/Kg mg/Kg mg/Kg mg/Kg mg/Kg

TOC TBA

IN FEET

C13-21/21.5 WEGE 12/9/2004 180 0.74 1.1 2.8 <0.025 21.5 213-23.75/24 12/10/2004 0.19 <0.005 <0.005 0.016 0.0094 < 0.005

Geotechical Evaluation Drilling for proposed excavation slope stability and grading permit.

GB 1-15	WEGE	1/24/2011	15	<1	< 0.005	< 0.005	< 0.005	< 0.005	< 0.005
GB 2-17.5	WEGE	1/24/2011	17.5	720	< 0.005	< 0.005	9.2	11	< 0.005

REMEDIATION SERVICE, INT'L RSI

WWC WATERWORKS CORP.

< BELOW LABORATORY LOWER DETECTION LIMITS mg/Kg milligrams per kilogram (parts per million) TPHg TOTAL PETROLEUM HYDROCARBONS GASOLINE RANGE LEVINE-FRICKE

WEGE WESTERN GEO-ENGINEERS MTBE METHYL TERTIARY BUTYL ETHER

TOC Total Organic Carbon

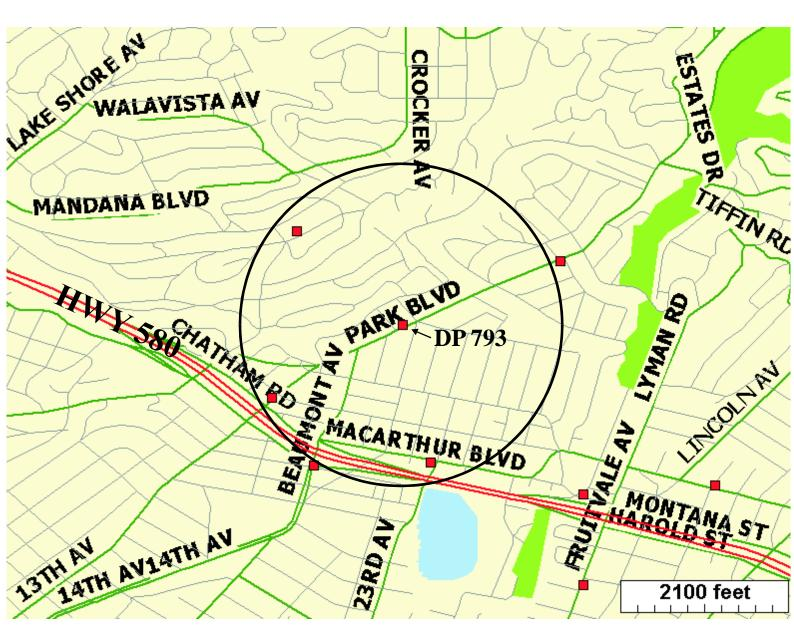




FIGURE 1

GEOTRACKER

AREA WELL & LUST MAP

DP 793

4035 PARK BLVD.

OAKLAND, CA

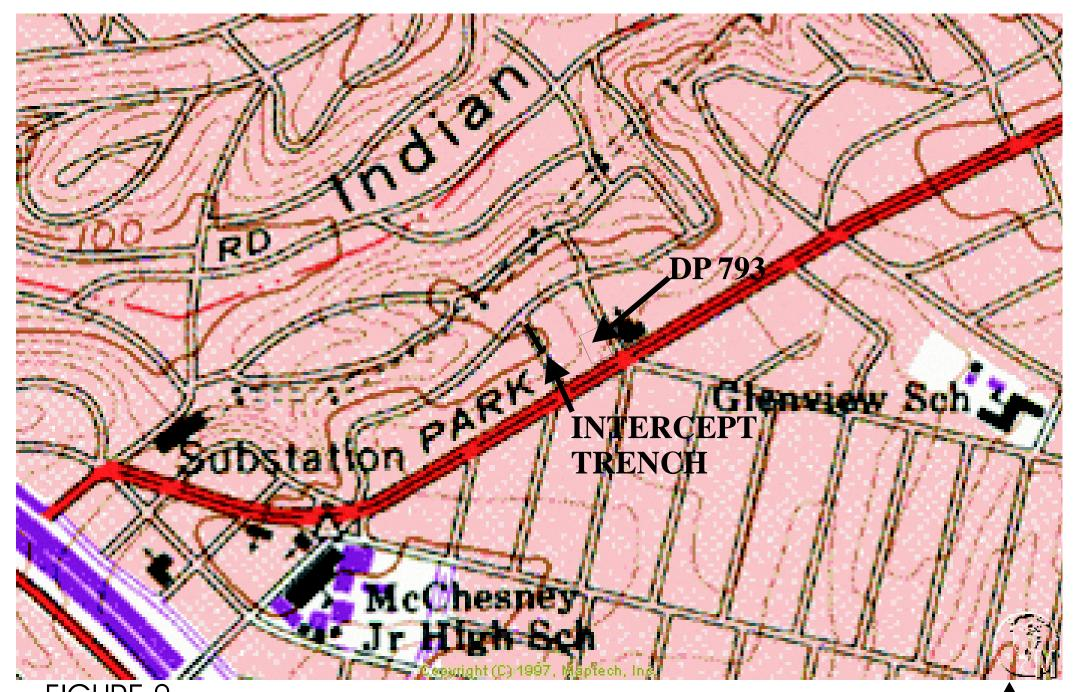
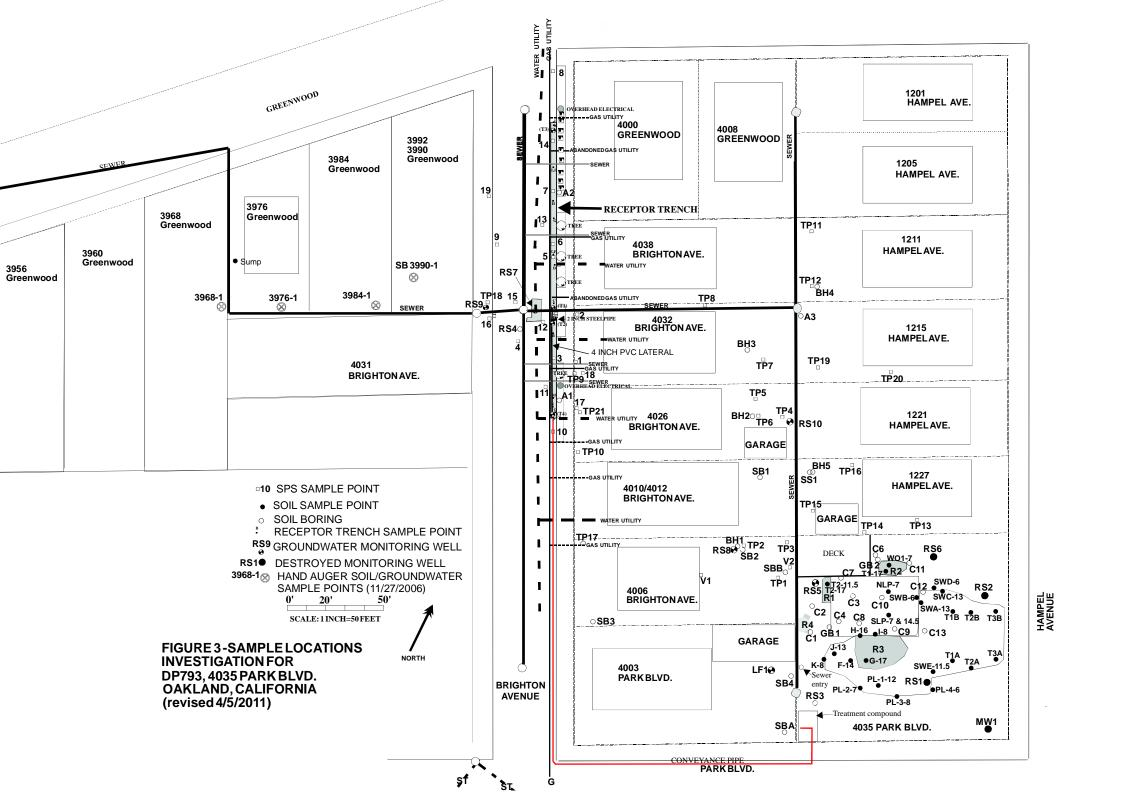
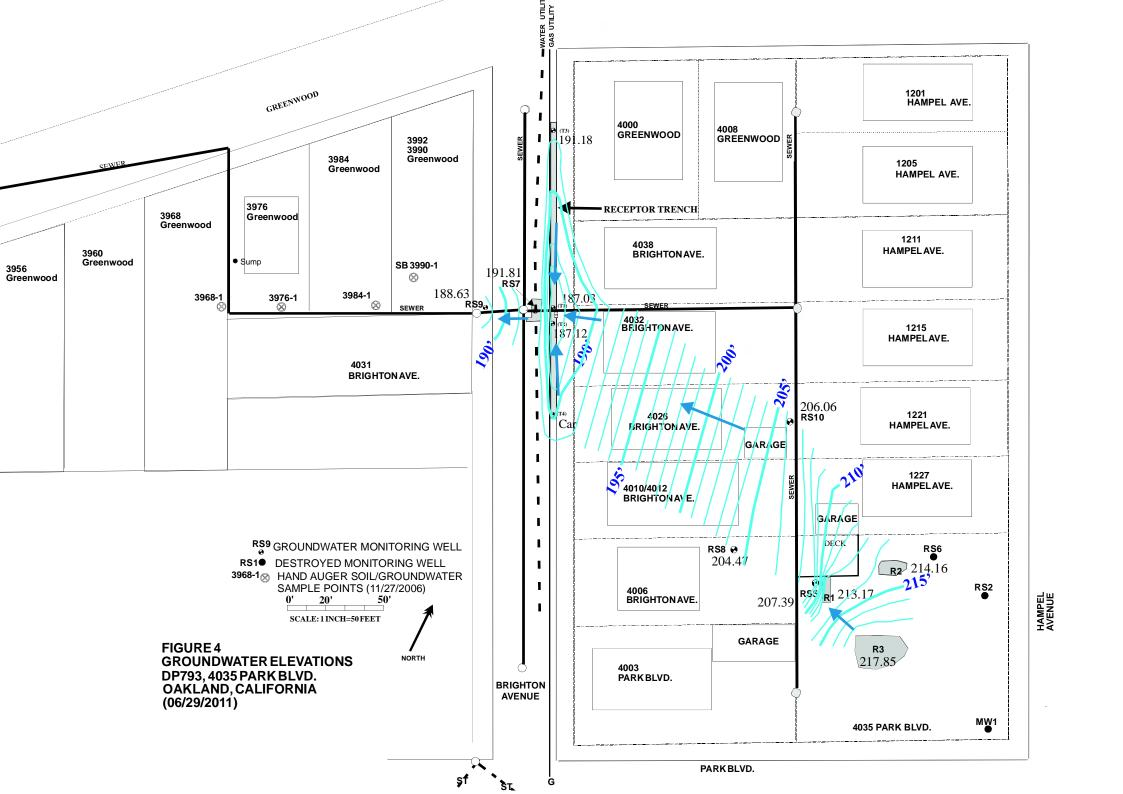
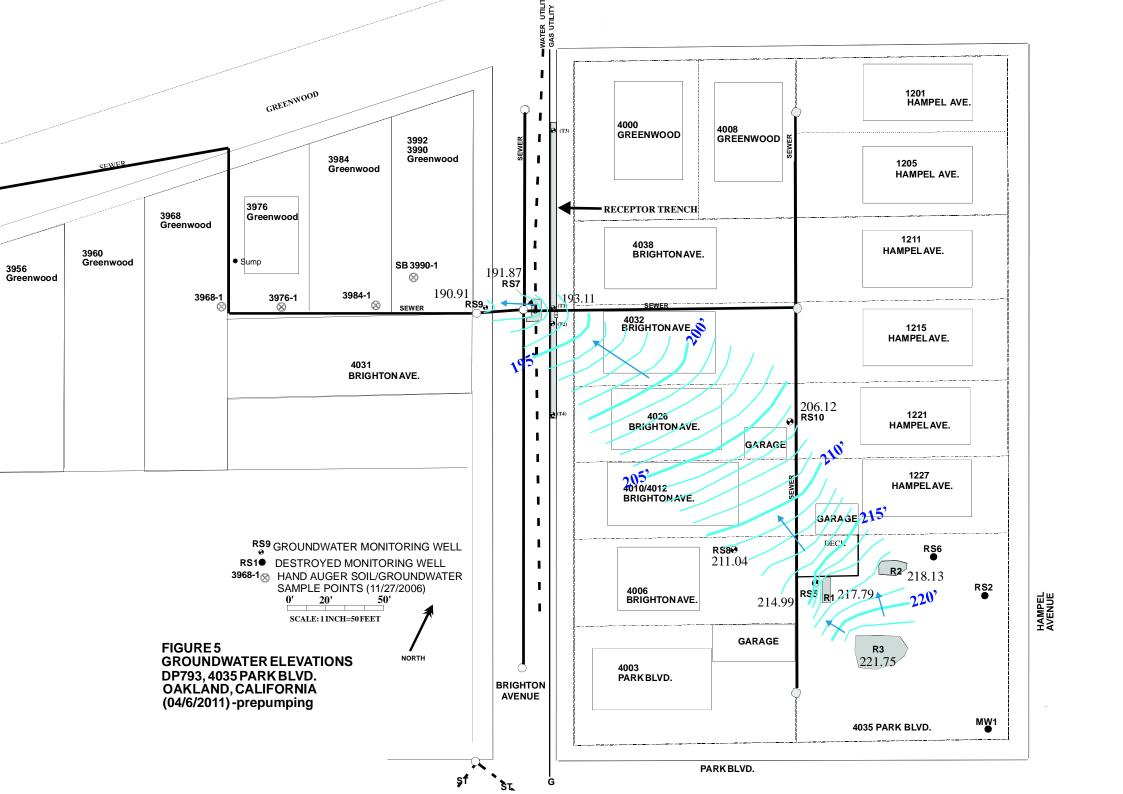


FIGURE 2
PORTION OF OAKLAND EAST 7.5 MINUTE USGS TOPOGRAPHIC MAP NORTH







APPENDIX A.

METHODS AND PROCEDURES, QA/QC

This Appendix documents the specific methods, procedures, and materials used to collect and analyze ground water samples.

Gauging and Measuring Monitor Wells.

Prior to sampling a well, WEGE personnel obtain two measurements: the depth to ground water and the product thickness using a battery powered depth to water-product interface probe and or by using a specially designed bailer. The probe is lowered into the well casing until the instrument signals that the top of water has been reached. The distance from the top of water to the top of casing is read from the tape calibrated in 0.01 foot intervals for accuracy to 0.01 foot, that is attached to the probe. The measured distance is subtracted from the established elevation at the top of casing to determine the elevation of ground water with respect to mean sea level.

The probe is washed with TSP and rinsed in distilled water before each measurement. WEGE has designed and built bailers that will collect a sample of the contents of a well to show the exact thickness of any floating product.

Purging Standing Water from Monitor Wells

If no product is present, WEGE personnel purge the well. This is accomplished by removing ground water from the well until the water quality parameters (temperature, pH, and conductivity) stabilize, or until the well is emptied of water. Periodic measurements of ground water temperature, pH, and conductivity were taken with a Hydac Monitor or other meter and recorded along with the volume of ground water removed from the well. Purging is done by one or more methods singularly or in combination. Bailers, pneumatic or electric sample pumps, or vacuum pump tanks or trucks may be used. The usual amount of water removed is three well volumes. The water collected during purging is either safely stored onsite for later disposition, transported to an approved onsite or offsite sewer discharge system, or an approved onsite or offsite treatment system.

Collection of Water Sample for Analysis After Purging Well

The well is allowed to recover after purging and a ground water sample is collected. A fresh bailer is used to collect enough water for the requirements of the laboratory for the analyses needed or required. The water samples are decanted from the bailer into the appropriate number and size containers. These containers are furnished pre-cleaned to exact EPA protocols, with and without preservatives added, by the analytical laboratory or a chemical supply company. The bottles are filled, with no headspace, and then capped with plastic caps with teflon liners.

The vials or bottles containing the ground water samples are labeled with site name, station, date, time, sampler, and analyses to be performed, and documented on a chain of custody form. They were placed in ziplock bags and stored in a chest cooled to 4° C with ice. The preserved samples are chain of custody delivered to the chosen laboratory.

Collection of Water Sample for Analysis From Pumping Well

Wells that are being utilized for groundwater recovery are sampled after approximately 3 well volumes have been observed pumped from the well. pH, Temperature and Conductivity readings are obtained from the water being pumped from the well. The water samples are collected from the sample port of the well or prior to the first water carbon and slowly fill the appropriate number and size containers. These containers are furnished pre-cleaned to exact EPA protocols, with and without preservatives added, by the analytical laboratory or a chemical supply company. The bottles are filled, with no headspace, and then capped with plastic caps with teflon liners.

The vials or bottles containing the ground water samples are labeled with site name, station, date, time, sampler, and analyses to be performed, and documented on a chain of custody form. They were placed in ziplock bags and stored in a chest cooled to 4° C with ice. The preserved samples are chain of custody delivered to the chosen laboratory.

Analytical Results

TPH is the abbreviations used for Total Petroleum Hydrocarbons used by the laboratories for water and soil analyses. The letter following TPH indicates a particular distinction or grouping for the results. The letters "g", "d", "k", or "o" indicates gasoline, diesel, kerosene, or oil, respectively, ie. TPH-d for diesel range TPH.

BTEX or MTBE are acronyms or abbreviations used for Benzene, Toluene, Ethylbenzene and all of the Xylenes (BTEX) and Methyl Tertiary Butyl Ether (MTBE), respectively.

MBTEX is the designation for the combination of the above five compounds.

The less than symbol, <, used with a "parts per value" indicates the lower detection limit for a given analytical result and the level, if present, of that particular analyte is below or less than that lower detection limit.

Other abbreviations commonly used are ppm, ppb, mg/Kg, ug/Kg, ml/l and ul/l are parts per million, parts per billion, milligrams per kilogram, micrograms per kilogram, milliliters per liter, microliters per liter, respectively.

Chain of Custody Documentation

All water samples that are collected by WEGE and transported to a certified analytical laboratory are accompanied by chain-of-custody (COC) documentation. This documentation is used to record

the movement and custody of a sample from collection in the field to final analysis and storage. Samples to be analyzed at the certified laboratory were logged on the COC sheet provided by the laboratory. The same information provided on the sample labels (site name, sample location, date, time, and analysis to be performed) is also noted on the COC form. Each person relinquishing custody of the sample set signs the COC form indicating the date and time of the transfer to the recipient. A copy of the COC follows the samples or their extracts throughout the laboratory to aid the analyst in identifying the samples and to assure analysis within holding times.

Copies of the COC documentation are included with the laboratory results in Appendix B of this report.



Date: 07/06/2011

Laboratory Results

George Converse Western Geo-Engineers 1386 East Beamer St. Woodland, CA 95776

Subject: 2 Water Samples Project Name: DP793 Project Number: T1/RS05

Dear Mr. Converse,

Chemical analysis of the samples referenced above has been completed. Summaries of the data are contained on the following pages. Sample(s) were received under documented chain-of-custody. US EPA protocols for sample storage and preservation were followed. Testing procedures comply with the 2003 NELAC standard. All soil samples are reported on a total weight (wet weight) basis unless noted otherwise in the case narrative. Laboratory results relate only to the samples tested. This report may be freely reproduced in full, but may only be reproduced in part with the express permission of Kiff Analytical, LLC. Kiff Analytical, LLC is certified by the State of California under the National Environmental Laboratory Accreditation Program (NELAP), lab # 08263CA. If you have any questions regarding procedures or results, please call me at 530-297-4800.

Sincerely,



Project Name: **DP793** Project Number: **T1/RS05** Report Number: 77972

Date: 07/06/2011

Sample: RS05 Lab Number: 77972-01 Matrix: Water

Sample Date :06/29/2011

Sample Date :06/29/2011		Method			
Parameter	Measured Value	Reporting Limit	Units	Analysis Method	Date/Time Analyzed
Benzene	99	0.90	ug/L	EPA 8260B	07/01/11 03:09
Toluene	55	0.90	ug/L	EPA 8260B	07/01/11 03:09
Ethylbenzene	11	0.90	ug/L	EPA 8260B	07/01/11 03:09
Total Xylenes	130	0.90	ug/L	EPA 8260B	07/01/11 03:09
Methyl-t-butyl ether (MTBE)	1.3	0.90	ug/L	EPA 8260B	07/01/11 03:09
TPH as Gasoline	1600	90	ug/L	EPA 8260B	07/01/11 03:09
1,2-Dichloroethane-d4 (Surr) Toluene - d8 (Surr)	90.2 99.2		% Recovery % Recovery	EPA 8260B EPA 8260B	07/01/11 03:09 07/01/11 03:09

Sample: T1 Matrix: Water Lab Number : 77972-02

Sample Date :06/29/2011

Parameter	Measured Value	Method Reporting Limit	Units	Analysis Method	Date/Time Analyzed
Benzene	500	1.5	ug/L	EPA 8260B	07/06/11 03:27
Toluene	300	1.5	ug/L	EPA 8260B	07/06/11 03:27
Ethylbenzene	65	1.5	ug/L	EPA 8260B	07/06/11 03:27
Total Xylenes	520	1.5	ug/L	EPA 8260B	07/06/11 03:27
Methyl-t-butyl ether (MTBE)	2.8	1.5	ug/L	EPA 8260B	07/06/11 03:27
TPH as Gasoline	3500	150	ug/L	EPA 8260B	07/06/11 03:27
1,2-Dichloroethane-d4 (Surr) Toluene - d8 (Surr)	104 101		% Recovery % Recovery	EPA 8260B EPA 8260B	07/06/11 03:27 07/06/11 03:27

Date: 07/06/2011

QC Report : Method Blank Data

Project Name: **DP793**

Project Number: T1/RS05

	Measured	Method Reportin	a	Analysis	Date
Parameter	Value	Limit	Units	Method	Analyzed
Benzene	< 0.50	0.50	ug/L	EPA 8260B	06/30/2011
Ethylbenzene	< 0.50	0.50	ug/L	EPA 8260B	06/30/2011
Toluene	< 0.50	0.50	ug/L	EPA 8260B	06/30/2011
Total Xylenes	< 0.50	0.50	ug/L	EPA 8260B	06/30/2011
MethyI-t-butyI ether (MTBE)	< 0.50	0.50	ug/L	EPA 8260B	06/30/2011
TPH as Gasoline	< 50	50	ug/L	EPA 8260B	06/30/2011
1,2-Dichloroethane-d4 (Surr)	95.9		%	EPA 8260B	06/30/2011
Toluene - d8 (Surr)	102		%	EPA 8260B	06/30/2011
Benzene	< 0.50	0.50	ug/L	EPA 8260B	07/05/2011
Ethylbenzene	< 0.50	0.50	ug/L	EPA 8260B	07/05/2011
Toluene	< 0.50	0.50	ug/L	EPA 8260B	07/05/2011
Total Xylenes	< 0.50	0.50	ug/L	EPA 8260B	07/05/2011
MethyI-t-butyI ether (MTBE)	< 0.50	0.50	ug/L	EPA 8260B	07/05/2011
TPH as Gasoline	< 50	50	ug/L	EPA 8260B	07/05/2011
1,2-Dichloroethane-d4 (Surr)	101		%	EPA 8260B	07/05/2011
Toluene - d8 (Surr)	99.7		%	EPA 8260B	07/05/2011

	Method	İ		
Measured	Reporti	ng	Analysis	Date
Value	Limit	Units	Method	Analyzed
		Measured Reporti	Method Measured Reporting Value Limit Units	Measured Reporting Analysis

Date: 07/06/2011

Project Name : DP793
Project Number : T1/RS05

QC Report : Matrix Spike/ Matrix Spike Duplicate

Parameter	Spiked Sample	Sample Value	Spike Level	Spike Dup. Level	Spiked Sample Value	Duplicate Spike Sample Value	e ed Units	Analysis Method	Date Analyzed	Percent	Duplicat Spiked Sample Percent Recov.		Spiked Sample Percent Recov. Limit	Relative Percent Diff. Limit
Benzene														
	77982-13	<0.50	39.8	39.7	39.2	39.3	ug/L	EPA 8260B	7/6/11	98.5	99.0	0.571	80-120	25
Ethylbenzene														
	77982-13	<0.50	39.8	39.7	40.6	40.3	ug/L	EPA 8260B	7/6/11	102	102	0.546	80-120	25
Methyl-t-butyl e	ther													
5 44 7 1	77982-13	<0.50	40.0	39.9	38.4	40.6	ug/L	EPA 8260B	7/6/11	96.0	102	5.80	69.7-121	25
P + M Xylene														
T-1	77982-13	<0.50	39.8	39.7	39.0	38.6	ug/L	EPA 8260B	7/6/11	98.1	97.2	0.847	76.8-120	25
Toluene	77000 40	.0.50		00.7	00.0	00.7		5D4 0000D	7/0///	400	100	0.404	00.400	0.5
	77982-13	<0.50	39.8	39.7	39.8	39.7	ug/L	EPA 8260B	7/6/11	100	100	0.134	80-120	25
Benzene														
	77929-04	< 0.50	39.9	39.4	39.9	38.6	ug/L	EPA 8260B	7/1/11	99.9	97.9	2.02	80-120	25
Ethylbenzene	7,020 01	0.00	00.0	0011	00.0	00.0	ug, _	217(02008	.,.,.	00.0	0.10	2.02	00 120	
·	77929-04	<0.50	39.9	39.4	41.5	40.5	ug/L	EPA 8260B	7/1/11	104	103	1.01	80-120	25
Methyl-t-butyl e	ther						J							
	77929-04	<0.50	40.1	39.6	39.1	37.9	ug/L	EPA 8260B	7/1/11	97.4	95.7	1.76	69.7-121	25
P + M Xylene							-							
	77929-04	<0.50	39.9	39.4	39.3	38.4	ug/L	EPA 8260B	7/1/11	98.5	97.5	1.02	76.8-120	25

Date: 07/06/2011

Project Name : **DP793**

Project Number: T1/RS05

QC Report : Matrix Spike/ Matrix Spike Duplicate

Parameter	Spiked Sample	Sample Value	Spike Level	Spike Dup. Level	Spiked Sample Value	Duplicate Spike Sample Value		Analysis Method	Date Analyzed	Percent		Relative	Spiked Sample Percent Recov. Limit	Relative Percent Diff. Limit
Toluene														
	77929-04	<0.50	39.9	39.4	40.1	39.3	ug/L	EPA 8260B	7/1/11	100	99.9	0.663	80-120	25

Date: 07/06/2011

Project Name : DP793
Project Number : T1/RS05

QC Report : Laboratory Control Sample (LCS)

Parameter	Spike Level	Units	Analysis Method	Date Analyzed	LCS Percent Recov.	LCS Percent Recov. Limit	
Benzene	40.0	ug/L	EPA 8260B	6/30/11	98.3	80-120	
Ethylbenzene	40.0	ug/L	EPA 8260B	6/30/11	107	80-120	
Methyl-t-butyl ether	40.2	ug/L	EPA 8260B	6/30/11	98.3	69.7-121	
P + M Xylene	40.0	ug/L	EPA 8260B	6/30/11	98.8	76.8-120	
Toluene	40.0	ug/L	EPA 8260B	6/30/11	102	80-120	
Benzene	40.0	ug/L	EPA 8260B	7/5/11	98.1	80-120	
Ethylbenzene	40.0	ug/L	EPA 8260B	7/5/11	103	80-120	
Methyl-t-butyl ether	40.2	ug/L	EPA 8260B	7/5/11	96.6	69.7-121	
P + M Xylene	40.0	ug/L	EPA 8260B	7/5/11	98.1	76.8-120	
Toluene	40.0	ug/L	EPA 8260B	7/5/11	98.9	80-120	

Project Contact (Hardeppy or PDF Congary / Address: / 1386 E WEGE (Lineshie) Phone Number 520 668 5	2795 2nd Davis, C. Lab: 53 Fax: 53	d Street, A 95618 0.297.48 30.297.48	Suite 900 802	30	0									SRG	3#/L	_ab f	10.		- 1	-	79	7	2			-						Pag	je	-	1	of	
Project Contact (Hardeppy or PDF To): California EDF Report? Yes No										Chain-of-Custody Record and Analysis Request																											
Company / Address: / /386 E	3	Sar	Sampling Company Log Code:										T	Analysis Request TAT																							
Phone Number: 530 668 5300					⊵ Global ID:														l m								CIR	CLE	MET	нов	<u> </u>					□ I2 hr	
Fax Number:					EDF Deliverable To (Email Address):													A 8260	(B)																$_{\sqcap}$		
Project #: P.O. #: 71/ 805		Bill	Bill to: Paid Ch # 9566 Sampler Print Name: Cerse Concerce Sampler Signature: Samp														TBA) (EP	(FPA 82	A 8260F		<u> </u>	g Water)				200.7 / 6010)		ļ						□ 24 hr	For Lab Use Only		
Project Name:			Sar	mple	er Pi	rint f	Name	Ca	150	, <u>(</u>	on	er	ee						TAME,	Ę) (E	() ()	8260	rinkin			910)	(EPA	(1)							╸┃	ab U
DP 743			Sar	Sampler Signature:									8260B)			, ETBE,	A HOT	1 2 FD	PA 826	ist (EPA	524.2 D	15M)	8015M)	00.7 / 60	Vi,Pb,Zn)	470/74	(0109)					4	48hr	ForL			
Project Address:	Sam	pling	Container Preservative Matrix										 a	908	alo :	+	\ \ \ \ \ \ \ \ \ \ \ \ \ \ \ \ \ \ \	ons (E	FILE	(EPA	PA 80	(EPA	PA 2	Cd,Cr,	1/7	7.00	ပြ						ì				
Ochland	-		40 ml VOA	o o												MTBE @ 0.5 ppb (EPA	BTEX (EPA 8260B)	TPH Gas (FPA 8260B)	5 Oxygenates (MTBE, DIPE, ETBE, TAME, TBA) (EPA 8260B)	7 Oxygenates (5 oxy + FtOH MeOH) (FPA 8260B)	lead Scav (1.2 DCA & 1.2 EDB) (EPA 8260B)	Volatile Halocarbons (EPA 8260B)	Volatile Organics Full List (EPA 8260B)	Volatile Organics (EPA 524.2 Drinking Water)	TPH as Diesel (EPA 8015M)	TPH as Motor Oil (EPA 8015M)	CAM 17 Metals (EPA 200.7 / 6010)	5 Waste Oil Metals (Cd,Cr,Ni,Pb,Zn) (EPA	Mercury (EPA 245.1 / 7470 / 7471)	Total Lead (EPA 200.7 / 6010)	W.E.T. Lead (STLC)					72hr √	ı
Sample Designation	Date	Time	40 ml	Sleev	Poly	Glass	Tedlar	모	Ś	None		,	Water	Soil	Ąi	ATBE	3TEX	HE) l sk o	Ö	S ped	/olatile	/olatile	/olatile	PHas	PHas	AM 1	Waste	Aercur	otal	V.E.T.					Q /	Ì
RS05	6-29-11			Ť				ķ	1	<u> </u>			X	<u> </u>		Τ̈́	\neg			<u> </u>	+-	1	ť		_	Ĺ	Ĭ	r.	_	<u> </u>	>	T			\forall	49	
TI	5	12:29	5					ζ			П		5			Ì	5	1>	,		1								Г	1					1	5	DZ_
																Τ	T	T																	T		
																																			1		
																																			T		
		,																																			
				L.				┵	\perp		Ш																								T		
																																			Т		
	ļ							┸																													
				L																															T		
Relinquished by:		Date 6-30-	-//		Tim 9/3		Rece	ived b	y:								_	Re	emark	(S:	\$	19:	<u>س</u>	P	rid	L.	×ίΜ	۲	cl	rec	Ł	95	ilele L	2			
Relingdished by:		Date			Tim	e	Rece	ived b	y:									1			C	n	0	930	U	- Y	nη	S	00	301	10	924	L				
Relinquished by:		Date)O(1		Tim	e	Rece	ived b	y La	abora	tory:	$\frac{C}{C}$			1	Ki	AC us		h.,	_ /	,																
Distribution: White - Lab; Pink - Originator		003	Ш		וויי	5	<u>'V(</u>	<u> </u>	w	evi	L	XP)e		41	4	77	nci	4/	11(0	4				_													

Rev: 060409



SAMPLE RECEIPT CHECKLIST

RECEIVER	
m 45	
Initials	

SRG#:	7972	Date: 0	630/I
Project ID: DP	193		
Method of Receipt:	Courier	Over-the-counter	Shipper
COC Inspection Is COC present? Custody seals on shipping container? Is COC Signed by Relinquisher? Is sampler name legibly indicated on COC Is analysis or hold requested for all sample Is the turnaround time indicated on COC? Is COC free of whiteout and uninitialed creating to the content of the content o	es No ? s	☐ Yes☐ Intact Dated? ☐ Yes☐ Yes☐ Yes☐ Yes☐ Yes☐ Yes☐ Yes☐ Ye	No Broken Not present N/A No
Are preservatives correct for analyses requ Are samples within holding time for analyse Are the correct sample containers used for Is there sufficient sample to perform testing Does any sample contain product, have stre Receipt Details Matrix Container type	water, air or carbon or damaged? , on sample contain ested? ses requested? the analyses requested? ong odor or are other.	Date/Time Land Intact C lists absent sample(s) n? Yes Yes Yes, on COO Yes	Broken Not present No, Extra sample(s) present No
Matrix Container type Matrix Container type Date and Time Sample Put into Temp Store		# of containers received # of containers received # 3Dl(Time:	315
Quicklog Are the Sample ID's indicated: If Sample ID's are listed on both COC and Is the Project ID indicated: If project ID is listed on both COC and con Are the sample collection dates indicated: If collection dates are listed on both COC a Are the sample collection times indicated: If collection times are listed on both COC a	containers, do they COC	nple container(s) On match? X Yes No On sample container(s) hey all match? Yes On sample container(s)	No
COMMENTS:			
	* 40. ·		
	1597-Mid.		
		· · · · · · · · · · · · · · · · · · ·	
10 (8)			

APPENDIX B.

Alameda County Health Correspondence

ALAMEDA COUNTY HEALTH CARE SERVICES AGENCY



ALEX BRISCOE, Director

ENVIRONMENTAL HEALTH SERVICES ENVIRONMENTAL PROTECTION 1131 Harbor Bay Parkway, Suite 250 Alameda, CA 94502-6577 (510) 567-6700 FAX (510) 337-9335

July 11, 2011

Mr. William Thompson Desert Petroleum 3781 Telegraph Road Ventura, CA 93003-3420 Mr. Kin Man Li et al. P.O. Box 348 Oakland, CA 94604

Mr. Tony Razi 3609 East 14th Street Oakland, CA 94601 Jason Golpad & Mojtaba Karimabadi c/o Matt Haley 1633 San Pablo Avenue Oakland, CA 94608

Subject: Rejection of Natural Attenuation Work Plan for Fuel Leak Case No. RO0000429 and GeoTracker Global ID T0600100158, Desert Petroleum Site DP793, 4035 Park Boulevard, Oakland, CA 94602

Dear Mr. Thompson, Li, Razi, and Haley:

Alameda County Environmental Health (ACEH) staff has reviewed the case file for the above referenced fuel leak case including the most recently submitted document entitled, "Work Plan, Natural Attenuation Soil Sampling," dated June 8, 2011 and received by ACEH on June 23, 2011. The Work Plan, which was prepared on your behalf by Western Geo-Engineers, proposes advancing four soil borings within two feet of soil borings previously advanced in 2004. The Work Plan indicates that the purpose of the soil borings is to verify the degree of natural attenuation.

The document entitled, "Work Plan Natural Attenuation Soil Sampling," dated June 8, 2011 and the proposed scope of work was not requested by ACEH. We do not believe this work is justified, particularly given the long history of lack of planning, lack of compliance, and extended delays on implementing remediation for this case. If the natural attenuation sampling is performed, the work will be done without ACEH approval and should not be reimbursed by the UST Cleanup Fund.

Although some natural attenuation can be expected to occur over a seven year period, advancing soil borings in the same locations as borings advanced seven years ago does not appear to provide sufficient information to justify further delaying excavation. This release occurred more than 20 years ago. A review of groundwater monitoring results indicates that groundwater concentrations in several wells have increased between 2004 and 2011. Natural attenuation does not appear to be a viable alternative for this site.

In a Notice to Comply dated September 8, 2010, ACEH notified you that this site is out of compliance with directives from this agency and requested that the proposed excavation be implemented in accordance with a Compliance Schedule provided in the September 8, 2010 correspondence. The Compliance Schedule and the progress made to date are noted below:

Responsible Parties RO0000429 July 11, 2011 Page 2

COMPLIANCE SCHEDULE

In correspondence dated, September 8, 2010, ACEH provided a list of actions with due dates that must be implemented to return the site to compliance:

- November 18, 2010 Resume groundwater extraction from well RS-5
- November 30, 2010 Complete permitting process for excavation and submit a schedule for ACEH review for planning and implementing excavation with excavation start date no later than May 30, 2011
- December 6, 2010 Begin construction of treatment compound for intercept trench
- January 6, 2011 Treatment compound operational

PROGRESS ON COMPLIANCE SCHEDULE

The following is a summary of the progress to date on the actions required in the Compliance Schedule:

1. Resume Groundwater Extraction from Well RS-5.

Requested Date: November 18, 2010

Actual Date: April 6, 2011

Without ACEH concurrence or approval, pumping of on-site well RS-5 was suspended and the submersible pump, pump controller, and water totalizing meter removed from the site. Pumping from RS-5 had influenced off-site water levels and may have been effective in reducing off-site impacts. The equipment was reinstalled and pumping from well RS-5 was resumed on April 6, 2011.

2. Complete Permitting Process for Excavation and Submit a Schedule for ACEH Review for Planning and Implementing Excavation with Excavation Start Date No Later than May 30, 2011

Requested Date: November 30, 2010

Actual Date: Not completed

Excavation of soils in the source area was proposed in a Work Plan dated February 13, 2006 and approved by ACEH in correspondence dated April 4, 2006. Since 2006, the plans for excavation have been modified in response to alternate proposals from Western Geo-Engineers, ACEH technical comments, and comments from concerned members of the public. However, excavation has not been implemented to date. Most recently, the remedial excavation was scheduled to begin in August 2010 but was postponed apparently because funds were not available. Due to the long-term and repeated delays in proceeding with excavation, this fuel leak case is currently out of compliance with directives from this agency. In order to avoid the repeated delays over the past two years that have occurred in proceeding with excavation, we requested that permitting for the excavation be completed by November 30, 2010 with an excavation start date no later than May 31, 2011. The permitting

Responsible Parties RO0000429 July 11, 2011 Page 3

> process is not complete and this case is out of compliance. You must complete the permitting process and undertake the proposed excavation as soon as possible.

Treatment Compound Operational

Requested Date: January 6, 2011

Actual Date: April 6, 2011

The treatment compound became operational on April 6, 2011.

This site remains out of compliance with directives from this agency. You are required to complete the permitting and undertake the proposed excavation as soon as possible. If you have any questions, please call me at (510) 567-6791 or send me an electronic mail message at jerry.wickham@acgov.org.

Sincerely,

or©ochenáckom xorúlá-x-délá olnocu or úlyx-deláa olnocu (yorbon xoru) (fielá √a Adhílí xibùbo x-beolíc xiùochená olnocu u uùol a-fibò ùyçé orùex Jeny Widsham

Jerry Wickham, California PG 3766, CEG 1177, and CHG 297

Senior Hazardous Materials Specialist

Attachment: Responsible Party(ies) Legal Requirements/Obligations

Enclosure: ACEH Electronic Report Upload (ftp) Instructions

cc: Leroy Griffin, Oakland Fire Department, 250 Frank H. Ogawa Plaza, Ste. 3341, Oakland, CA 94612-2032 2032 (Sent via E-mail to: lgriffin@oaklandnet.com)

Sunil Ramdass, State Water Resources Control Board, 1001 I Street, Sacramento, CA 94244 (Sent via E-mail to: Sramdass@waterboard.ca.gov)

George Converse, Western Geo-Engineers, 1386 Beamer Street, Woodland, CA 95776 (Sent via E-mail to: wege@cal.net)

Robert Gray, Glenview Neighborhood Association, 1970 Broadway, Suite 1200, Oakland, CA 94612 (Sent via E-mail to: r gray40@sbcglobal.net)

Robert Roat, Glenview Neighborhood Association (Sent via E-mail to: broat@earthlink.net)

Michael Gabriel, Glenview Neighborhood Association, 4200 Park Boulevard, Box 111 Oakland, CA 94602

Derrick Williams, 4032 Brighton Avenue, Oakland, CA 94602

Donna Drogos, ACEH (Sent via E-mail to: donna.drogos@acgov.org) Jerry Wickham, ACEH (Sent via E-mail to: jerry.wickham@acgov.org)

GeoTracker, eFile

Attachment 1

Responsible Party(ies) Legal Requirements / Obligations

REPORT REQUESTS

These reports are being requested pursuant to California Health and Safety Code Section 25296.10. 23 CCR Sections 2652 through 2654, and 2721 through 2728 outline the responsibilities of a responsible party in response to an unauthorized release from a petroleum UST system, and require your compliance with this request.

ELECTRONIC SUBMITTAL OF REPORTS

ACEH's Environmental Cleanup Oversight Programs (LOP and SLIC) require submission of reports in electronic form. The electronic copy replaces paper copies and is expected to be used for all public information requests, regulatory review, and compliance/enforcement activities. Instructions for submission of electronic documents to the Alameda County Environmental Cleanup Oversight Program FTP site are provided on the attached "Electronic Report Upload Instructions." Submission of reports to the Alameda County FTP site is an addition to existing requirements for electronic submittal of information to the State Water Resources Control Board (SWRCB) GeoTracker website. In September 2004, the SWRCB adopted regulations that require electronic submittal of information for all groundwater cleanup programs. For several years, responsible parties for cleanup of leaks from underground storage tanks (USTs) have been required to submit groundwater analytical data, surveyed locations of monitoring wells, and other data to the GeoTracker database over the Internet. Beginning July 1, 2005, these same reporting requirements were added to Spills, Leaks, Investigations, and Cleanup (SLIC) sites. Beginning July 1, 2005, electronic submittal of a complete copy of all reports for all sites is required in GeoTracker (in PDF format). Please visit the **SWRCB** website more information these requirements (http://www.waterboards.ca.gov/water_issues/programs/ust/electronic_submittal/).

PERJURY STATEMENT

All work plans, technical reports, or technical documents submitted to ACEH must be accompanied by a cover letter from the responsible party that states, at a minimum, the following: "I declare, under penalty of perjury, that the information and/or recommendations contained in the attached document or report is true and correct to the best of my knowledge." This letter must be signed by an officer or legally authorized representative of your company. Please include a cover letter satisfying these requirements with all future reports and technical documents submitted for this fuel leak case.

PROFESSIONAL CERTIFICATION & CONCLUSIONS/RECOMMENDATIONS

The California Business and Professions Code (Sections 6735, 6835, and 7835.1) requires that work plans and technical or implementation reports containing geologic or engineering evaluations and/or judgments be performed under the direction of an appropriately registered or certified professional. For your submittal to be considered a valid technical report, you are to present site specific data, data interpretations, and recommendations prepared by an appropriately licensed professional and include the professional registration stamp, signature, and statement of professional certification. Please ensure all that all technical reports submitted for this fuel leak case meet this requirement.

UNDERGROUND STORAGE TANK CLEANUP FUND

Please note that delays in investigation, later reports, or enforcement actions may result in your becoming ineligible to receive grant money from the state's Underground Storage Tank Cleanup Fund (Senate Bill 2004) to reimburse you for the cost of cleanup.

AGENCY OVERSIGHT

If it appears as though significant delays are occurring or reports are not submitted as requested, we will consider referring your case to the Regional Board or other appropriate agency, including the County District Attorney, for possible enforcement actions. California Health and Safety Code, Section 25299.76 authorizes enforcement including administrative action or monetary penalties of up to \$10,000 per day for each day of violation.

Alameda County Environmental Cleanup Oversight Programs (LOP and SLIC)

REVISION DATE: July 20, 2010

ISSUE DATE: July 5, 2005

PREVIOUS REVISIONS: October 31, 2005; December 16, 2005; March 27, 2009; July 8, 2010

SECTION: Miscellaneous Administrative Topics & Procedures

SUBJECT: Electronic Report Upload (ftp) Instructions

The Alameda County Environmental Cleanup Oversight Programs (LOP and SLIC) require submission of all reports in electronic form to the county's ftp site. Paper copies of reports will no longer be accepted. The electronic copy replaces the paper copy and will be used for all public information requests, regulatory review, and compliance/enforcement activities.

REQUIREMENTS

- Please do not submit reports as attachments to electronic mail.
- Entire report including cover letter must be submitted to the ftp site as a single portable document format (PDF) with no password protection.
- It is preferable that reports be converted to PDF format from their original format, (e.g., Microsoft Word) rather than scanned.
- Signature pages and perjury statements must be included and have either original or electronic signature.
- Do not password protect the document. Once indexed and inserted into the correct electronic case file, the document will be secured in compliance with the County's current security standards and a password. Documents with password protection will not be accepted.
- Each page in the PDF document should be rotated in the direction that will make it easiest to read on a computer monitor.
- Reports must be named and saved using the following naming convention:

RO#_Report Name_Year-Month-Date (e.g., RO#5555_WorkPlan_2005-06-14)

Submission Instructions

- 1) Obtain User Name and Password
 - a) Contact the Alameda County Environmental Health Department to obtain a User Name and Password to upload files to the ftp site.
 - i) Send an e-mail to deh.loptoxic@acgov.org
 - b) In the subject line of your request, be sure to include "ftp PASSWORD REQUEST" and in the body of your request, include the Contact Information, Site Addresses, and the Case Numbers (RO# available in Geotracker) you will be posting for.
- 2) Upload Files to the ftp Site
 - a) Using Internet Explorer (IE4+), go to ftp://alcoftp1.acgov.org
 - (i) Note: Netscape, Safari, and Firefox browsers will not open the FTP site as they are NOT being supported at this time.
 - b) Click on Page located on the Command bar on upper right side of window, and then scroll down to Open FTP Site in Windows Explorer.
 - c) Enter your User Name and Password. (Note: Both are Case Sensitive.)
 - d) Open "My Computer" on your computer and navigate to the file(s) you wish to upload to the ftp site.
 - e) With both "My Computer" and the ftp site open in separate windows, drag and drop the file(s) from "My Computer" to the ftp window.
- 3) Send E-mail Notifications to the Environmental Cleanup Oversight Programs
 - a) Send email to deh.loptoxic@acgov.org notify us that you have placed a report on our ftp site.
 - b) Copy your Caseworker on the e-mail. Your Caseworker's e-mail address is the entire first name then a period and entire last name @acgov.org. (e.g., firstname.lastname@acgov.org)
 - c) The subject line of the e-mail must start with the RO# followed by **Report Upload**. (e.g., Subject: RO1234 Report Upload) If site is a new case without an RO#, use the street address instead.
 - d) If your document meets the above requirements and you follow the submission instructions, you will receive a notification by email indicating that your document was successfully uploaded to the ftp site.