

5900 Hollis Street, Suite A Emeryville, California 94608

Telephone: (510) 420-0700 www.CRAworld.com

Fax: (510) 420-9170

-	A B		4.5	
TR	AN	151	V	

DATE:	Īune [‡]	5, 2015 REFERENCE No.: 240897
DAIL.	June	PROJECT NAME: 4411 Foothill Boulevard, Oakland
To	Louerr	
To:		Wickham
		eda County Environmental Health RECEIVED
	-	Harbor Bay Parkway, Suite 250 By Alameda County Environmental Health 3:22 pm, Jun 05, 2
	Alam	eda, California 94502-6577
Please find	d enclos	ed:
Sent via:		☐ Mail ☐ Same Day Courier ☐ Overnight Courier ☐ Other GeoTracker and Alameda County FTP
QUAN	TITY	DESCRIPTION
1		Subsurface Investigation Report
	Requeste Your Us	
	ve any o	questions regarding the contents of this document, please call the CRA project manager (510) 420-3319 or the Shell program manager Perry Pineda at (425) 413-1164.
Copy to:		Perry Pineda, Shell Oil Products US (electronic copy) Laura Wong, Phua Management (property owner representative) (electronic copy) Jasleen and Kamaljit Assi, 6562 Graham Avenue, Newark, California 94560-3713
		Peter Schaefer Signed: Aufu Schaefer ondence File



Shell Oil Products US

Mr. Jerry Wickham Alameda County Environmental Health 1131 Harbor Bay Parkway, Suite 250 Alameda, California 94502-6577 Soil and Groundwater Focus Delivery Group 20945 S. Wilmington Avenue Carson, CA 90810 Tel (425) 413 1164 Fax (425) 413 0988 Email perry.pineda@shell.com Internet http://www.shell.com

Re: 4411 Foothill Boulevard

Oakland, California SAP Code 135686 Incident No. 98995746

ACEH Case No. RO0000415

Dear Mr. Wickham:

The attached document is provided for your review and comment. Upon information and belief, I declare, under penalty of perjury, that the information contained in the attached document is true and correct.

As always, please feel free to contact me directly at (425) 413-1164 with any questions or concerns.

Sincerely, Shell Oil Products US

BAL

Perry Pineda

Senior Environmental Program Manager



SUBSURFACE INVESTIGATION REPORT

FORMER SHELL SERVICE STATION 4411 FOOTHILL BOULEVARD OAKLAND, CALIFORNIA

SAP CODE 135686 INCIDENT NO. 98995746 AGENCY NO. RO0000415

> Prepared by: Conestoga-Rovers & Associates

5900 Hollis Street, Suite A Emeryville, California U.S.A. 94608

Office: (510) 420-0700 Fax: (510) 420-9170

web: http://www.CRAworld.com

JUNE 5, 2015 REF. NO. 240897 (31) This report is printed on recycled paper.

TABLE OF CONTENTS

		<u> </u>	<u>Page</u>
EXEC	UTIVE SUN	MMARY	i
1.0	INTRODU	JCTION	1
2.0	INVESTIC	GATION ACTIVITIES	1
	2.1	PERMIT	1
	2.2	FIELD DATES	
	2.3	DRILLING COMPANY	2
	2.4	CRA PERSONNEL	2
	2.5	DRILLING METHOD	2
	2.6	NUMBER OF PROBES.	2
	2.7	VAPOR PROBE MATERIALS	2
	2.8	SCREENED INTERVALS	2
	2.9	SOIL VAPOR SAMPLING PROCEDURE	2
	2.10	SOIL VAPOR SAMPLING ANALYSES	
	2.11	WASTE DISPOSAL	3
3.0	FINDING	'S	3
	3.1	SOIL VAPOR	
	3.2	LEAK TESTING	
4.0	CONCLU	SIONS	4
5.0	RECOMM	MENDATIONS	4

<u>LIST OF FIGURES</u> (Following Text)

FIGURE 1 VICINITY MAP

FIGURE 2 SOIL VAPOR CONCENTRATION MAP

LIST OF TABLES (Following Text)

TABLE 1 HISTORICAL SOIL VAPOR ANALYTICAL DATA

LIST OF APPENDICES

APPENDIX A PERMIT

APPENDIX B BORING LOGS

APPENDIX C CERTIFIED ANALYTICAL REPORT

EXECUTIVE SUMMARY

- Four off-site soil vapor probes (V-13 through V-16) were installed.
- Due to water in probe V-15, we were unable to collect a sample.
- No COCs were detected in any soil vapor samples at concentrations exceeding RWQCB ESLs, with the exception of $830,000 \,\mu\text{g/m}^3$ TPHg in the sample collected from probe V-16.
- Benzene, ethylbenzene, and naphthalene were not detected in the soil vapor, which demonstrates that the site meets SWRCB Low-Threat Closure Policy media-specific soil vapor criteria.
- Based on these soil vapor results, no additional off-site investigation is recommended. CRA recommends completing a site conceptual model.

1.0 INTRODUCTION

Conestoga-Rovers & Associates (CRA) prepared this report on behalf of Equilon Enterprises LLC dba Shell Oil Products US (Shell) to document the recent soil vapor probe installation and sampling. The purpose of the investigation was to assess the potential for soil gas migration to indoor air to the residence at 1724-1728 High Street, Oakland. CRA followed the scope of work and procedures presented in our September 10, 2014 Subsurface Investigation Work Plan, which was approved by Alameda County Environmental Health (ACEH) in their September 23, 2014 letter. ACEH's January 14, 2015 electronic correspondence extended the due date for this report to June 6, 2015.

The site is a former Shell service station located on the southern corner of the intersection of Foothill Boulevard and High Street in Oakland, California (Figure 1). The former station layout included three first-generation underground storage tanks (USTs) (1958 to 1971), three second-generation USTs (1971 to 1984), three third-generation gasoline USTs (1984 to 2002), a waste oil UST (removed 1992), and four product dispensers (removed 2002) as shown on Figure 2. Land use in the vicinity of the site is a mix of commercial and residential, with gasoline service stations occupying the northern and western corners of the intersection. The subject property is currently developed as a strip mall with a variety of commercial and retail uses.

A summary of previous work performed at the site and additional background information is presented in CRA's September 10, 2014 work plan and is not repeated herein.

2.0 INVESTIGATION ACTIVITIES

2.1 PERMIT

CRA obtained a drilling permit from Alameda County Public Works Agency (Appendix A).

2.2 FIELD DATES

April 14, 2015 (soil vapor probe installation) and April 27, 2015 (soil vapor probe sampling).

2.3 DRILLING COMPANY

National Exploration, Wells, & Pumps.

2.4 <u>CRA PERSONNEL</u>

Geologist Belew Yifru directed the probe installation working under the supervision of California Professional Geologist Peter Schaefer.

2.5 DRILLING METHOD

Hand auger.

2.6 NUMBER OF PROBES

CRA installed four soil vapor probes (V-13 through V-16). The probe specifications and soil types encountered are described on the boring logs contained in Appendix B. The probe locations are shown on Figure 2.

2.7 VAPOR PROBE MATERIALS

CRA constructed the vapor probes using ¼-inch diameter Teflon® tubing attached to a 1-inch length plastic screen implant and #2/12 Monterey sand filter pack. Probe diagrams are provided with boring logs in Appendix B.

2.8 SCREENED INTERVALS

4.9 to 5.0 feet below grade.

2.9 SOIL VAPOR SAMPLING PROCEDURE

Prior to sampling, CRA purged at least three tubing volumes of air from each vapor probe using a vacuum pump. Immediately after purging, CRA collected a soil vapor sample using a laboratory-supplied Tedlar[®] bag. During sampling, CRA connected the Teflon[®] tubing for each vapor probe to a lung box containing the Tedlar[®] bag, and the

lung box chamber was connected to the vacuum pump. CRA then drew the sample into the Tedlar[®] bag by reducing the pressure in the lung box with the vacuum pump. Each sample was labeled, documented on a chain-of-custody, and submitted to Calscience Environmental Laboratories, Inc. of Garden Grove, California for analysis within 72 hours.

To check the system for leaks, CRA placed a containment unit (or shroud) over the soil vapor probe surface casing and sampling manifold. Prior to soil vapor probe purging, CRA introduced helium into the containment unit to obtain a minimum 50 percent (%) helium content level. CRA confirmed the helium content within the containment unit using a helium meter. The helium meter readings are presented in Section 3.2. All samples were analyzed by the laboratory for helium, and CRA presents the results in Section 3.2 and on Table 1.

Due to water in probe V-15, we were unable to collect a sample.

2.10 <u>SOIL VAPOR SAMPLING ANALYSES</u>

Soil vapor samples were analyzed for total petroleum hydrocarbons as gasoline (TPHg) by EPA Method TO-3 (modified); benzene, toluene, ethylbenzene, and total xylenes (BTEX), and naphthalene by modified EPA Method 8260B; oxygen and argon, carbon dioxide, and methane by ASTM D-1946; and for helium by ASTM D-1946 (M).

2.11 WASTE DISPOSAL

Soil generated during field activities was stored on site in a 55-gallon drum and profiled for disposal. Disposal documentation is pending and will be provided upon request.

3.0 FINDINGS

3.1 SOIL VAPOR

The soil vapor chemical analytical data are summarized in Table 1, and TPHg, BTEX, and naphthalene analytical results are presented on Figure 2. The laboratory analytical report is presented in Appendix C.

3.2 LEAK TESTING

CRA performed leak testing as described above, and helium was not detected in any of the samples. As shown in the following table, the reporting limit for helium (0.0100 percent by volume [%v]) is less than 5% of the concentration detected in the shroud, and the samples are considered valid.

Probe ID	Minimum helium concentration detected in shroud (%v)	Maximum acceptable helium concentration in sample (%v)	Helium concentration in sample (%v)
V-13	54.2	2.71	<0.0100
V-14	51.2	2.56	< 0.0100
V-16	51.9	2.60	<0.0100

The laboratory analytical report for helium is presented in Appendix C, and CRA includes the results on Table 1.

4.0 CONCLUSIONS

TPHg was the only constituent of concern detected in soil vapor samples from probes V-13, V-14, and V-16, at concentrations ranging from 7,600 to 830,000 micrograms per cubic meter. Only the detection in V-16 exceeded the San Francisco Bay Regional Water Quality Control Board (RWQCB) environmental screening level¹.

Because benzene, ethylbenzene, and naphthalene were not detected in the soil vapor, the site meets California State Water Resources Control Board's *Low-Threat Underground Storage Tank Case Closure Policy* media-specific residential soil vapor criteria.

5.0 **RECOMMENDATIONS**

Based on these soil vapor results, no additional off-site investigation is warranted. CRA recommends completing a site conceptual model to compile historical data and identify any data gaps.

240897 (31)

¹ User's Guide: Derivation and Application of Environmental Screening Levels, RWQCB, Interim Final 2013

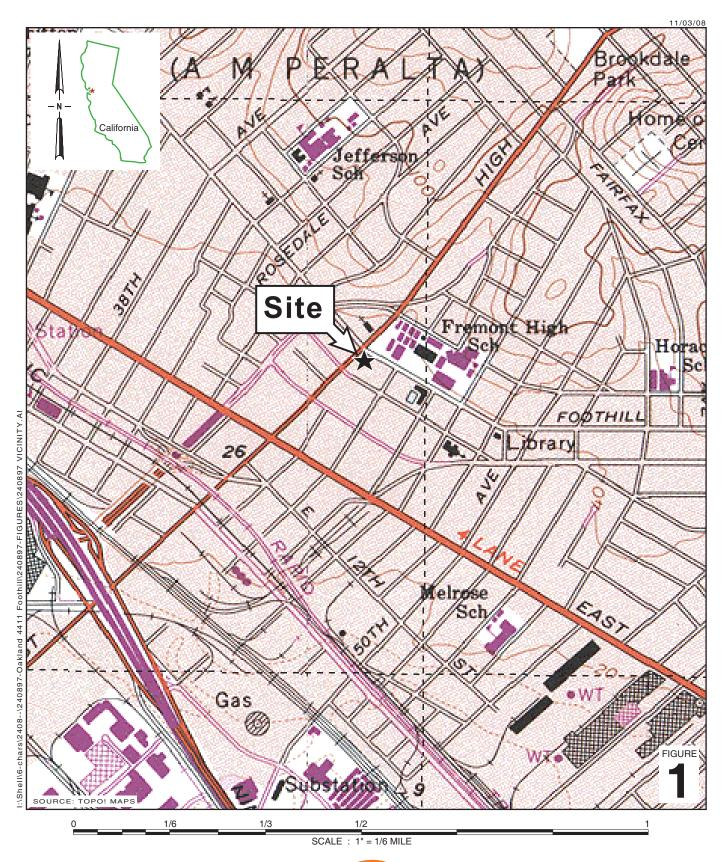
All of Which is Respectfully Submitted, CONESTOGA-ROVERS & ASSOCIATES

Peter Schaefer, CEG, CHG

Aubrey K. Cool, PG



FIGURES

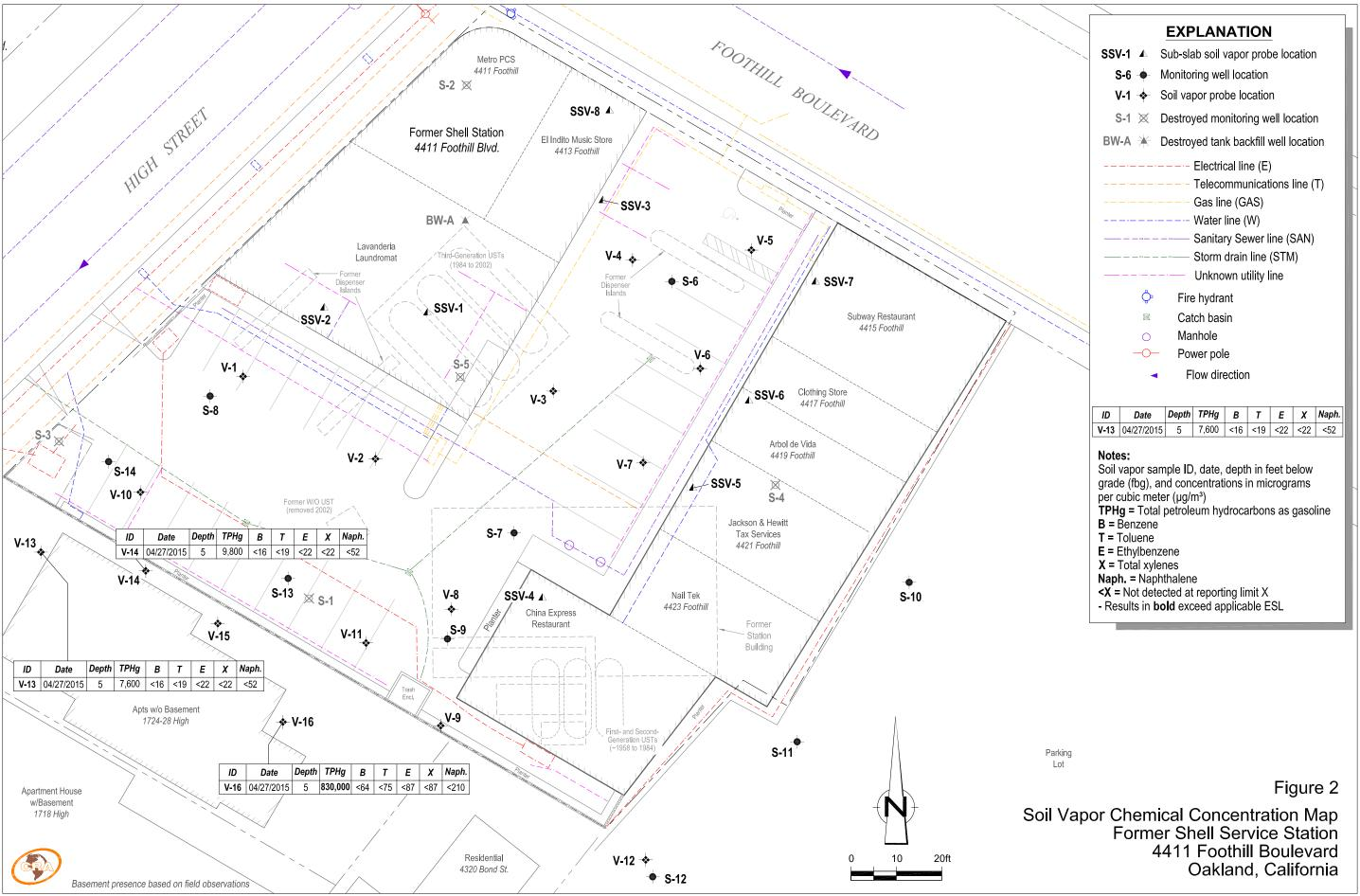


Former Shell Service Station

4411 Foothill Boulevard Oakland, California



Vicinity Map



TABLE

TABLE 1 Page 1 of 5

HISTORICAL SOIL VAPOR ANALYTICAL DATA FORMER SHELL SERVICE STATION 4411 FOOTHILL BOULEVARD, OAKLAND, CALIFORNIA

Sample ID	Depth (fbg)	Date	ТРНд (µg/m³)	Β (μg/m³)	Τ (μg/m³)	Ε (μg/m³)	Χ (μg/m³)	MTBE (µg/m³)	TBA (μg/m³)	Naph- thalene (µg/m³)	Helium (%v)	Methane (%v)	Carbon Dioxide (%v)	Oxygen + Argon (%v)
V-1	4.5-4.8	01/14/2008	16,000,000	<1,200	<1,400	<1,700	<5,000	<5,500	<4,600					
V-1	4.5-4.8	06/26/2008	1,000,000	<160	<190	<220	<220	<180	<610					
V-1	4.5-4.8	10/22/2008	340,000	<45	<53	<61	<120	<51	<170					
V-1	4.5-4.8	04/21/2009 b		58	<38	49	<170				< 0.0100			
V-1	4.5-4.8	05/9/2011 b	<7,000	<16	<19	110	160	<36	<30		<0.0100	< 0.500	16.2	3.01
V-2	4.5-4.8	01/14/2008	15,000,000	9,000	<1,100	20,000	7,700	<4,100	<3,500					
V-2	4.5-4.8	05/22/2008	8,300,000	7,000	2,400	5,600	<1,400	<1,200	<4,000					
V-2	4.5-4.8	10/22/2008	5,000,000 a	8,300	<380	9,800	7,700	<360	<1,200					
V-2	4.5-4.8	04/21/2009 b		7,100	2,900	3,100	<6,100				< 0.0100			
V-2	4.5-4.8	05/9/2011 b	36,000,000	2,400	<940	<1,100	<2,200	<1,800	<1,500		0.0161	< 0.500	14.7	2.30
V-3	4.5-4.8	01/14/2008	20,000,000	3,800	<2,800	<3,300	<9,800	<11,000	<9,100					
V-3	4.5-4.8	05/22/2008	22,000,000	1,600	1,700	<1,300	<1,300	<1,100	<3,700					
V-3	4.5-4.8	10/22/2008	51,000,000 a	4,200	<4,600	<5,200	<10,000	<4,400	<15,000					
V-3	4.5-4.8	04/21/2009 b		25,000	17,000	<8,700	<35,000				0.0205			
V-3	4.5-4.8	05/9/2011 b	66,000,000	8,100	<3,800	<4,300	<8,700	<7,200	<6,100		<0.0100	4.59	13.7	2.14
V-4	4.5-4.8	01/14/2008	1,300,000	<150	<180	<210	<620	<680	<570					
V-4	4.5-4.8	06/26/2008	980,000	<160	<190	<220	<220	<180	<620					
V-4	4.5-4.8	10/22/2008	4,300,000	270	<240	<280	< 560	<230	< 780					
V-4	4.5-4.8	04/21/2009 b		65	<75	360	520				0.0171			
V-4	4.5-4.8	05/9/2011 b	2,700,000	<320	<380	<430	<870	<720	<610		<0.0100	0.964	7.98	2.18
V-5	4.5-4.8	01/14/2008	2,500,000	<290	<340	<400	<1,190	<1,300	<1,100					
V-5	4.5-4.8	05/22/2008	3,300,000	<1,600	3,100	<2,200	<2,200	<1,800	<6,100					
V-5	4.5-4.8	10/22/2008	2,400,000	<340	<400	<460	<920	<380	<1,300					
V-5	4.5-4.8	04/21/2009 b		<64	110	350	510				1.24			
V-5	4.5-4.8	05/9/2011 b	960,000	<130	<150	220	<350	<290	<240		< 0.0100	< 0.500	9.30	3.29

TABLE 1 Page 2 of 5

HISTORICAL SOIL VAPOR ANALYTICAL DATA FORMER SHELL SERVICE STATION 4411 FOOTHILL BOULEVARD, OAKLAND, CALIFORNIA

Sample ID	Depth (fbg)	Date	TPHg (µg/m³)	Β (μg/m³)	Τ (μg/m³)	Ε (μg/m³)	X (μg/m³)	MTBE (μg/m³)	TBA (μg/m³)	Naph- thalene (µg/m³)	Helium (%v)	Methane (%v)	Carbon Dioxide (%v)	Oxygen + Argon (%v)
V-6	4.5-4.8	01/14/2008	15,000,000	9,100	<270	<310	<930	<1,000	<860					
V-6	4.5-4.8	05/22/2008	2,300,000	<130	<150	<180	<180	<140	<490					
V-6	4.5-4.8	10/22/2008	5,400,000	<970	<1,100	<1,300	<2,600	<1,100	<3,700					
V-6	4.5-4.8	04/21/2009 b		<20	34	55	<110				< 0.0100			
V-6	4.5-4.8	05/9/2011 b	240,000	<40	<47	170	280	<90	<76		<0.0100	<0.500	8.67	6.92
V-7	4.5-4.8	01/14/2008	170,000	<19	<22	<25	<76	<84	<71					
V-7	4.5-4.8	05/22/2008	790	<4.2	< 5.0	<5.7	<5.7	<4.8	<16					
V-7	4.5-4.8	10/22/2008	3,700	<2.6	<3.0	26	120	<2.9	<9.8					
V-7	4.5-4.8	05/9/2011 b	<7,000	<16	<19	42	48	<36	<30		<0.0100	< 0.500	4.95	15.2
V-8	5.0-5.2	10/23/2008	7,000	<3.8	<4.5	<5.2	<10	<4.3	<14					
V-8	5.0-5.2	05/9/2011 b	250,000	<64	<75	150	<170	<140	<120		<0.0100	< 0.500	13.9	6.39
V-9	5.0-5.2	10/23/2008	870	<3.7	<4.4	<5.0	<10	<4.2	<14					
V-9	5.0-5.2	05/9/2011 b	<7,000	<16	<19	130	170	<36	<30		< 0.0100	< 0.500	6.75	16.4
V-9	5.0-5.2	02/20/2013	<3,800	<16	<19	<22	<43	<36	<30	<52	<0.0100	< 0.500	6.18	16.4
V-10	4.5-4.8	01/14/2008	Unable to sa	mple due	to water in	sample tu	ıbe							
V-10	4.5-4.8	05/22/2008	<i>7</i> 50	<4.1	<4.9	<5.6	< 5.6	<4.6	<16					
V-10	4.5-4.8	10/23/2008	280	<4.2	< 5.0	<5.7	<11	<4.8	<16					
V-10	4.5-4.8	05/09/2011	Unable to sa	mple due	to water in	sample tu	ıbe							
V-10	4.5-4.8	02/20/2013	<3,800	<16	<19	<22	<43	<36	<30	<52	0.0726	< 0.500	7.09	13.3
V-11	4.5-4.8	01/14/2008	18,000	<2.2	5.1	<3.0	<8.9	<9.8	<8.2					
V-11	4.5-4.8	06/26/2008	<260	<4.0	<4.8	<5.5	<5.5	<4.6	<15					
V-11	4.5-4.8	10/23/2008	<220	<3.5	<4.1	<4.8	<9.6	<4.0	<13					
V-11	4.5-4.8	05/09/2011	<7,000	<16	<19	43	49	<36	<30		< 0.0100	< 0.500	7.76	12.6

TABLE 1 Page 3 of 5

HISTORICAL SOIL VAPOR ANALYTICAL DATA FORMER SHELL SERVICE STATION 4411 FOOTHILL BOULEVARD, OAKLAND, CALIFORNIA

Sample ID	Depth (fbg)	Date	TPHg (µg/m³)	B (μg/m³)	Τ (μg/m³)	Ε (μg/m³)	X $(\mu g/m^3)$	MTBE (μg/m³)	TBA (μg/m³)	Naph- thalene (µg/m³)	Helium (%v)	Methane (%v)	Carbon Dioxide (%v)	Oxygen + Argon (%v)
V-11	4.5-4.8	02/20/2013	<3,800	<16	<19	<22	<43	<36	<30	<52	<0.0100	<0.500	6.40	14.5
V-12	4.2-4.3	10/01/2009	Unable to sa	mple due	to water in	sample tul	be							
V-12	4.2-4.3	11/19/2009	Unable to sa	mple due	to water in	sample tul	oe oe							
V-12	4.2-4.3	07/29/2010 c	<5,700	<32	<38	<43	<87	<72	<61		< 0.0100			
V-12	4.2-4.3	05/09/2011	Unable to sa	mple due	to water in	sample tul	be							
SSV-1	0.58	05/19/2009		8.8	11	4.4	<12				0.251			
SSV-1	0.5	10/23/2012 b	<3,800	<16	<19	26	<43	<36	63		0.0339	< 0.500	< 0.500	15.6
SSV-1	0.5	02/20/2013	<3,800	<16	<19	<22	<43	<36	<30	<52	0.0150	<0.500	<0.500	17.6
SSV-2	1	05/15/2009		<2.1	<2.4	<2.8	<11				0.261			
SSV-2	1	10/23/2012 b	<3,800	<16	<19	<22	<43	<36	<30		< 0.0100	< 0.500	< 0.500	21.1
SSV-2	1	02/20/2013	<3,800	<16	<19	<22	<43	<36	<30	<52	<0.0100	< 0.500	<0.500	20.8
SSV-3	0.67	10/23/2012 b	<3,800	<16	<19	<22	<43	<36	<30		<0.0100	<0.500	<0.500	19.8
SSV-3	0.67	02/20/2013	3,400,000	<400	<470	<540	<1,100	<900	<760	<1,300	0.0192	0.883	5.52	2.81
SSV-4	0.5	10/23/2012 b	<3,800	<16	<19	<22	<43	<36	<30		0.0621	< 0.500	<0.500	21.3
SSV-4	0.5	02/20/2013	<3,800	<16	<19	<22	<43	<36	<30	<52	<0.0100	<0.500	<0.500	21.0
SSV-5	0.5	10/23/2012 b	<3,800	<16	<19	30	<43	<36	37		0.235	<0.500	< 0.500	21.8
SSV-5	0.5	02/20/2013	<3,800	<16	<19	<22	<43	<36	<30	<52	0.200	< 0.500	< 0.500	21.3
SSV-6	0.5	10/23/2012 b	<3,800	<16	<19	<22	<43	<36	<30		0.107	<0.500	<0.500	20.3
SSV-6	0.5	02/20/2013	<3,800	<16	<19	<22	<43	<36	<30	<52	<0.0100	< 0.500	< 0.500	20.3
SSV-7	0.5	10/23/2012 b	<3,800	<16	<19	25	<43	<36	44		<0.0100	<0.500	<0.500	21.4
SSV-7	0.5	02/20/2013	<3,800	<16	<19	<22	<43	<36	<30	<52	0.0416	< 0.500	< 0.500	21.2

TABLE 1 Page 4 of 5

HISTORICAL SOIL VAPOR ANALYTICAL DATA FORMER SHELL SERVICE STATION 4411 FOOTHILL BOULEVARD, OAKLAND, CALIFORNIA

Sample ID	Depth (fbg)	Date	TPHg (μg/m³)	Β (μg/m³)	Τ (μg/m³)	Ε (μg/m³)	X $(\mu g/m^3)$	MTBE (μg/m³)	TBA (μg/m³)	Naph- thalene (µg/m³)	Helium (%v)	Methane (%v)	Carbon Dioxide (%v)	Oxygen + Argon (%v)	
SSV-8	0.5	09/04/2013	5,900	<16	26	<22	<22			<52	0.516	<0.500	<0.500	19.6	
V-13	5	04/27/2015	7,600	<16	<19	<22	<22			<52	<0.0100	<0.500	1.35	20.9	
V-14	5	04/27/2015	9,800	<16	<19	<22	<22			<52	<0.0100	<0.500	4.79	8.90	
V-16	5	04/27/2015	830,000	<64	<75	<87	<87			<210	<0.0100	<0.500	3.72	7.82	
Ambient Air		01/14/2008	<17,000	<2.4	4.1	<3.2	<9.7	<11	<9.0						
RWQCB ESLs Soil Gas ^d	for	Commercial Land Use Residential Land Use	2,500,000 300,000	420 42	1,300,000 160,000	4,900 490	440,000 52,000	47,000 4,700	NA NA	360 36	NA NA	NA NA	NA NA	NA NA	

Notes:

TPHg = Total petroleum hydrocarbons as gasoline analyzed by EPA Method TO-3M; before 5/9/11, analyzed by modified EPA Method TO-3 GC/FID.

BTEX = Benzene, toluene, ethylbenzene and total xylenes analyzed by EPA Method 8260B (M); before 7/29/09, analyzed by modified EPA Method TO-15.

MTBE = Methyl-tertiary butyl ether analyzed by EPA Method 8260B (M); before 7/29/09, analyzed by modified EPA Method TO-15.

TBA = Tertiary-butyl alcohol analyzed by EPA Method 8260B (M); before 7/29/09, analyzed by Modified EPA Method TO-15.

Naphthalene analyzed by EPA Method 8260B (M)

Helium analyzed by ASTM D-1946 (M)

Methane, carbon dioxide, and oxygen + argon analyzed by ASTM D-1946

fbg = Feet below grade

 $\mu g/m^3$ = Micrograms per cubic meter

%v = Percent by volume

x = Not detected at reporting limit x

--- = Not analyzed

ESL = Environmental screening level

RWQCB = San Francisco Bay Regional Water Quality Control Board

TABLE 1 Page 5 of 5

HISTORICAL SOIL VAPOR ANALYTICAL DATA FORMER SHELL SERVICE STATION 4411 FOOTHILL BOULEVARD, OAKLAND, CALIFORNIA

										Naph-			Carbon	Oxygen
Sample	Depth	Date	ТРНд	\boldsymbol{B}	T	E	\boldsymbol{X}	MTBE	TBA	thalene	Helium	Methane	Dioxide	+ Argon
ID	(fbg)		(µg/m³)	(μg/m³)	(μg/m³)	(μg/m ³)	$(\mu g/m^3)$	$(\mu g/m^3)$	$(\mu g/m^3)$	(μg/m³)	(%v)	(%v)	(%v)	(%v)

NA = No applicable ESL

Results in **bold** exceed ESL for commercial land use

All samples were collected in Summa canisters unless otherwise noted.

- a = Exceeds quality control limits, possibly due to matrix effects.
- b = Samples collected in Tedlar bags.
- c = Sample received by laboratory with very low volume.
- d = San Francisco Bay Regional Water Quality Control Board (RWQCB) ESLs (Table E of *User's Guide: Derivation and Application of Environmental Screening Levels* , RWQCB, Interim Final 2013)

APPENDIX A

PERMIT

Alameda County Public Works Agency - Water Resources Well Permit



399 Elmhurst Street Hayward, CA 94544-1395 Telephone: (510)670-6633 Fax:(510)782-1939

Application Approved on: 04/08/2015 By jamesy

Permit Numbers: W2015-0304 Permits Valid from 04/14/2015 to 04/14/2015

Phone: 510-386-4160

Application Id: 1427924985777 **City of Project Site:**Oakland **Site Location:** 1724 HIGH Street.

Project Start Date: 04/14/2015 Completion Date:04/14/2015

Assigned Inspector: Contact Steve Miller at (510) 670-5517 or stevem@acpwa.org

Applicant: Conestoga Rovers & Associates - Belew Yifru Phone: 510-420-3356

5900 Hollis St., Suite A, Emeryville, CA 94608

Property Owner: Jasleen and Kamaljit Assi

6562 Graham Avenue, Newark, CA 94560

Client: Shell Shell Oil Products US

Client: Shell Shell Oil Products US Phone: -- 20945 S. Wilmington Ave, Carson, CA 90815

Contact: Belew Yifru **Phone:** 510-420-3356 **Cell:** 510-385-0307

Total Due: \$265.00

Receipt Number: WR2015-0168 Total Amount Paid: \$265.00
Payer Name: Conestoga Rovers & Paid By: CHECK PAID IN FULL

Associates

Works Requesting Permits:

Well Construction-Vapor monitoring well-Vapor monitoring well - 4 Wells

Driller: National EWP, Inc. - Lic #: 953646 - Method: auger Work Total: \$265.00

Specifications

Permit #	Issued Date	Expire Date	Owner Well Id	Hole Diam.	Casing Diam.	Seal Depth	Max. Depth
W2015- 0304	04/08/2015	07/13/2015	V-13	3.00 in.	0.25 in.	4.50 ft	5.00 ft
W2015- 0304	04/08/2015	07/13/2015	V-14	3.00 in.	0.25 in.	4.50 ft	5.00 ft
W2015- 0304	04/08/2015	07/13/2015	V-15	3.00 in.	0.25 in.	4.50 ft	5.00 ft
W2015- 0304	04/08/2015	07/13/2015	V-16	3.00 in.	0.25 in.	4.50 ft	5.00 ft

Specific Work Permit Conditions

- 1. Drilling Permit(s) can be voided/ cancelled only in writing. It is the applicant's responsibility to notify Alameda County Public Works Agency, Water Resources Section in writing for an extension or to cancel the drilling permit application. No drilling permit application(s) shall be extended beyond ninety (90) days from the original start date. Applicants may not cancel a drilling permit application after the completion date of the permit issued has passed.
- 2. Compliance with the above well-sealing specifications shall not exempt the well-sealing contractor from complying with appropriate state reporting-requirements related to well destruction (Sections 13750 through 13755 (Division 7, Chapter 10, Article 3) of the California Water Code). Contractor must complete State DWR Form 188 and mail original to the Alameda County Public Works Agency, Water Resources Section, within 60 days, including permit number and site map.
- 3. Permittee shall assume entire responsibility for all activities and uses under this permit and shall indemnify, defend and save the Alameda County Public Works Agency, its officers, agents, and employees free and harmless from any and all expense, cost, liability in connection with or resulting from the exercise of this Permit including, but not limited to, properly damage, personal injury and wrongful death.

Alameda County Public Works Agency - Water Resources Well Permit

- 4. Permittee, permittee's contractors, consultants or agents shall be responsible to assure that all material or waters generated during drilling, boring destruction, and/or other activities associated with this Permit will be safely handled, properly managed, and disposed of according to all applicable federal, state, and local statutes regulating such. In no case shall these materials and/or waters be allowed to enter, or potentially enter, on or off-site storm sewers, dry wells, or waterways or be allowed to move off the property where work is being completed.
- 5. Prior to any drilling activities, it shall be the applicant's responsibility to contact and coordinate an Underground Service Alert (USA), obtain encroachment permit(s), excavation permit(s) or any other permits or agreements required for that Federal, State, County or City, and follow all City or County Ordinances. No work shall begin until all the permits and requirements have been approved or obtained. It shall also be the applicants responsibilities to provide to the Cities or to Alameda County an Traffic Safety Plan for any lane closures or detours planned. No work shall begin until all the permits and requirements have been approved or obtained.
- 6. No changes in construction procedures or well type shall change, as described on this permit application. This permit may be voided if it contains incorrect information.
- 7. Applicant shall submit the copies of the approved encroachment permit to this office within 10 days.
- 8. Applicant shall contact assigned inspector listed on the top of the permit at least five (5) working days prior to starting, once the permit has been approved. Confirm the scheduled date(s) at least 24 hours prior to drilling.
- 9. Wells shall have a Christy box or similar structure with a locking cap or cover. Well(s) shall be kept locked at all times. Well(s) that become damaged by traffic or construction shall be repaired in a timely manner or destroyed immediately (through permit process). No well(s) shall be left in a manner to act as a conduit at any time.
- 10. Copy of approved drilling permit must be on site at all times. Failure to present or show proof of the approved permit application on site shall result in a fine of \$500.00.
- 11. Vapor monitoring wells above water level constructed with tubing maybe be backfilled with pancake-batter consistency bentonite. Minimum surface seal thickness is two inches of cement grout around well box.

Vapor monitoring wells above water level constructed with pvc pipe shall have a minimum seal depth (Neat Cement Seal) of 2 feet below ground surface (BGS). Minimum surface seal thickness is two inches of cement grout around well box. All other conditions for monitoring well construction shall apply.

APPENDIX B

BORING LOGS

Boring/Well Log Legend

KEY TO SYMBOLS/ABBREVIATIONS

▼ Static groundwater

Soils logged by hand-auger or air-knife cuttings

Soils logged by drill cuttings or disturbed sample

Undisturbed soil sample interval

 Soil sample retained for submittal to analytical laboratory

O No recovery within interval

Hydropunch or vapor sample screen interval

PID = Photo-ionization detector or organic vapor meter reading in parts per million (ppm)

fbg = Feet below grade

Blow Counts = Number of blows required to drive a

California-modified split-spoon sampler using a 140-pound hammer falling freely 30 inches, recorded per 6-inch interval of a total 18-inch

sample interval

(10YR 4/4) = Soil color according to Munsell Soil

Color Charts

msl = Mean sea level

Soils logged according to the USCS.

UNIFIED SOILS CLASSIFICATION SYSTEM (USCS) SUMMARY


	Major Divisions		Graphic	Group Symbol	Typical Description
		Clean Gravels		GW	Well-graded gravels, gravel-sand mixtures, little or no fines
	Gravel and	(≤5% fines)		GP	Poorly-graded gravels, gravel-sand mixtures, little or no fines
	Gravelly Soils	Gravels with Fines		GM	Silty gravels, gravel-sand-silt mixtures
Coarse-Grained Soils		(≥15% fines)		GC	Clayey gravels, gravel-sand-clay mixtures
(>50% Sands and/or Gravels)		Clean Sands		SW	Well-graded sands, gravelly sands, little or no fines
and/or Graveis)	Sand and Sandy	(≤5% fines)		SP	Poorly-graded sands, gravelly sand, little or no fines
	Soils	Sands with Fines		SM	Silty sands, sand-silt mixtures
		(≥15% fines)		SC	Clayey sands, sand-clay mixtures
				ML	Inorganic silts, very fine sands, silty or clayey fine sands, clayey silts with slight plasticity
Fine-Grained	Silts ar	nd Clays		CL	Inorganic clays of low to medium plasticity, gravelly clays, sandy clays, silty clays, lean clays
Soils				OL	Organic silts and organic silty clays of low plasticity
(>50% Silts and/or Clays)				МН	Inorganic silts, micaceous or diatomaceous fine sand or silty soils
	Silts a	nd Clays		СН	Inorganic clays of high plasticity
				ОН	Organic clays of medium to high plasticity, organic silts
Hig	Highly Organic Soils				Peat, humus, swamp soils with high organic contents





Conestoga Rovers & Associates 5900 Hollis Street Suite A Emeryvile, CA 94608 Telephone: 510-420-0700 Fax:


CLIENT NAME Shell Oil Products US **BORING/WELL NAME** V-13 14-Apr-15 JOB/SITE NAME Former Shell Service Station **DRILLING STARTED** 14-Apr-15 DRILLING COMPLETED 4411 Foothill Blvd, Oakland, California **LOCATION** WELL DEVELOPMENT DATE (YIELD) NA PROJECT NUMBER NA **DRILLER** National Exploration, Wells & Pumps C-57#953646 GROUND SURFACE ELEVATION **DRILLING METHOD** Hand Auger NA TOP OF CASING ELEVATION 4.9 to 5 fbg **SCREENED INTERVALS BORING DIAMETER** 3.25" LOGGED BY B. Yifru **DEPTH TO WATER (First Encountered)** NA **REVIEWED BY** P. Schaefer, PG 5612 **DEPTH TO WATER (Static)** NA **REMARKS** Hand Augered to 5.5 fbg





Conestoga Rovers & Associates 5900 Hollis Street Suite A Emeryvile, CA 94608 Telephone: 510-420-0700 Fax:


CLIENT NAME Shell Oil Products US **BORING/WELL NAME** V-14 14-Apr-15 JOB/SITE NAME Former Shell Service Station **DRILLING STARTED** 14-Apr-15 DRILLING COMPLETED 4411 Foothill Blvd, Oakland, California **LOCATION** WELL DEVELOPMENT DATE (YIELD) NA PROJECT NUMBER NA **DRILLER** National Exploration, Wells & Pumps C-57#953646 GROUND SURFACE ELEVATION **DRILLING METHOD** Hand Auger NA TOP OF CASING ELEVATION 4.9 to 5 fbg **SCREENED INTERVALS BORING DIAMETER** 3.25" **LOGGED BY** B. Yifru **DEPTH TO WATER (First Encountered)** NA **REVIEWED BY** P. Schaefer, PG 5612 **DEPTH TO WATER (Static)** NA **REMARKS**





Conestoga Rovers & Associates 5900 Hollis Street Suite A Emeryvile, CA 94608 Telephone: 510-420-0700 Fax:

CLIENT NAME Shell Oil Products US **BORING/WELL NAME** V-15 14-Apr-15 JOB/SITE NAME Former Shell Service Station **DRILLING STARTED** 14-Apr-15 DRILLING COMPLETED 4411 Foothill Blvd, Oakland, California **LOCATION** WELL DEVELOPMENT DATE (YIELD) NA PROJECT NUMBER NA **DRILLER** National Exploration, Wells & Pumps C-57#953646 GROUND SURFACE ELEVATION **DRILLING METHOD** Hand Auger NA TOP OF CASING ELEVATION 4.9 to 5 fbg **SCREENED INTERVALS BORING DIAMETER** 3.25" **LOGGED BY** B. Yifru **DEPTH TO WATER (First Encountered)** NA **REVIEWED BY** P. Schaefer, PG 5612 **DEPTH TO WATER (Static)** NA REMARKS





Conestoga Rovers & Associates 5900 Hollis Street Suite A Emeryvile, CA 94608 Telephone: 510-420-0700 Fax:

CLIENT NAME BORING/WELL NAME V-16 Shell Oil Products US 14-Apr-15 JOB/SITE NAME Former Shell Service Station **DRILLING STARTED** DRILLING COMPLETED 14-Apr-15 LOCATION 4411 Foothill Blvd, Oakland, California PROJECT NUMBER WELL DEVELOPMENT DATE (YIELD) NA NA **DRILLER** National Exploration, Wells & Pumps C-57#953646 GROUND SURFACE ELEVATION **DRILLING METHOD** Hand Auger TOP OF CASING ELEVATION NA 4.9 to 5 fbg **BORING DIAMETER** 3.25" **SCREENED INTERVALS** LOGGED BY B. Yifru **DEPTH TO WATER (First Encountered)** NA **REVIEWED BY** P. Schaefer, PG 5612 **DEPTH TO WATER (Static)** NA

REMAR	RKS	H	land	l Auger	ed to 5	.5 fbg				
PID (ppm)	BLOW	SAMPLE ID	EXTENT	DEPTH (fbg)	U.S.C.S.	GRAPHIC LOG	LITHOLOGIC DESCRIPTION	CONTACT DEPTH (fbg)	WELL DIAGRAI	М
WELL LOG (PID) I:\SHELL\6-CHARS\2408-\240897-OAKLAND 4411 FOOTHILL\240897-GINT\0897.GPJ DEFAULT.GDT 5/21/15					ML		CONCRETE SILT With Sand (ML); Dark gray (7.5YR 3/1); moist; 25% clay, 70% silt, 5%; medium plasticity. @ 3.5 fbg - light brown (7.5YR 6/4).	5.5	■ Bentonite S 1/4" teflon s tubing Sand #2/12 1" Stainless Screen Bottom of ② 5.5 fbg	ample Steel

APPENDIX C CERTIFIED ANALYTICAL REPORT



Calscience



WORK ORDER NUMBER: 15-04-2147

The difference is service



AIR | SOIL | WATER | MARINE CHEMISTRY

Analytical Report For

Client: Conestoga-Rovers & Associates

Client Project Name: 4411 Foothill Boulevard, Oakland, CA

Attention: Peter Schaefer

5900 Hollis Street, Suite A Emeryville, CA 94608-2008

Annual An

Approved for release on 05/05/2015 by: Xuan Dang

Project Manager

enela de

Email your PM ▶

ResultLink >

Eurofins Calscience, Inc. (Calscience) certifies that the test results provided in this report meet all NELAC requirements for parameters for which accreditation is required or available. Any exceptions to NELAC requirements are noted in the case narrative. The original report of subcontracted analyses, if any, is attached to this report. The results in this report are limited to the sample(s) tested and any reproduction thereof must be made in its entirety. The client or recipient of this report is specifically prohibited from making material changes to said report and, to the extent that such changes are made, Calscience is not responsible, legally or otherwise. The client or recipient agrees to indemnify Calscience for any defense to any litigation which may arise.



Contents

Client Project Name:	4411 Foothill Boulevard, Oakland, CA

Work Order Number: 15-04-2147

1	Work Order Narrative	3
2	Sample Summary	4
3	Air 8260 Case Narrative	5
4	Detections Summary	6
5	Client Sample Data. 5.1 ASTM D-1946 Fixed Gases (Air). 5.2 ASTM D-1946 (M) Fixed Gases (H2 and/or He) (Air). 5.3 EPA 8260B (M) BTXE + Oxygenates + Ethanol + Naphthalene (Air). 5.4 EPA TO-3 (M) TPH Gasoline (Air).	7 7 8 9 11
6	Quality Control Sample Data. 6.1 Sample Duplicate. 6.2 LCS/LCSD.	12 12 13
7	Glossary of Terms and Qualifiers	17
8	Chain-of-Custody/Sample Receipt Form	18



Work Order Narrative

Work Order: 15-04-2147 Page 1 of 1

Condition Upon Receipt:

Samples were received under Chain-of-Custody (COC) on 04/29/15. They were assigned to Work Order 15-04-2147.

Unless otherwise noted on the Sample Receiving forms all samples were received in good condition and within the recommended EPA temperature criteria for the methods noted on the COC. The COC and Sample Receiving Documents are integral elements of the analytical report and are presented at the back of the report.

Holding Times:

All samples were analyzed within prescribed holding times (HT) and/or in accordance with the Calscience Sample Acceptance Policy unless otherwise noted in the analytical report and/or comprehensive case narrative, if required.

Any parameter identified in 40CFR Part 136.3 Table II that is designated as "analyze immediately" with a holding time of <= 15 minutes (40CFR-136.3 Table II, footnote 4), is considered a "field" test and the reported results will be qualified as being received outside of the stated holding time unless received at the laboratory within 15 minutes of the collection time.

Quality Control:

All quality control parameters (QC) were within established control limits except where noted in the QC summary forms or described further within this report.

Subcontractor Information:

Unless otherwise noted below (or on the subcontract form), no samples were subcontracted.

Additional Comments:

Air - Sorbent-extracted air methods (EPA TO-4A, EPA TO-10, EPA TO-13A, EPA TO-17): Analytical results are converted from mass/sample basis to mass/volume basis using client-supplied air volumes.

Solid - Unless otherwise indicated, solid sample data is reported on a wet weight basis, not corrected for % moisture. All QC results are always reported on a wet weight basis.



Sample Summary

Client: Conestoga-Rovers & Associates

5900 Hollis Street, Suite A

Emeryville, CA 94608-2008

Work Order:

15-04-2147 4411 Foothill Boulevard, Oakland, CA

Project Name: PO Number:

Date/Time

04/29/15 10:25

Received:

Number of 3

Containers:

Peter Schaefer Attn:

Sample Identification	Lab Number	Collection Date and Time	Number of Containers	Matrix
V-13-5	15-04-2147-1	04/27/15 13:45	1	Air
V-14-5	15-04-2147-2	04/27/15 14:30	1	Air
V-16-5	15-04-2147-3	04/27/15 15:30	1	Air



Case Narrative

Work Order: 15-04-2147 Page 1 of 1

Modified EPA 8260 in Air

This method is used to determine the concentration of BTEX/Oxygenates/Naphthalene having a vapor pressure greater than 10⁻¹ torr at 25°C at standard pressure in a air matrix. The method is similar to EPA TO-15 and uses air standards for calibration. Method specifics are listed in the table below. A known volume of sample is directed from the container (Summa[®] canister or TedlarTM bag) through a solid multi-module (glass beads, tenex, cryofocuser) concentrator. Following concentration, the VOCs are thermally desorbed onto a gas chromatographic column for separation and then detected on a mass selective detector.

Comparison of Calscience TO-15 (Modified) versus EPA 8260 (Modified) in Air

Requirement	Calscience TO-15(M)	Calscience EPA 8260(M) in Air	
BFB Acceptance Criteria	SW846 Protocol	SW846 Protocol	
Initial Calibration	Allowable % RSD for each Target <= 30%, 10% of analytes allowed <= 40%	Allowable % RSD for each Target Analyte < 30%, 10% of analytes allowed < 40%	
Initial Calibration Verification (ICV) - Second Source Standard (LCS)	Analytes contained in the LCS standard evaluated against historical control limits for the LCS	BTEX and MTBE only - <= 30%D	
Daily Calibration Verification (CCV)	Full List Analysis: Allowable % Difference for each CCC analytes is <= 30%	BTEX and MTBE only - <= 30%D	
	Target List Analysis: Allowable % Difference for each target analytes is <= 30%		
Daily Calibration Verification (CCV) - Internal Standard Area Response	Allowable +/- 50% (Range: 50% to 150%)	Allowable +/- 50% (Range: 50% to 150%)	
Method Blank, Laboratory Control Sample and Sample - Internal Standard Area Response	Allowable +/- 50% of the mean area response of most recent Calibration Verification (Range: 50% to 150%)	Allowable +/- 50% of the mean area response of the most recent Calilbration Verification (Range: 50% to 150%)	
Surrogates	1,4-Bromoflurobenzene, 1,2-Dichloroethane-d4 and Toluene-d8 - % Recoveries based upon historical control limits +/- 3S	1,4-Bromoflurobenzene, 1,2-Dichloroethane-d4 and Toluene-d8 - % Recoveries based upon historical control limits +/- 3S	



Detections Summary

Project Name:

Client: Conestoga-Rovers & Associates

Work Order: 15-04-2147

5900 Hollis Street, Suite A

4411 Foothill Boulevard, Oakland, CA

Emeryville, CA 94608-2008

Received: 04/29/15

Attn: Peter Schaefer Page 1 of 1

Client SampleID						
<u>Analyte</u>	<u>Result</u>	Qualifiers	<u>RL</u>	<u>Units</u>	<u>Method</u>	Extraction
V-13-5 (15-04-2147-1)						
Carbon Dioxide	1.35		0.500	%v	ASTM D-1946	N/A
Oxygen (+ Argon)	20.9		0.500	%v	ASTM D-1946	N/A
TPH as Gasoline	7600		7000	ug/m3	EPA TO-3M	N/A
V-14-5 (15-04-2147-2)						
Carbon Dioxide	4.79		0.500	%v	ASTM D-1946	N/A
Oxygen (+ Argon)	8.90		0.500	%v	ASTM D-1946	N/A
TPH as Gasoline	9800		7000	ug/m3	EPA TO-3M	N/A
V-16-5 (15-04-2147-3)						
Carbon Dioxide	3.72		0.500	%v	ASTM D-1946	N/A
Oxygen (+ Argon)	7.82		0.500	%v	ASTM D-1946	N/A
TPH as Gasoline	830000		7000	ug/m3	EPA TO-3M	N/A

Subcontracted analyses, if any, are not included in this summary.

^{*} MDL is shown



Carbon Dioxide

Oxygen (+ Argon)

Analytical Report

Date Received: Conestoga-Rovers & Associates 04/29/15 5900 Hollis Street, Suite A Work Order: 15-04-2147 Emeryville, CA 94608-2008 Preparation: N/A Method: **ASTM D-1946** Units: %v

Project: 4411 Foothill Boulevard, Oakland, CA

Project: 4411 Footniii Boulevar	d, Oakland, CA					Pa	ge 1 of 1
Client Sample Number	Lab Sample Number	Date/Time Collected	Matrix	Instrument	Date Prepared	Date/Time Analyzed	QC Batch ID
V-13-5	15-04-2147-1-A	04/27/15 13:45	Air	GC 65	N/A	04/29/15 16:47	150428L03
<u>Parameter</u>	·	Result		RL	<u>DF</u>	Qua	lifiers
Methane		ND		0.500	1.00		
Carbon Dioxide		1.35		0.500	1.00		
Oxygen (+ Argon)		20.9		0.500	1.00		
V-14-5	15-04-2147-2-A	04/27/15 14:30	Air	GC 65	N/A	04/29/15 17:08	150428L03
<u>Parameter</u>		Result		RL	<u>DF</u>	Qualifiers	
Methane		ND		0.500	1.00		
Carbon Dioxide		4.79		0.500	1.00		
Oxygen (+ Argon)		8.90		0.500	1.00		
V-16-5	15-04-2147-3-A	04/27/15 15:30	Air	GC 65	N/A	04/29/15 17:29	150428L03
<u>Parameter</u>		Result		RL	<u>DF</u>	Qua	<u>llifiers</u>
Methane		ND		0.500	1.00		
Carbon Dioxide		3.72		0.500	1.00		
Oxygen (+ Argon)		7.82		0.500	1.00		
Method Blank	099-16-444-182	N/A	Air	GC 65	N/A	04/28/15	150428L03
	033-10-444-102					20:32	
<u>Parameter</u>		Result		RL	DF		lifiers

ND

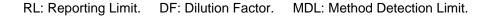
ND

0.500

0.500

1.00

1.00





Analytical Report

Conestoga-Rovers & Associates Date Received: 04/29/15 5900 Hollis Street, Suite A Work Order: 15-04-2147 Emeryville, CA 94608-2008 Preparation: N/A Method: ASTM D-1946 (M) Units: Page 1 of 1

Project: 4411 Foothill Boulevard, Oakland, CA

	•
/Timo	OC Botob ID

Client Sample Number	Lab Sample Number	Date/Time Collected	Matrix	Instrument	Date Prepared	Date/Time Analyzed	QC Batch ID
V-13-5	15-04-2147-1-A	04/27/15 13:45	Air	GC 55	N/A	05/02/15 10:42	150502L01
Parameter		Result		<u>RL</u>	<u>DF</u>	Qua	<u>llifiers</u>
Helium		ND		0.0100	1.00		
V-14-5	15-04-2147-2-A	04/27/15 14:30	Air	GC 55	N/A	05/02/15 11:02	150502L01
Parameter		Result		<u>RL</u>	<u>DF</u>	Qua	<u>llifiers</u>
Helium		ND		0.0100	1.00		
V-16-5	15-04-2147-3-A	04/27/15 15:30	Air	GC 55	N/A	05/02/15 11:25	150502L01
Parameter		Result		<u>RL</u>	<u>DF</u>	Qua	<u>llifiers</u>
Helium		ND		0.0100	1.00		

Method Blank	099-12-872-790	N/A	Air	GC 55	N/A	05/02/15 10:15	150502L01
<u>Parameter</u>		Result	<u> </u>	<u>RL</u>	<u>DF</u>	Qua	<u>lifiers</u>
Helium		ND	C	.0100	1.00		

RL: Reporting Limit. DF: Dilution Factor. MDL: Method Detection Limit.



Analytical Report

Conestoga-Rovers & AssociatesDate Received:04/29/155900 Hollis Street, Suite AWork Order:15-04-2147Emeryville, CA 94608-2008Preparation:N/A

Preparation: N/A Method: EPA 8260B (M)

Units: ug/m3 Page 1 of 2

Project: 4411 Foothill Boulevard, Oakland, CA

Client Sample Number	Lab Sample Number	Date/Time Collected	Matrix	Instrument	Date Prepared	Date/Time Analyzed	QC Batch ID
V-13-5	15-04-2147-1-A	04/27/15 13:45	Air	GC/MS YY	N/A	04/30/15 04:48	150429L03
Parameter		Result	R	<u>L</u>	<u>DF</u>	Qua	alifiers
Benzene		ND	1	6	1.00		
Toluene		ND	1	9	1.00		
Ethylbenzene		ND	2	2	1.00		
p/m-Xylene		ND	4	3	1.00		
o-Xylene		ND	2	2	1.00		
Xylenes (total)		ND	2	2	1.00		
Naphthalene		ND	5	2	1.00		
Surrogate		Rec. (%)	<u>C</u>	ontrol Limits	<u>Qualifiers</u>		
1,4-Bromofluorobenzene		105	4	7-156			
1,2-Dichloroethane-d4		104	4	7-156			
Toluene-d8		101	4	7-156			

V-14-5	15-04-2147-2-A	04/27/15 14:30	Air	GC/MS YY	N/A	04/30/15 05:39	150429L03
Parameter		Result	<u>RL</u>		<u>DF</u>	<u>Qu</u>	<u>ialifiers</u>
Benzene		ND	16		1.00		
Toluene		ND	19		1.00		
Ethylbenzene		ND	22		1.00		
p/m-Xylene		ND	43		1.00		
o-Xylene		ND	22		1.00		
Xylenes (total)		ND	22		1.00		
Naphthalene		ND	52		1.00		
Surrogate		Rec. (%)	<u>Co</u>	ntrol Limits	<u>Qualifiers</u>		
1,4-Bromofluorobenzene		104	47-	156			
1,2-Dichloroethane-d4		101	47-	156			
Toluene-d8		101	47-	156			

RL: Reporting Limit. DF: Dilution Factor. MDL: Method Detection Limit.

Page 2 of 2



Analytical Report

 Conestoga-Rovers & Associates
 Date Received:
 04/29/15

 5900 Hollis Street, Suite A
 Work Order:
 15-04-2147

 Emeryville, CA 94608-2008
 Preparation:
 N/A

 Method:
 EPA 8260B (M)

 Units:
 ug/m3

Project: 4411 Foothill Boulevard, Oakland, CA

Client Sample Number	Lab Sample Number	Date/Time Collected	Matrix	Instrument	Date Prepared	Date/Time Analyzed	QC Batch ID
V-16-5	15-04-2147-3-A	04/27/15 15:30	Air	GC/MS YY	N/A	04/30/15 08:53	150429L03
Comment(s): - Reporting limit is elevated	I due to high levels o	f non-target hyd	drocarbons.				
<u>Parameter</u>		Result	RL	≡	<u>DF</u>	<u>Qua</u>	<u>lifiers</u>
Benzene		ND	64		4.00		
Toluene		ND	75		4.00		
Ethylbenzene		ND	87		4.00		
p/m-Xylene		ND	17	0	4.00		
o-Xylene		ND	87		4.00		
Xylenes (total)		ND	87		1.00		
Naphthalene		ND	21	0	4.00		
Surrogate		Rec. (%)	<u>Cc</u>	ontrol Limits	<u>Qualifiers</u>		
1,4-Bromofluorobenzene		106	47	-156			
1,2-Dichloroethane-d4		101	47	-156			
Toluene-d8		66	47	-156			

Method Blank	099-16-116-728	N/A	Air	GC/MS YY	N/A	04/29/15 17:33	150429L03
Parameter		Result	<u>RL</u>		<u>DF</u>	Qu	<u>ialifiers</u>
Benzene		ND	16		1.00		
Toluene		ND	19		1.00		
Ethylbenzene		ND	22		1.00		
p/m-Xylene		ND	43		1.00		
o-Xylene		ND	22		1.00		
Xylenes (total)		ND	22		1.00		
Naphthalene		ND	52		1.00		
Surrogate		Rec. (%)	Cor	ntrol Limits	Qualifiers		
1,4-Bromofluorobenzene		105	47-	156			
1,2-Dichloroethane-d4		106	47-	156			
Toluene-d8		98	47-	156			

RL: Reporting Limit. DF: Dilution Factor. MDL: Method Detection Limit.



Analytical Report

Conestoga-Rovers & Associates

5900 Hollis Street, Suite A

Work Order:

15-04-2147

Emeryville, CA 94608-2008

Preparation:

Method:

Units:

Units:

04/29/15

15-04-2147

EPA TO-3M

Units:

04/29/15

Project: 4411 Foothill Boulevard, Oakland, CA

Page	1	of	1

Client Sample Number	Lab Sample Number	Date/Time Collected	Matrix	Instrument	Date Prepared	Date/Time Analyzed	QC Batch ID
V-13-5	15-04-2147-1-A	04/27/15 13:45	Air	GC 60	N/A	04/29/15 16:51	150429L01
Parameter		Result		<u>RL</u>	<u>DF</u>	Qua	<u>lifiers</u>
TPH as Gasoline		7600		7000	1.00		
V-14-5	15-04-2147-2-A	04/27/15 14:30	Air	GC 60	N/A	04/29/15 17:02	150429L01
Parameter		Result		<u>RL</u>	<u>DF</u>	Qua	lifiers
TPH as Gasoline		9800		7000	1.00		
V-16-5	15-04-2147-3-A	04/27/15 15:30	Air	GC 60	N/A	04/29/15 17:12	150429L01
<u>Parameter</u>		Result		RL	<u>DF</u>	Qua	lifiers
TPH as Gasoline		830000		7000	1.00		

Method Blank	098-01-005-6304	N/A	Air	GC 60	N/A	04/29/15 09:37	150429L01
Parameter		Result	<u>R</u>	<u>L</u>	<u>DF</u>	Qua	<u>lifiers</u>
TPH as Gasoline		ND	7	000	1.00		

RL: Reporting Limit. DF: Dilution Factor. MDL: Method Detection Limit.



Quality Control - Sample Duplicate

Conestoga-Rovers & Associates 5900 Hollis Street, Suite A Emeryville, CA 94608-2008 Date Received: Work Order: Preparation:

Method:

15-04-2147 N/A

04/29/15

EPA TO-3M

Project: 4411 Foothill Boulevard, Oakland, CA

Page 1 of 1

Quality Control Sample ID	Туре	Matrix	Instrument	Date Prepared	Date Analyzed	Duplicate Batch Number
15-04-2154-1	Sample	Air	GC 60	N/A	04/29/15 14:59	150429D01
15-04-2154-1	Sample Duplicate	Air	GC 60	N/A	04/29/15 15:12	150429D01
<u>Parameter</u>		Sample Conc.	DUP Conc.	RPD	RPD CL	Qualifiers
TPH as Gasoline		247800	244100	1	0-20	



Quality Control - LCS/LCSD

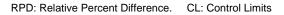
Conestoga-Rovers & Associates 5900 Hollis Street, Suite A Emeryville, CA 94608-2008 Date Received: Work Order: Preparation: 04/29/15 15-04-2147 N/A

Page 1 of 4

Method: ASTM D-1946

Project: 4411 Foothill Boulevard, Oakland, CA

Quality Control Sample ID	Туре	Matrix		Instrument	Date Pre	pared Date	Analyzed	LCS/LCSD Ba	atch Number	
099-16-444-182	LCS	Air	Air C		N/A	04/28	3/15 19:55	150428L03		
099-16-444-182	LCSD	Air		GC 65	N/A	04/28	3/15 20:15	150428L03		
Parameter	Spike Added	LCS Conc.	<u>LCS</u> %Rec.	LCSD Conc.	LCSD %Rec.	%Rec. CL	<u>RPD</u>	RPD CL	Qualifiers	
Methane	4.500	4.247	94	4.269	95	80-120	1	0-30		
Carbon Dioxide	15.00	14.52	97	14.65	98	80-120	1	0-30		
Carbon Monoxide	6.990	6.601	94	6.632	95	80-120	0	0-30		
Oxygen (+ Argon)	4.010	4.067	101	4.079	102	80-120	0	0-30		
Nitrogen	69.50	68.30	98	68.57	99	80-120	0	0-30		



ASTM D-1946 (M)



Quality Control - LCS/LCSD

Conestoga-Rovers & AssociatesDate Received:04/29/155900 Hollis Street, Suite AWork Order:15-04-2147Emeryville, CA 94608-2008Preparation:N/A

Project: 4411 Foothill Boulevard, Oakland, CA Page 2 of 4

Method:

Quality Control Sample ID	Туре	Ma	ıtrix	Instrument	Date P	repared	Date A	Analyzed	LCS/LCSD E	atch Number
099-12-872-790	LCS	Aiı		GC 55	N/A		05/02/	15 09:23	150502L01	
099-12-872-790	LCSD	Aiı	•	GC 55	N/A		05/02/	15 09:43	150502L01	
Parameter	Spike Adde	d LCS Conc.	LCS %Rec.	LCSD Conc.	LCSD %Rec.	%Rec	. CL	RPD	RPD CL	<u>Qualifiers</u>
Helium	1.000	0.9668	97	0.9891	99	80-120	0	2	0-30	
Hydrogen	1.000	0.9043	90	0.9222	92	80-120	0	2	0-30	



Quality Control - LCS/LCSD

Conestoga-Rovers & Associates 5900 Hollis Street, Suite A Emeryville, CA 94608-2008 Date Received: Work Order: Preparation:

15-04-2147 N/A

04/29/15

Method:

EPA 8260B (M) Page 3 of 4

Project: 4411 Foothill Boulevard, Oakland, CA	Project: 4411	Foothill	Boulevard,	Oakland,	CA
---	---------------	----------	------------	----------	----

Quality Control Sample ID	Туре		Matrix	Inst	rument	Date Prepare	ed Date A	nalyzed	LCS/LCSD Ba	tch Number
099-16-116-728	LCS		Air	GC/MS YY N		N/A	04/29/1	15 11:39	150429L03	
099-16-116-728	LCSD		Air	GC/	GC/MS YY N		04/29/1	15 12:29	150429L03	
Parameter	Spike Added	LCS Conc.	LCS %Rec.	LCSD Conc.	LCSD %Rec.	%Rec. CL	ME CL	RPD	RPD CL	Qualifiers
Benzene	79.87	78.88	99	78.68	99	60-156	44-172	0	0-40	
Toluene	94.21	93.62	99	94.71	101	56-146	41-161	1	0-43	
Ethylbenzene	108.6	111.0	102	110.5	102	52-154	35-171	0	0-38	
p/m-Xylene	217.1	226.7	104	226.6	104	42-156	23-175	0	0-41	
o-Xylene	108.6	112.5	104	112.6	104	52-148	36-164	0	0-38	
Methyl-t-Butyl Ether (MTBE)	90.13	88.60	98	89.04	99	45-147	28-164	0	0-25	
Tert-Butyl Alcohol (TBA)	151.6	137.9	91	137.6	91	60-140	47-153	0	0-35	
Diisopropyl Ether (DIPE)	104.5	93.23	89	93.02	89	60-140	47-153	0	0-35	
Ethyl-t-Butyl Ether (ETBE)	104.5	96.93	93	96.94	93	60-140	47-153	0	0-35	
Tert-Amyl-Methyl Ether (TAME)	104.5	91.48	88	91.24	87	60-140	47-153	0	0-35	
Naphthalene	131.1	131.1	100	135.7	104	60-140	47-153	3	0-30	
Ethanol	188.4	193.4	103	194.3	103	47-137	32-152	0	0-35	
1,1-Difluoroethane	67.54	68.44	101	68.50	101	78-156	65-169	0	0-35	
Isopropanol	61.45	54.19	88	54.26	88	78-156	65-169	0	0-35	

Total number of LCS compounds: 14

Total number of ME compounds: 0

Total number of ME compounds allowed: 1

LCS ME CL validation result: Pass

Return to



Quality Control - LCS

Conestoga-Rovers & Associates 5900 Hollis Street, Suite A Emeryville, CA 94608-2008 Date Received: Work Order: Preparation: Method: 04/29/15 15-04-2147 N/A

EPA TO-3M

Project: 4411 Foothill Boulevard, Oakland, CA

Page 4 of 4

Quality Control Sample ID	Туре	Matrix	Instrument	Date Pr	epared Date	Analyzed	LCS Batch Number			
098-01-005-6304	LCS	Air	GC 60	N/A	04/29	/15 09:20	150429L01			
Parameter		Spike Added	Conc. Recove	ered Lo	CS %Rec.	%Rec.	CL Qua	lifiers		
TPH as Gasoline		932500	795300	8	5	80-120)			



Glossary of Terms and Qualifiers

Work Order: 15-04-2147 Page 1 of 1

Qualifiers	<u>Definition</u>
*	See applicable analysis comment.
<	Less than the indicated value.
>	Greater than the indicated value.
1	Surrogate compound recovery was out of control due to a required sample dilution. Therefore, the sample data was reported without further clarification.
2	Surrogate compound recovery was out of control due to matrix interference. The associated method blank surrogate spike compound was in control and, therefore, the sample data was reported without further clarification.
3	Recovery of the Matrix Spike (MS) or Matrix Spike Duplicate (MSD) compound was out of control due to suspected matrix interference. The associated LCS recovery was in control.
4	The MS/MSD RPD was out of control due to suspected matrix interference.
5	The PDS/PDSD or PES/PESD associated with this batch of samples was out of control due to suspected matrix interference.
6	Surrogate recovery below the acceptance limit.
7	Surrogate recovery above the acceptance limit.
В	Analyte was present in the associated method blank.
BU	Sample analyzed after holding time expired.
BV	Sample received after holding time expired.
CI	See case narrative.
E	Concentration exceeds the calibration range.
ET	Sample was extracted past end of recommended max. holding time.
HD	The chromatographic pattern was inconsistent with the profile of the reference fuel standard.
HDH	The sample chromatographic pattern for TPH matches the chromatographic pattern of the specified standard but heavier hydrocarbons were also present (or detected).
HDL	The sample chromatographic pattern for TPH matches the chromatographic pattern of the specified standard but lighter hydrocarbons were also present (or detected).
J	Analyte was detected at a concentration below the reporting limit and above the laboratory method detection limit. Reported value is estimated.
JA	Analyte positively identified but quantitation is an estimate.
ME	LCS Recovery Percentage is within Marginal Exceedance (ME) Control Limit range (+/- 4 SD from the mean).
ND	Parameter not detected at the indicated reporting limit.
Q	Spike recovery and RPD control limits do not apply resulting from the parameter concentration in the sample exceeding the spike concentration by a factor of four or greater.
SG	The sample extract was subjected to Silica Gel treatment prior to analysis.
Χ	% Recovery and/or RPD out-of-range.
Z	Analyte presence was not confirmed by second column or GC/MS analysis.

Solid - Unless otherwise indicated, solid sample data is reported on a wet weight basis, not corrected for % moisture. All QC results are reported on a wet weight basis.

Any parameter identified in 40CFR Part 136.3 Table II that is designated as "analyze immediately" with a holding time of <= 15 minutes (40CFR-136.3 Table II, footnote 4), is considered a "field" test and the reported results will be qualified as being received outside of the stated holding time unless received at the laboratory within 15 minutes of the collection time.

A calculated total result (Example: Total Pesticides) is the summation of each component concentration and/or, if "J" flags are reported, estimated concentration. Component concentrations showing not detected (ND) are summed into the calculated total result as zero concentrations.

AB: TA					S	H	EL	L (Cha	ain	0	f C	us	to	dy F	₹ec	or	d									
TA - Irvine, Califor TA - Morgan Hill,	· · · · · · · · · · · · · · · · · · ·	ON TO F	RII I · I	Denis Bi															NT	# (ES	ONL'	r)					\neg
] TA - Morgan Filli, '] TA - Sacramenta,				501.110 151	•	г	CHEC	K BOX	TO VE	RIFYI	F NO I	INCIDE	ENT#A	PPLIES	5	9	8	9	9	5	7	4	6	Date:			- 1
TA - Nashville, Te	onnecee	RVICES	i i ance	ONSULTAN	¥33.43.] [I CHE			1411111	19111111					3	0	in and	1111111			7		Date:			
✓ Calscience	NETWORK DEV / FE								<u> </u>		°O#							SA	r or	CRM	1 #			PAGE	<u>:</u> :	_1 of1_	
Other	COMPLIANCE		RMT/C	RMT													1	3	5	6	8	6					
AMPLING COMPANY:		LOG CODE:							eet and							State			GLO	AL ID N	0.:						
Conestoga-Rove	ers & Associates (CRA)	CRAW				441	1 F	ootl	nill E	3ou	leva	ard,	Oal	klan	d	CA			TO6		0106	5				CONSULTANT PROJECT NO.:	
ADDRESS:	Suite A, Emeryville, CA 94608					EDF DE	LIVERAB	LE TO (I	Name, Co	mpany, (Office Lo	cation):		ľ	HONE NO.				E-MAIL							SOMOCIANT I NOVE OF NO.	-
	ardcopy or PDF Report to):					Kren	ni, An	ni, C	RA, E	mery	ville			į	510-420)-3335			shel	l.em.	edf@c	rawor				40897	1111111
Peter Schaefer						SAMP	LER NAM	IE(S) (Pr	int):														1/12	W # 0/4	Y,	2147	
TELEPHONE:	FAX:	E-MAIL: pschaefe	ar@craw	orld com			12 %	-	<i></i>	ı	V	10	RU										II.			4 14 1	
510 420 3319	510 420 9170 USINESS DAYS / RUSH IS CALENDAR D			SULTS NEE	DED	<u> </u>	/3 C	<u> </u>	<u> </u>		7_/				·							L	0.01.01.01.0		<u> </u>		
	AY 3 DAY 2 DAY 2			N WEEKEN											ļ	REQL	IEST	ED A	NAL	YSIS	;						
										ì	- 1			\Box		\top	T	T									
	EPORT FORMAT UST AGENCY:											(S)				1									100	ELD NOTES:	1
SPECIAL INSTRUC	****] EDD NOT I		TE APPLIES	;							GC/MS)															
] STATE REI	MB RATE A	PPLIES										İ												tainer/Preservative or PID Readings	
		RECEIPT V	'ERIFICATI	ON REQUES	TED			0B)			46)	힏														Laboratory Notes	l
							-	8260B)			M 19	& propane (TO-15,															- 1
							(8015M)	(EPA			ST	rop									İ						1
							(8)	ne () er	જ .	(W)			Ì											
Please report	t EPA 8260 & TO-3 results in µg	g/m³ and 0	CH4, CO2	!,		l	table	hafe			tha	tane	196		İ						1						l
	le results in %v					ଳ	Extractable	naphthalene	-15)	(2)	& Methane (ASTM 1946)	P.	STN			-											
No partial lab rep	ports, send final PDF report only.					(10.3)	١,	8	5	(TO-15)	C02,	tane	₹											<u> </u>		TURE ON RECEIPT Cº	
use Field	d Sample Identification	SAMF DATE	TIME	MATRIX	NO. OF CONT.	TPHg	TPHd	BTEX &	MTBE (TO-15)	TBA (0,5	isobutane, butane,	Helium (ASTM 1946M)							1					WPERA	TORE ON RECEIFT O	
/ v-	13-5	4/27/15	1345	Vapor	1	X	<u> </u>	x			Х	<u> </u>	х				-										
ঐ ∨-	14-5	4/27/15	1430	Vapor	1	X	<u> </u>	х			Х	ļ	х				_		-	-	-	ļ			-		
	4.5-5	4/27/15		-Vapor-		-×		×	A STATE OF THE PARTY OF THE PAR	- SWONGOUTH	-X-		×													SAMPLEAN	or
6	-16-5	4/27/15	1530	Vapor	1	Х		Х			х		х													COCCUTED	
												1				l		-								I	
					-	\vdash	1		<u> </u>	\vdash	 		†			_	\top				<u> </u>	1					
					<u> </u>		 	ļ		-	_	 	-					+	-			┼	\vdash	-	-		
					İ	1							l										<u> </u>		!		
																					1						
		-	 		 	+	+	-	+	+	 	+	+	 	+-+	_	-	+	\top	\top		<u> </u>	1	1			
			<u> </u>			1_	<u> </u>			1	<u> </u>		4		\vdash			-	-	-			-			<u> </u>	
		1																									
Relinquished by: (Sig	gnature)			Received I	oy: (Signature	e)								·				Da	le:	27	/			Time:			
R				56	ECUR	RE	6	-00	AT	70	N								11	4	1/20	15	-		:00	<u> </u>	
Relinquished by: (Sig				Received	gy: (Signature	e)	lle	4	EC	7								12	1/2	8/	٦			Time!	P()	0	
Relinguished by: (Sig	Mally 70 650 4	./ /		Received	by: (Signature) .	7	 		<u> </u>						د	~	Da	le:	~//	1			Time:	102		
10- Of	Mala TO 650 4	128/15	1730	17/1	Gal	<u>/</u>	1/									12	4		7/	29	110					6 Revision	

Return to Contents



800-322-5555 www.gso.com



NPS

Ship From

CAL SCIENCE- CONCORD ALAN KEMP 5063 COMMERCIAL CIRCLE #H CONCORD, CA 94520

Ship To
CEL
SAMPLE RECEIVING
7440 LINCOLN WAY
GARDEN GROVE, CA 92841

COD: \$0.00 Weight: 0 lb(s) Reference: CRA

Delivery Instructions:

Signature Type: REQUIRED

Tracking #: 527737403

ORC GARDEN GROVE A

D92845A



37070029

Print Date: 4/28/2015 2:59 PM

LABEL INSTRUCTIONS:

Do not copy or reprint this label for additional shipments - each package must have a unique barcode.

Use the "Print Label" button on this page to print the shipping label on a laser or inkjet printer. Securely attach this label to your package, do not cover the barcode.



Calscience

WORK ORDER NUMBER: 15-04-

SAMPLE RECEIPT CHECKLIST

BOX / OF /

CLIENT:	CRA			DAT	E: 04 /	29	/ 2015
Thermomet ☐ Samp ☐ Samp	ter ID: SC2 (CF:-0.3°C); Te le(s) outside temperature of le(s) outside temperature of	0°C, not frozen except sedin emperature (w/o CF):criteria (PM/APM contacted be criteria but received on ice/ch	oy:) nilled on same day o		⊒ Blank ∃	□ Samp	ole
, ,	s) received at ambient tem imperature:	perature; placed on ice for tr	ansport by courier		Check	ed by: _	836
CUSTODY Box Sample(s)	SEAL: Present and Intact Present and Intact	☐ Present but Not Intact☐ Present but Not Intact	□ Not Present □ Not Present	□ N/A □ N/A	Check Check	ed by: _ ed by: _	802 862
Chain-of-Ci	ment(s) received complete	received with samples e □ Matrix □ Number of o			Yes Z	No	N/A
☐ No ar Sampler's r Sample cor	nalysis requested	elinquished	ned date □ No reli		ø		
Proper con Sufficient v Samples re	tainers for analyses reques olume/mass for analyses r sceived within holding time	equested			ø	_ _ _	_
□ pH 〔 Proper pres	☐ Residual Chlorine ☐ Diservation chemical(s) note	rses received within 15-minuters received Sulfide Dissolved on COC and/or sample coreceived for certain analyses	d Oxygen				,e ø
□ Volat Container(s □ Volat	ile Organics		lved Oxygen (SM 4	500)	🗆		Ø
Tedlar™ ba	ag(s) free of condensation				-		
☐ 125PBzr ☐ 500PB Solid: ☐ 4d Air: ☐ Tedl Container: A	□ VOA □ VOAh □ VOAr Ina □ 250AGB □ 250CG □ 1AGB □ 1AGBna ₂ □ 1 DZCGJ □ 80ZCGJ □ 1602 ar™ □ Canister □ Sorbe A = Amber, B = Bottle, C = Cle	na ₂ □ 100PJ □ 100PJna ₂ B □ 250CGBs □ 250PB □ AGBs □ 1PB □ 1PBna □ CGJ □ Sleeve () □ □ nt Tube □ PUF □ ear, E = Envelope, G = Glass, J	□ 125AGB □ 125A □ 250PBn □ 500Ad □ □ □ □ EnCores® (AGBh □ 125 GB □ 500A0 □ □ TerraCores): d Z = Ziploc/R	AGBp GJ GJ GSJ GSS GSS GSS GSS GSS GSS GSS GSS GSS GS	125PB)AGJs] Bag	
rreservative		= HCI, \mathbf{n} = HNO ₃ , \mathbf{na} = NaOH, \mathbf{n} :nna = Zn(CH ₃ CO ₂) ₂ + NaOH	az - 14a232∪3, p - ∏31	04, Labe		ed by ed by: _	\sim