



Atlantic Richfield Company (a BP affiliated company)

P.O. Box 1257 San Ramon, California 94583 Phone: (925) 275-3801 Fax: (925) 275-3815

18 January 2008

2:30 pm, Jan 25, 2008

Alameda County Environmental Health

RECEIVED

Re: Fourth Quarter 2007 Status Report

Former BP Service Station #11266

1541 Park Street Alameda, California ACEH Case # RO0000318

"I declare, that to the best of my knowledge at the present time, that the information and/or recommendations contained in the attached document are true and correct."

Submitted by:

Paul Supple

Environmental Business Manager



18 January 2008

Project No. 06-08-658

Atlantic Richfield Company P.O. Box 1257 San Ramon, California 94583 Submitted via ENFOS

Attn.: Mr. Paul Supple

Re:

Fourth Quarter 2007 Status Report, Former BP Station #11266

1541 Park Street, Alameda, California; ACEH Case #RO0000318

Dear Mr. Supple:

Provided herein is the *Fourth Quarter 2007 Status Report* for Former BP Station #11266 (herein referred to as Station #11266) located at 1541 Park Street, Alameda, California. This report presents a summary of current developments at the Site through Fourth Quarter 2007.

Should you have questions regarding this submission, please do not hesitate to contact us at (530) 566-1400.

Sincerely,

BROADBENT & ASSOCIATES, INC.

Thomas A. Venus, P.E.

Senior Engineer

Robert H. Miller, P.G., C.HG.

Principal Hydrogeologist

Enclosures

cc: Mr. Steven Plunkett, Alameda County Environmental Health (Submitted via ACEH ftp Site)

Mr. Chris Jimmerson, Delta Environmental Consultants (electronic copy uploaded to ENFOS)

Electronic copy uploaded to GeoTracker

ARIZONA

CALIFORNIA

NEVADA

TEXAS

ROBERT H.

No 4893

STATION #11266 QUARTERLY GROUND-WATER STATUS REPORT

Facility: #11266 Address: 1541Park Street, Alameda, California

Environmental Business Manager: Mr. Paul Supple

Consulting Company/Contact Person: Broadbent & Associates, Inc.(BAI)/Rob Miller & Tom Venus

(530)566-1400

Consultant Project No.: 06-08-658

Primary Agency/Regulatory ID No.: Alameda County Environmental Health (ACEH)

ACEH Case #RO0000318

WORK PERFORMED THIS QUARTER (Fourth Quarter 2007):

1. Prepared and submitted the Third Quarter 2007 Status Report.

2. No environmental work was conducted at the site during the Fourth Quarter of 2007.

WORK PROPOSED FOR NEXT QUARTER (First Quarter 2008):

1. Prepared and submitted this Fourth Quarter 2007 Status Report (contained herein).

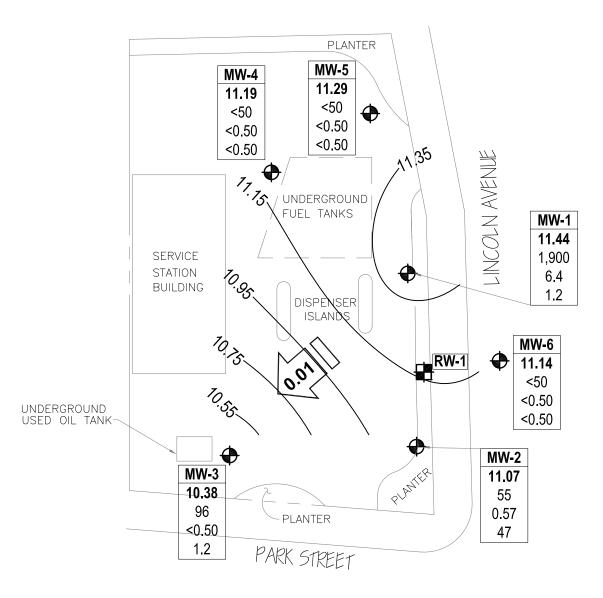
2. No environmental work is scheduled for the First Quarter 2008.

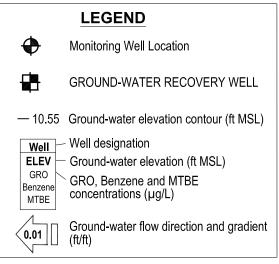
DISCUSSION:

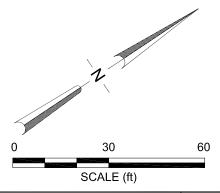
Case closure was requested on 21 February 2003 from ACEH. In a letter dated 7 July 2006, ACEH requested rehabilitation, redevelopment, ground-water monitoring and sampling of the onsite monitoring wells to resume the site closure process. A summary of well rehabilitation/redevelopment, and ground-water monitoring and sampling results were presented in the *Third Quarter 2006 Ground-Water Monitoring Report* (BAI, 25 October 2006). BP is currently awaiting comments from ACEH to this submittal. For reference, a Ground-Water Elevation Contour and Analytical Summary Map from Third Quarter 2006 is provided as Drawing 1.

ATTACHMENTS:

Drawing 1 Ground-Water Elevation Contour and Analytical Summary Map, 24 August 2006, Former BP Service Station #11266, 1541 Park Street, Alameda, California









BROADBENT & ASSOCIATES, INC.

ENGINEERING, WATER RESOURCES & ENVIRONMENTAL 1324 Mangrove Ave. Suite 212, Chico, California 95926

Project No. 06-08-658 Date: 10/23/06

Former BP Service Station #11266 1541 Park Street Alameda, California Ground-Water Elevation Contour and Analytical Summary Map 24 August 2006 Drawing