### **RECEIVED**

2:17 pm, Mar 23, 2009

Alameda County Environmental Health

March 19, 2009

Re: Work Plan for Installation of Wells S-10 and S-11

Shell-branded Service Station 5251 Hopyard Road Pleasanton, California

Dear Mr. Jerry Wickham:

I declare, under penalty of perjury, that the information and/or recommendations contained in the attached document or report is true and correct to the best of my knowledge.

Sincerely, Shell Oil Products US

Denis L. Brown Project Manager March 19, 2009 Project SCA5251H1A SAP #: 135785

Mr. Jerry Wickham Alameda County Health Care Services Agency 1131 Harbor Bay Parkway, Suite 250 Alameda, California 94502-6577



Subject: Revised Work Plan for Installation of Monitoring Wells S-10 through S-12

Shell Service Station 5251 Hopyard Road Pleasanton, California

Dear Mr. Wickham:

Delta Environmental Consultants, Inc. (Delta), on behalf of Shell Oil Products US (Shell), has prepared this work plan for the installation of three additional groundwater monitoring wells at the site referenced above (Figure 1). The onsite wells will be placed in order to define the extent of groundwater contamination to the northwest (down-gradient), northeast (cross-gradient), and south (up-gradient) of the previous and current underground storage tank (UST) complexes (Figure 2).

# **Description of Methods**

Delta will obtain drilling permits from the Zone 7 Water Agency for the installation of monitoring wells S-10 through S-12. A drilling company with an active C-57 drilling license will be used to perform the work. The installation will be overseen by a Delta geologist under the supervision of a California Professional Geologist. Prior to conducting any field work at the site, Delta will prepare a site specific Health and Safety Plan (HASP). The Delta field geologist on site will review the HASP with onsite subcontractors at the start of each work day.



Mr. Jerry Wickham Alameda County Health Care Services Agency March 19, 2009 Page 2

Monitoring wells S-10 through S-12 are being installed to monitor groundwater encountered within the upper water-bearing unit. Delta proposes to construct wells S-10 through S-12 as 4-inch PVC wells with a 14-foot screened interval from 6 to 20 feet below ground surface (bgs). Sand will extend from 20 to 5 feet bgs, a bentonite seal from 5 to 4 feet bgs, and cement/bentonite grout from 4 to 1 foot bgs with a well vault set in concrete to match existing grade.

Prior to drilling, the borehole location will be marked for subsurface utility clearance and Underground Services Alert (USA) will be notified a minimum if 48 hours before Delta begins work. Following this, a private subsurface utility locating company will survey the boring locations for the presence of subsurface utilities. Boring locations will be air-knifed to a depth of approximately 8 feet. These steps will be taken to avoid damaging any existing subsurface utilities.

Soil samples will be collected from the borings for each new well in sample liners at approximate 5-foot intervals from 8 feet to the total depth of the boring. Soil types will be logged by a Delta field geologist. Soil will be analyzed in the field using a photo-ionization detector (PID), and readings from the soil will be recorded on the field logs. A soil sample from the soil/groundwater interface will be collected and retained for laboratory analyses; in addition, soil samples with elevated PID readings ( greater than 10 parts per million by volume[ppmv]) will be retained for laboratory analysis. The retained soil samples will be capped with *Teflon* tape and tight fitting end caps and placed on ice for transport to a California State-certified laboratory for analysis. Soil samples will be analyzed for total petroleum hydrocarbons as gasoline (TPH-g), the gasoline constituents benzene, toluene, ethylbenzene and total xylenes (BTEX compounds), and gasoline fuel oxygenates and breakdown products methyl tert-butyl ether (MTBE); tert-amyl methyl ether (TAME), diisopropyl ether (DIPE); ethyl tert-butyl ether (ETBE); tert-butyl alcohol (TBA) and ethanol by EPA Method 8260B. Excavated soil will be placed in labeled DOT-rated 55-gallon drums pending disposal characterization.

Following installation, new wells S-10 through S-12 will be surveyed for inclusion in the California State Geotracker data base, and will be developed and added to the quarterly groundwater monitoring program already in place for the site.

#### REMARKS

The recommendations contained in this work plan represent Delta's professional opinions based upon the currently available information and are arrived at in accordance with currently acceptable professional standards. This work plan is based upon a specific scope of work requested by the client. The Contract between Delta and its client outlines the scope of work, and only those tasks specifically authorized by that contract or outlined in this work plan were performed. This work plan is intended only for the use of Delta's Client and anyone else specifically listed on this report. Delta will not and cannot be liable for unauthorized reliance by any other third party. Other than as contained in this paragraph, Delta makes no express or implied warranty as to the contents of this work plan.

Mr. Jerry Wickham Alameda County Health Care Services Agency March 19, 2009 Page 3

If you have any questions regarding this site, please contact Suzanne McClurkin-Nelson (Delta) at (408) 826-1875 or Mr. Denis Brown (Shell) at (707) 865-0251.

Sincerely,

DELTA ENVIRONMENTAL CONSULTANTS, INC.

Turan NewCler & Mil

Suzanne McClurkin-Nelson

Senior Project Manager

Richard A. Garlow, M.S., P.G.


**Project Specialist** 

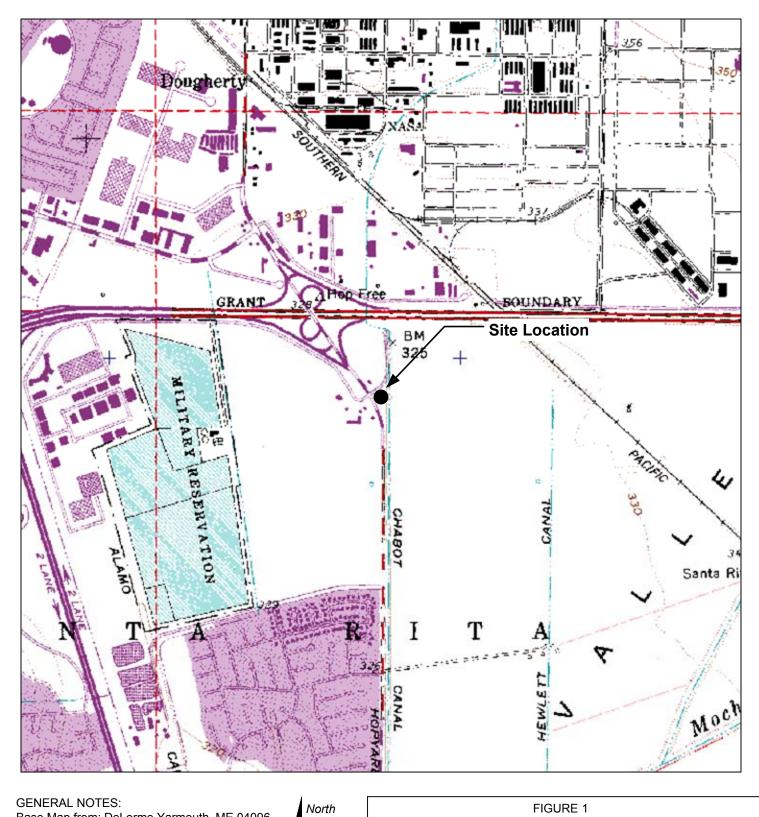
### **Attachments:**


Figure 1 – Site Location Map

Figure 2 – Site Plan with Proposed Monitoring Wells

cc: Denis Brown, Shell Oil Products US, Monte Rio
Matt Katen, Zone 7 Water District
Colleen Winey, Zone 7 Water Agency, Livermore
Carl Cox, C and J Cox Corporation, Pleasanton
Danielle Stefani, Livermore-Pleasanton Fire Department, Pleasanton







## FIGURE 1 SITE LOCATION MAP

# SHELL-BRANDED SERVICE STATION 5251 Hopyard Road Pleasanton, California

PROJECT NO.	DRAWN BY
SCA5251H1	V. F. 3/31/05
FILE NO.	PREPARED BY
	VF
REVISION NO.	REVIEWED BY



