### **RECEIVED**

By Alameda County Environmental Health at 2:25 pm, Oct 16, 2013

## **Atlantic Richfield Company**

**Chuck Carmel** 

Remediation Management Project Manager

PO Box 1257 San Ramon, CA 94583 Phone: (925) 275-3804 Fax: (925) 275-3815 E-Mail: chuck.carmel@bp.com

October 15, 2013

Re: Third Quarter 2013 Status Report

Atlantic Richfield Company Station #2162

15135 Hesperian Boulevard, San Leandro, California

ACEH Case #RO0000190

I declare that to the best of my knowledge at the present time, that the information and/or recommendations contained in the attached document are true and correct.

Submitted by,

**Chuck Carmel** 

Remediation Management Project Manager

Attachment





October 15, 2013

Project No. 06-88-620

Atlantic Richfield Company P.O. Box 1257 San Ramon, CA 94583 Submitted via ENFOS

Attn.: Mr. Chuck Carmel

Re: Third Quarter 2013 Status Report, Atlantic Richfield Company Station No. 2162,

15135 Hesperian Boulevard, San Leandro, California; ACEH Case #RO0000190

Dear Mr. Carmel:

Attached is the Third Quarter 2013 Status Report for Atlantic Richfield Company Station No. 2162 located at 15135 Hesperian Boulevard in San Leandro, California. This report presents a summary of current developments at the Site through the Third Quarter 2013.

Should you have questions regarding this submittal, please do not hesitate to contact us at (707)455-7290.

TIDWELL

CERTIFIED

Sincerely,

**BROADBENT & ASSOCIATES, INC.** 

Alejandra Hernandez

Project Geologist

Kristene Tidwell, P.G., CHG Senior Geologist

Enclosures

cc: Ms. Dilan Roe, P.E., Alameda County Environmental Health (submitted via ACEH ftp site) Electronic copy uploaded to GeoTracker

# THIRD QUARTER 2013 STATUS REPORT ARCO STATION No. 2162, SAN LEANDRO, CALIFORNIA

Broadbent & Associates, Inc. (Broadbent) is pleased to present this *Third Quarter 2013 Status Report* on behalf of Atlantic Richfield Company (a BP affiliated company) for ARCO Station No. 2162 located at 15135 Hesperian Boulevard in San Leandro, Alameda County, California. Quarterly reporting is being submitted to the Alameda County Environmental Health Services Agency (ACEH) consistent with their requirements under the legal authority of the California Regional Water Quality Control Board as codified by California Code of Regulations Title 23, Section 2652(d). A summary description of current developments regarding the site is provided below.

Facility Name / Address:

Client Project Manager / Title:

Broadbent Contact:

Broadbent Project No.:

Mr. Chuck Carmel / Remediation Management Project Manager

Ms. Kristene Tidwell, PG, CHG / 707-455-7290

O6-88-620

Primary Regulatory Agency / ID No.:

Current phase of project:

List of Acronyms / Abbreviations:

ARCO Station No. 2162 / 15135 Hesperian Boulevard, San Leandro

Mr. Chuck Carmel / Remediation Management Project Manager

Ms. Kristene Tidwell, PG, CHG / 707-455-7290

O6-88-620

ACEH, Case #RO0000190

Monitoring/Offsite Assessment

ACEH: Alameda County Environmental Health

ARCO: Atlantic Richfield Company
KFC: Kentucky Fried Chicken

#### **WORK PERFORMED THIS QUARTER (Third Quarter 2013):**

- 1. Submitted Second Quarter 2013 Monitoring Report on July 23, 2013.
- 2. Submitted Conceptual Site Model and Addendum to the Revised Work Plan on September 9, 2013
- 3. No environmental field work was conducted at ARCO Station No. 2162 during the Third Quarter 2012.

#### **WORK SCHEDULED FOR NEXT QUARTER (Fourth Quarter 2013):**

- 1. Submit *Third Quarter 2013 Status Report* (contained herein).
- 2. Conduct groundwater monitoring for Fourth Quarter 2013.
- 3. Implement Addendum to the Revised Work Plan upon ACEH approval.

#### **DISCUSSION:**

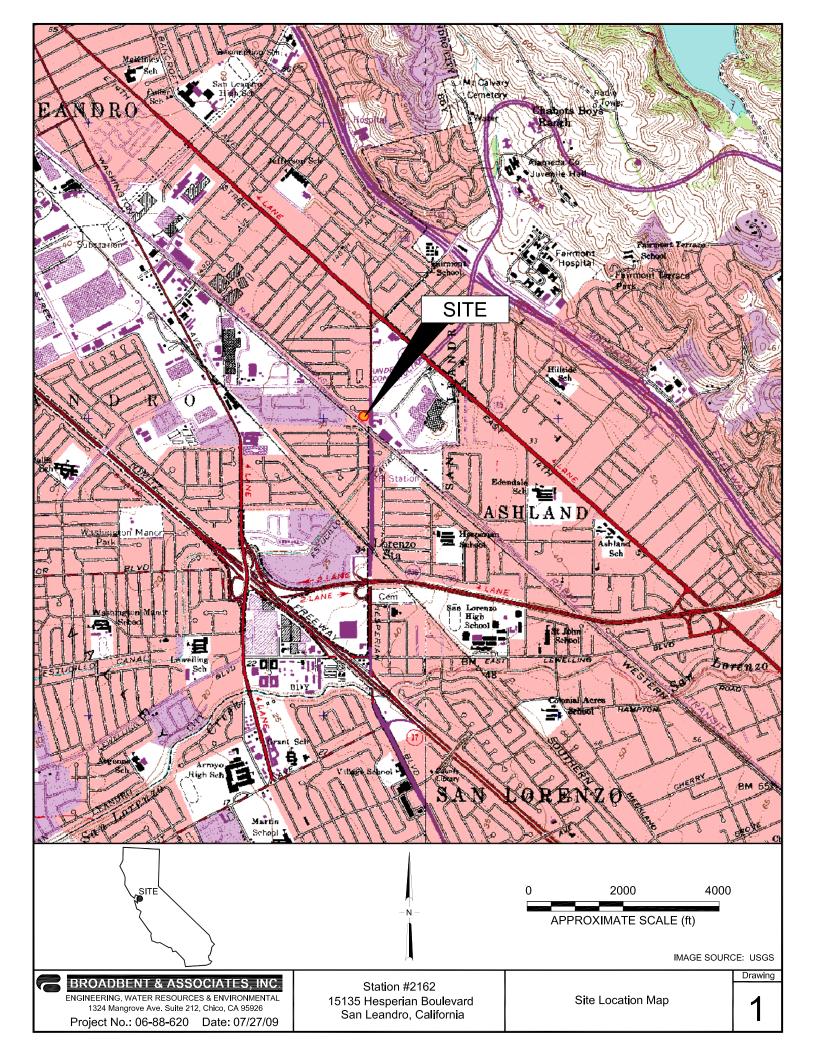
No groundwater monitoring and sampling work activities took place at ARCO Station No. 2162 during Third Quarter 2013. Groundwater monitoring and sampling activities will be conducted during the Fourth Quarter 2013. In accordance with the Broadbent *Revised Work Plan for Offsite Groundwater Investigation*, an offsite property access agreement has been secured for the adjacent parking lot of the neighboring KFC restaurant located at 15179 Hesperian Boulevard. A *Conceptual Site Model and Addendum to the Revised Work Plan* was submitted on September 9, 2013 and will be implemented upon concurrence from the ACEH. A Site Location Map is provided as Drawing 1. A Site Map with groundwater elevation contours for the Second Quarter 2013 is provided as Drawing 2. For reference, a sketch showing proposed soil boring locations is provided as Drawing 3.

#### **ATTACHMENTS:**

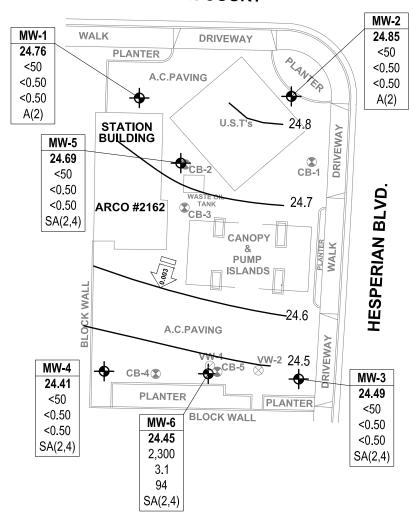
Drawing 1: Site Location Map

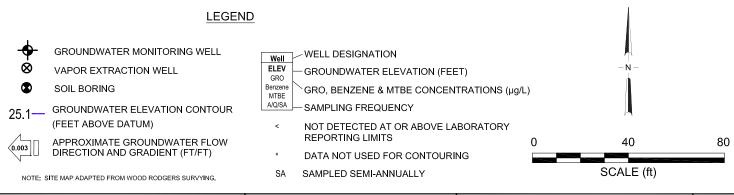
Drawing 2: Groundwater Elevation Contours and Analytical Summary Map June 13, 2013

Drawing 3: Site Map with Proposed Soil Boring Locations



#### **RUTH COURT**





BROADBENT
1324 Mangrove Ave., Suite 212
Chico, California 95926
Project No.: 06-88-620 Date: 1/11/2013

Station #2162 15135 Hesperian Boulevard San Leandro, California

Groundwater Elevation Contours and Analytical Summary Map June 13, 2013

