RECEIVED

By Alameda County Environmental Health at 3:05 pm, Sep 12, 2014

September 11, 2014

Ms. Karel Detterman Alameda County Environmental Health 1131 Harbor Bay Parkway, Suite 250 Alameda, California 94502

Subject:

Perjury Statement and Report Transmittal

1620-1640 Park Street (Parcel B) Alameda, California 94501 AEI Project No. 298931 ACEH RO#0000008

Dear Ms. Detterman:

I declare under penalty of perjury, that the information and/or recommendations contained in the attached report for the above-referenced site are true and correct to the best of my knowledge.

If you have any questions or need additional information, please do not hesitate to call me or Mr. Peter McIntyre at AEI Consultants, (925) 746-6004.

Sincerely,

John Buestad President

JB/pm

Attachment: AEI Consultants, Monitoring Well Abandonment Report

cc: Mr. Peter McIntyre, AEI Consultants, 2500 Camino Diablo, Walnut Creek, CA 94597



Environmental & Engineering Services

Tel: 925.746.6000 Fax: 925.746.6099

September 11, 2014

Alameda County Environmental Health Department Attn: Ms. Karel Detterman 1131 Harbor Bay Parkway, Suite 250 Alameda, CA 94502

Subject: Monitoring Well Abandonment Report

1630 Park Street, Parcel B Alameda, California AEI Project No. 298931 ACEH Fuel Leak Case No. RO0000008

Dear Ms. Detterman:

This *Monitoring Well Abandonment Report* has been prepared by AEI Consultants (AEI) on behalf of Foley Street Investments (FSI), developer of the subject site (See Figure 1 and Figure 2) for the Alameda County Environmental Health Department (ACEHD) to document the completed monitoring well abandonment activities for the subject site. The completed work was approved by the ACEHD in an electronic mail correspondence dated August 6, 2014 (Attachment A). This completed work included properly decommissioning the two remaining, offsite groundwater monitoring wells (MW-4 and MW-5).

Monitoring Point Abandonment Activities

Well destruction permits were obtained from the Alameda County Public Works Department (ACPWD); copies of the permits (permit numbers W2014-0720 through W2014-0721) are included as Attachment B. The existing Right of Way Permit (permit number EX11-0030) with the City of Alameda (City) was used for street closure activities (Appendix B). The ACPWD and City were notified of the planned schedule and approved the destruction schedule for the monitoring wells. The field work was performed under the direct supervision of AEI, decommissioning was conducted by Environmental Control Associates (California C57 license 695970), and the project was performed under the supervision of a California licensed Professional Geologist.

On August 12, 2014, the remaining off-site groundwater monitoring wells (MW-4 and MW-5) were destroyed by tremie grouting, as approved by the ACPWD. A total of two (2) wells were destroyed. Initially, the wells were filled with type I/II neat cement grout placed into the well through a tremie pipe. After grout was observed to fill the well, the well was then over-drilled to 5 feet below ground surface (bgs). The resulting borehole was then filled with neat cement grout. The asphalt was cut in a square surrounding the well box, and the well box was

AEI Project No. 298931 September 11, 2014 Page 2

removed. The remaining area was filled and capped with concrete dyed black to match surrounding conditions as required by the City, thus completing abandonment activities.

One drum of soil cuttings was generated during the destruction of the wells. The waste was removed by A&S Environmental Services on August 14, 2014 and a copy of the Bill of Lading is provided in Attachment C.

Per the request of the ACPWD, DWR Forms were prepared for each of the destroyed wells and original copies were sent to the ACPWD on August 14, 2014. The ACPWD will complete and finalize the DWR forms and issue to the DWR. The abandonment of these two monitoring wells represents the last item required for obtaining case closure, and no additional monitoring wells remain on or near the site associated with this fuel leak case. AEI looks forward to the final closure letter from the ACEHD.

If you have any questions regarding this report, please do not hesitate to contact the undersigned at (925) 746-6000.

Sincerely,

AEI Consultants

Jeremy Smith

Senior Project Manager

Peter McIntyre, PG Executive Vice President Principal Geologist

Figures

Figure 1: Site Plan

Attachments

Attachment A: Agency Correspondence

Attachment B: Permits

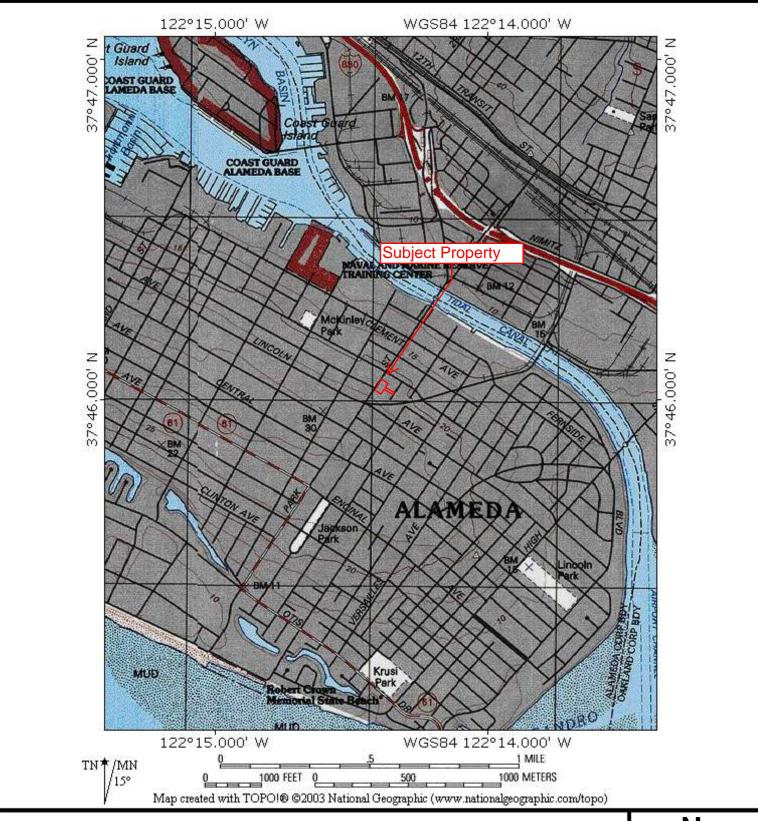
Attachment C: Drum Removal Documentation

Distribution

John Buestad, Foley Street Investments (electronic copy)
Karel Detterman, Alameda County Environmental Health Department (FTP Upload)
GeoTracker (Upload)

FIGURES





SITE LOCATION MAP

1600-1650 Park Street Alameda, California 94501

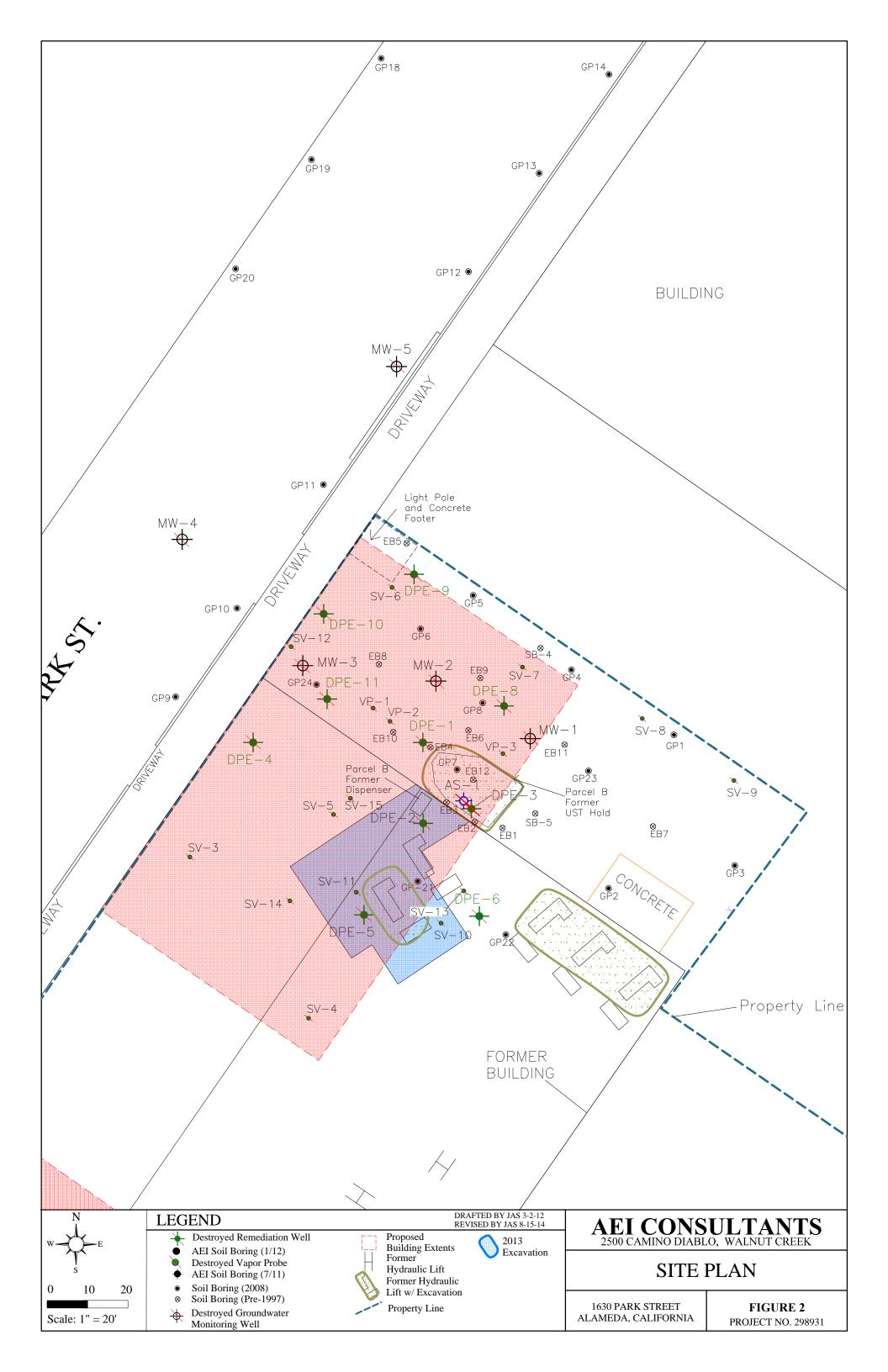


FIGURE 1

Project Number: 298931



Source: USGS



ATTACHMENT A AGENCY CORRESPONDENCE





Jeremy Smith < jasmith@aeiconsultants.com >

Fuel Leak Case No. RO0000008 and GeoTracker Global ID T0600100655, Good Chevrolet Parcel B, 1630 Park Street, Alameda, CA 94501

Chevrolet Parcel B, 1630 Park Street, Alameda, CA 94501	
Detterman, Karel, Env. Health < Karel. Detterman@acgov.org> To: John Buestad < john@buestad.com> Co: Jeremy Smith < jasmith@aeiconsultants.com>, "Roe, Dilan, Env. Health" < Dilan. F	Wed, Aug 6, 2014 at 10:04 AM
Hello John:	
The public comment period has ended for this site and ACEH did not receive a mentioned in our 5/29/2014 Directive Letter, well decommissioning and waste remove	=
TECHNICAL REPORT REQUEST	
Please upload the technical report requested below to the ACEH ftp site (Attention: State Resources Control Board's Geotracker website, in accordance with the spebelow, according to the following schedule:	· · · · · · · · · · · · · · · · · · ·
October 6, 2014 - Submit the Well Decommissioning Report	
File to be named: RO8_WELL_DCM_R_yyyy-mm-dd	
30 days after receipt of documentation of waste removal – ACEH to issue uniform documents are submitted	m closure letter if all required
Thank you,	

Karel Detterman, PG

Hazardous Materials Specialist

Alameda County Environmental Health

1131 Harbor Bay Parkway

Alameda, CA 94502

Direct: 510.567.6708

Fax: 510.337.9335

Email: karel.detterman@acgov.org

PDF copies of case files can be downloaded at:

http://www.acgov.org/aceh/lop/ust.htm



DIR_L_2014-05-29.pdf 142K

ATTACHMENT B PERMITS



Alameda County Public Works Agency - Water Resources Well Permit



399 Elmhurst Street Hayward, CA 94544-1395 Telephone: (510)670-6633 Fax:(510)782-1939

Application Approved on: 08/01/2014 By jamesy Permit Numbers: W2014-0720 to W2014-0721 Permits Valid from 08/11/2014 to 08/29/2014

Application Id: 1406662969631 City of Project Site:Alameda

Site Location: 1630 Park Street
Project Start Date: 08/11/2014 Completion Date:08/29/2014

Assigned Inspector: Contact Steve Miller at (510) 670-5517 or stevem@acpwa.org

Applicant: AEI Consultants - John Mark Pendleton Phone: 925-746-6000

2500 Camino Diablo, Walnut Creek, CA 94597

Property Owner: John Buestad 2533 Clement Ave, Alameda, CA 94501

Client: ** same as Property Owner **

Total Due: \$794.00
Receipt Number: WR2014-0310 Total Amount Paid: \$794.00

Payer Name: John Mark E Pendleton Paid By: VISA PAID IN FULL

Works Requesting Permits:

Well Destruction-Monitoring - 2 Wells

Driller: Environmental Control Associates - Lic #: 695970 - Method: OP Work Total: \$794.00

Specifications

Permit #	Issued Date	Expire Date	Owner Well	Hole Diam.	Casing Diam.	Seal Depth	Max. Depth	State Well #	Orig. Permit #	DWR #
W2014- 0720	08/01/2014	11/09/2014	MW-4	8.25 in.	2.00 in.	3.00 ft	20.00 ft	No Records	No Records	No Records
W2014- 0721	08/01/2014	11/09/2014	MW-5	8.25 in.	2.00 in.	3.00 ft	20.00 ft	No Records	No Records	No Records

Specific Work Permit Conditions

- 1. Drilling Permit(s) can be voided/ cancelled only in writing. It is the applicant's responsibility to notify Alameda County Public Works Agency, Water Resources Section in writing for an extension or to cancel the drilling permit application. No drilling permit application(s) shall be extended beyond ninety (90) days from the original start date. Applicants may not cancel a drilling permit application after the completion date of the permit issued has passed.
- 2. Prior to any drilling activities, it shall be the applicant's responsibility to contact and coordinate an Underground Service Alert (USA), obtain encroachment permit(s), excavation permit(s) or any other permits or agreements required for that Federal, State, County or City, and follow all City or County Ordinances. No work shall begin until all the permits and requirements have been approved or obtained. It shall also be the applicants responsibilities to provide to the Cities or to Alameda County an Traffic Safety Plan for any lane closures or detours planned. No work shall begin until all the permits and requirements have been approved or obtained.
- 3. Compliance with the well-sealing specifications shall not exempt the well-sealing contractor from complying with appropriate State reporting-requirements related to well construction or destruction (Sections 13750 through 13755 (Division 7, Chapter 10, Article 3) of the California Water Code). Contractor must complete State DWR Form 188 and mail original to the Alameda County Public Works Agency, Water Resources Section, within 60 days. Include permit number and site map.
- 4. Applicant shall submit the copies of the approved encroachment permit to this office within 60 days.
- 5. Permittee shall assume entire responsibility for all activities and uses under this permit and shall indemnify, defend

Alameda County Public Works Agency - Water Resources Well Permit

and save the Alameda County Public Works Agency, its officers, agents, and employees free and harmless from any and all expense, cost and liability in connection with or resulting from the exercise of this Permit including, but not limited to, property damage, personal injury and wrongful death.

- 6. Applicant shall contact assigned inspector listed on the top of the permit at least five (5) working days prior to starting, once the permit has been approved. Confirm the scheduled date(s) at least 24 hours prior to drilling.
- 7. Permittee, permittee's contractors, consultants or agents shall be responsible to assure that all material or waters generated during drilling, boring destruction, and/or other activities associated with this Permit will be safely handled, properly managed, and disposed of according to all applicable federal, state, and local statutes regulating such. In no case shall these materials and/or waters be allowed to enter, or potentially enter, on or off-site storm sewers, dry wells, or waterways or be allowed to move off the property where work is being completed.
- 8. Remove the Christy box or similar structure. Destroy wells MW-4 and MW-5 by overdrilling the upper 5ft. BGS & Tremie Grouting with Cement. After the seal has set, backfill the remaining hole with concrete or compacted material to match existing.
- 9. Copy of approved drilling permit must be on site at all times. Failure to present or show proof of the approved permit application on site shall result in a fine of \$500.00.



CITY OF ALAMEDA

2263 SANTA CLARA AVENUE, ROOM 190 ALAMEDA, CA 94501

(510) 747-6800 FAX (510) 747-6804

RIGHT OF WAY PERMIT: EX11-0030

Applicant Information

AEI CONSULTANTS

3210 OLD TUNNEL ROAD SUITE B

LAFAYETTE CA

925-283-6000

Contractor Information

AEI CONSULTANTS

3210 OLD TUNNEL ROAD SUITE B

LAFAYETTE CA

925-283-6000

Owner Information

GOOD CHEVROLET CORPORATION

1630 PARK ST

ALAMEDA CA 94501-2921

Project Information

Status: Issued

Type: Right-of-Way Permit

Category: NA

Sub-Type: NA

Parcel Number: 070-0191-035-01

Job Address: 1630 PARK ST

Applied: 06/07/2011

Finaled:

Issued: 06/21/2011

Expires:

Valuation: \$1,200.00

Work Description: EXCAVATE ~ GROUNDWATER WELL DEVELOPEMENT & MONITORING OF ONE WELL

ITEM#	FEE DESCRIPTION	ACCOUNT CODE	<u>UNITS</u>	FEE AMOUNT	PAID
1160	Business License Fee	HOLD BL	77	\$77.00	\$77.00
250	Filing Fee	481003-37450 (1050)	1	\$43.00	\$43.00
2999	Technology Fee	481003-33063 (1051)	1	\$5.10	\$5.10
620	Records Management Fee	482001-37900 (6210)	2	\$7.70	\$7.70
839	Excavation Permit Inspection Fee - Point Repair - Each Location	4210-37190 (6321)	1	\$59.00	\$59.00
901	Deposit - Public Works	001-22531 (6209)	500	\$500.00	\$500.00
965	Community Planning Fee	481005-33064 (8765)	1	\$3.60	\$3.60
			TOTALS:	\$695.40	\$695.40

RECEIPT# 470597 Cashier: LFOYE	PAYMENT METHOD Check	<u>CHECK #</u> 1120	PAYOR: BRYAN CAMPBELL	RECEIPT DATE 06/07/2011	RECEIPT AMOUNT \$695.40
				Total Payments:	\$695.40
				Balance Due:	\$0.00



CITY OF ALAMEDA

2263 SANTA CLARA AVENUE, ROOM 190 ALAMEDA, CA 94501

(510) 747-6800 FAX (510) 747-6804

** See application for additional requirements **

INSPECTIONS	(510) 747-7930
Note: All construction within the public right of way must have barricades with flashers for night time protection	
This is to certify that the above work has been completed to my satisfaction and approval.	
Date Inspector	



City of Alameda 2263 Santa Clara Avenue, Room 190 Alameda, CA 94501 (510) 747-6800

Submit in Duplicate

RIGHT-OF-WAY PERMIT APPLICATION SERVICE NUMBER DATE June 2, Application is hereby made to occupy or perform work in the public right-of-way on the northwest side of Ave./ NB Park Street northwest St. Of Good Cheverolet at 1630 Park Street House 1630 Park Street Owner Good Cheverolet Corporation No. For the purpose of groundwater well development and monitoring of one well (MW-4) Name of Bryan Campbell 2500 Camino Diablo Applicant San Ramon, CA Address Contractor's City Business 654919 Class A Haz License No. License No. INDICATE LOCATION BELOW OR ATTACH SEPARATE SHEET SHOWING LOCATION PLEASE NOTE THE FOLLOWING: Urban runoff program requires that no contaminants, including dirt, enter the storm drain system. Contractor is required to protect inlets. Failure to comply is subject to \$200/day fine. 2. 48 hour advance notice is required for inspection. Contact: Engineering Division, Construction Inspection office 749-5840. Required Inspections: Trenching, backfill, concrete, traffic/pedestrian detours, urban runoff, final inspection. Failure to obtain inspection prior to work may result in rejection of said work. All striping, painted graphics and pavement markers damaged or destroyed by street excavation work must be restored by the 3 permittee. All construction within the Public Right-of-Way must have barricades with flashers for night-time protection. 4. 5. All work involved is to be done in accordance with standard City of Alameda specifications and City of Alameda practices, all to the satisfaction of the City Engineer. Standard details are attached. Inspection charges shall be paid to the City monthly. Processing time for routine permits is 5 days. Permits requiring extensive research may require up to 15 days. 6. FAILURE TO OBTAIN INSPECTIONS PRIOR TO COMPLETION OF WORK IS SUBJECT TO ADDITIONAL INSPECTION 7. COSTS AT A RATE OF \$32.70 PER HOUR. Acceptance of this permit constitutes acceptance of the conditions included. APPLICANT SIGNATURE SPECIAL CONDITIONS JUN 0.7 2011 NO OPEN TRENCH CUTTING STATE PERMIT REQUIRED ADDITIONAL SETS OF PLANS AND SPECIFICATIONS TO THE ENGINEERING DIVISION PRIOR TO CONSTRUCTION OF SETS OTHER RECEIVED DATE APPROVED DATE SIGNED **ISSUED DATE** SIGNED

Applicant: Please check work to be performed

_	WORK PERFORMED	STANDARDS AND DETAILS	Inspection Required	Estimated Inspection Time (# of Hrs)	Fee per Hour
	SAW CUTTING	Urban Runoff controls including sandbagging inlets and either vacuum OR street sweeping	. Daily		\$33.80
X	LANE CLOSURE	Contractor must provide detour plan prior to closure and include signage, cones, lighted barricades to Engineering Office. If parking lane is obstructed by work, contractor	. After placing detour controls . At removal of detour controls		\$33.80
		must PURCHASE "No Parking, Tow-away Signs" and post 48 hours in advance.	¥); s	
*	STREET DETOUR	. After placing detour controls . At removal of		\$16.35	
		If parking lane is obstructed by work, contractor must PURCHASE "No Parking, Tow-away Signs" and post 48 hours in advance.	detour controls		
	SIDEWALK CLOSURE/ DETOUR	Contractor must provide property signage, cones, lighted barricades to the nearest crosswalk.	. After placing detour controls At removal of detour controls	100 M 100 M	\$16.35
	TRENCHING	Standard Detail 2930, Case 22 Trenches must be plated and if in travel lane, must be filleted. Plates cannot remain for more than 5 days; cutback is required after 5 days	. Once plates are in place.		\$33.80
	BACK FILL	City requires 90% minimum compaction under sidewalks; and 95% minimum compaction under streets and driveways and curbs and gutters.	. Completion of backfill compaction.		\$33.80
		Contractor must provide compaction testing results from an accredited lab prior to covering work.			
	CONCRETE WORK	Standard Details 6297, Case 24 Form work and Pour.	. Form work . Approval of mix design		\$38.05
	FINAL INSPECTION	Clean-up of all Right-of-Way; repair of all damages.	At completion of work		\$33.80
	INSPEC	CTION FEE TOTAL \$			42

Inspection must be scheduled at least <u>48-hours in advance</u>. To schedule an inspection call (510) 749-5480.

JUN 07 2011

G:\CENPERM:B\\FORMS\EXCAV:FRM

CITY OF ALAMEDA INDEMNITY AND HOLD HARMLESS AGREEMENT

whose address is	2500	Camino	Diablo	, Waln	ut	Creek,	CA	
(hereinafter "Inde	mnitor")	inconside	eration of					
Groundwate	r well	devel	opment	and mo	nit	toring	at	

agrees to the following terms and conditions:

1630 Park Street in Alameda, CA

AEI Consultants

Indemnitor shall defend, indemnify and hold harmless the City of Alameda, its City Council, Boards and Commissions, officers and employees from and against any and all loss, damages, liability, claims, suits, costs and expenses whatsoever, including reasonable attorney's fees, regardless of the merit of outcome of any such claim or suit arising from or in any manner connected to the services or work conducted or performed pursuant to this Agreement.

Indemnitor shall defend, indemnify and hold harmless the City of Alameda, its City Council, Boards and Commissions, officers and employees from and against any and all loss, damages, liability claims, suits, costs and expenses whatsoever, including reasonable attorney's fees, accruing or resulting to any and all persons, firms, or corporations furnishing or supplying work, services, materials, equipment or supplies arising from or in any manner connected to the services or work conducted or performed pursuant to this Agreement.

By the signature below, Indemnitor agrees that it has read this Indemnity and Hold Harmless Agreement and accepts and agrees to each and every term and condition herein.

JUN 07 2011

INDEMNITOR:

Signature

Print Name

DATED 6 2011

Applicant Notice - Right of Way Permits

In the past two years, the City has experienced a dramatic increase in the number of companies seeking permits to install telecommunications-related facilities in the rights-of-way, resulting in a proliferation of street cuts and the installation of associated equipment, which, among other things, have had an adverse impact on the life and quality of the rights-of-way within the City.

As a result, the City is currently re-evaluating its current right-of-way management policies, and is in the process of preparing a revised, comprehensive ordinance that will establish and/or reinforce policies and procedures designed to enable the City to more effectively manage and control its rights-of-ways.

The City does not wish to hold-up new permit applications during this process, thus, the City has decided not to issue a blanket moratorium on new street-cut permits at this time. However, effective immediately, each new street cut permit issued shall be contain the following condition:

By accepting this permit, the holder warrants and agrees that it shall comply with each and every provision of the right-of-way management ordinance that the City is currently preparing. The permit-holder further acknowledges and agrees that compliance with the provisions of the future right-of-way management ordinance is a condition to the continued effectiveness of the permit. Nothing herein is intended to prevent the permit-holder from claiming that a particular provision of the ordinance is prohibited by applicable law, provided that by accepting this permit, the permit-holder agrees that in the event that it raises such a claim, it will nevertheless comply with the subject ordinance provision unless and until permit-holder has been released from the obligation to comply by the City or by a court of competent jurisdiction.

This condition shall be attached to and become a part of each new street-cut permit issued by the City, with the exception of permits for maintenance and/or repair requested by our existing franchised cable providers and the other utilities maintaining or repairing their existing facilities.

I have read the above and ackn	owledge the condition to the Permit	NoREGENTED
Company: AET Car	is altar	JUN 0 7 2011
Authorized Agent:	7-17-13	PERMIT CENTER ALAMEDA, CA 54501
Bry on Campbell Print Name	Signature	<u> </u>



CERTIFICATE OF LIABILITY INSURANCE

DATE (MM/DD/YYYY) 06/07/2011

THIS CERTIFICATE IS ISSUED AS A MATTER OF INFORMATION ONLY AND CONFERS NO RIGHTS UPON THE CERTIFICATE HOLDER. THIS CERTIFICATE DOES NOT AFFIRMATIVELY OR NEGATIVELY AMEND, EXTEND OR ALTER THE COVERAGE AFFORDED BY THE POLICIES BELOW. THIS CERTIFICATE OF INSURANCE DOES NOT CONSTITUTE A CONTRACT BETWEEN THE ISSUING INSURER(S), AUTHORIZED REPRESENTATIVE OR PRODUCER, AND THE CERTIFICATE HOLDER.

IMPORTANT: If the certificate holder is an ADDITIONAL INSURED, the policy(les) must be endorsed. If SUBROGATION IS WAIVED

1	he te	erms and conditions of the policy	y, cei	tain	policies may require an	endors	ement. A sta	tement on t	nis certificate does not d	onfer i	rights to the		
_	ODUC		136111		30-773-3800	CONT	ACT						
Arthur J. Gallagher Risk Management Services, Inc.						CONTACT NAME: PHONE (A/C, No, Ext): (A/C, No, Ext):							
Two Pierce Place						E-MAIL ADDRESS: Diane_Bond@AJG.com							
Ιt	asca	, IL 60143				PROD	UCER OMER ID#:						
		TO THE THE PROPERTY OF THE PRO					INS	SURER(S) AFFO	RDING COVERAGE		NAIC#		
1000000	URED	vironmental , Inc. dba AEI		4	LL_	INSUR	ERA: CHARTI	S SPECIAL	TY INS CO		26883		
			. Coi	ısuı	cancs	INSUR	ERB:	- 4-4-					
25	00 C	amino Diablo				INSUR	ER C:				100000		
Wa:	lnut	Creek, CA 94597-3998				INSUR	ERD:						
						INSUR	ERE:		****		1977.50		
<u>_</u>	\\r_F	14050				INSUR	ERF:						
					E NUMBER: 21637094	VE DE			REVISION NUMBER:				
 E	ERT EXCL	S TO CERTIFY THAT THE POLICIES ATED. NOTWITHSTANDING ANY RI FICATE MAY BE ISSUED OR MAY USIONS AND CONDITIONS OF SUCH	PER POL	REME Tain.	ENT, TERM OR CONDITION THE INSURANCE AFFORD LIMITS SHOWN MAY HAVE	OF AN	IY CONTRACT THE POLICIE REDUCED BY	OR OTHER S DESCRIBE PAID CLAIMS	DOCUMENT WITH RESPE	CT TO	WHICH THIS		
INSF	1000000	TYPE OF INSURANCE		WVD	POLICY NUMBER		POLICY EFF (MM/DD/YYYY)		LIMIT	s			
A	500.00	VERAL LIABILITY		ľ	PROP13309619		11/02/10	11/02/11	1 E IOI I COOCITI LEIVOE	\$ 1,0	00,000		
	X	COMMERCIAL GENERAL LIABILITY							DAMAGE TO RENTED PREMISES (Ea occurrence)	\$ 300	,000		
	x	CLAIMS-MADE X OCCUR							MED EXP (Any one person)	\$ 25,	000		
	x	Pollution Liability							PERSONAL & ADV INJURY	\$ 1,0	00,000		
									GENERAL AGGREGATE	\$ 2,0	00,000		
	GE	POLICY X PRO-							PRODUCTS - COMP/OP AGG		00,000		
	AUT	POLICY JECT LOC	-	-					COMPINED CINIOLE LIMIT	\$			
	-	ANY AUTO							COMBINED SINGLE LIMIT (Ea accident)	\$			
		ALL OWNED AUTOS							BODILY INJURY (Per person)	\$			
		SCHEDULED AUTOS							BODILY INJURY (Per accident)	s			
		HIRED AUTOS							PROPERTY DAMAGE (Per accident)	\$			
		NON-OWNED AUTOS			T 4			b l	(For addition)	s	1,414		
	1983 - 1987 E									\$			
A		UMBRELLA LIAB X OCCUR			PROU13309626		11/02/10	11/02/11	EACH OCCURRENCE	\$ 10,0	000,000		
	x	EXCESS LIAB CLAIMS-MADE	1	-	φį.				AGGREGATE	10 29 10	000,000		
		DEDUCTIBLE		(6.)						\$			
		RETENTION \$								s			
		RKERS COMPENSATION EMPLOYERS' LIABILITY				3			WC STATU- OTH-				
	ANY	PROPRIETOR/PARTNER/EXECUTIVE	N/A		D				E.L. EACH ACCIDENT	s			
	(Mai	ICER/MEMBER EXCLUDED?	117.6						E.L. DISEASE - EA EMPLOYEE	\$			
	DÉS	s, describe under CRIPTION OF OPERATIONS below							E.L. DISEASE - POLICY LIMIT	\$	***************************************		
A		fessional Liability d Coverage			PROP13309619 PROP13309619		11/02/10 11/02/10	11/02/11 11/02/11	Limit : Limit :	1,000	,000 ,000		
DES	CRIPT	ION OF OPERATIONS / LOCATIONS / VEHIC	LES (A	ttach	ACORD 101, Additional Remarks	Schedule	, if more space is	required)	form from the second				
Cit	y o: elv	f Alameda, its council, Of with respect to to Genera.	fice	rs, abil	Employees, Voluntee:	rs, Bo	ards and C	ommission:	s are shown as Addi	tional	Insureds		
wor	k p	erformed by the named insur	red.		ruj coverage as evi	iencec	nerem as	redurred	by written contrac	c with	respect t		
									JUN 07	2011			
											نـ		
CE	PTIE	ICATE HOLDER		-		CANC	TI LATION		PERMIT DE				
UL	X I II	ICATE HOLDER				CANC	ELLATION		ALAMEDA, C.	4, 65.4	501		
	-	Alameda				THE	EXPIRATION	DATE THE	ESCRIBED POLICIES BE CA REOF, NOTICE WILL B Y PROVISIONS.				
226	3 Sa	nta Clara				AUTHOR	RIZED REPRESEN	ITATIVE					
Ala	meda	, CA 94501		U.	SA				more & Balloyher				
								GAP.	The Thinks				

ENDORSEMENT NO. 12

This endorsement, effective 12:01 AM, November 2, 2010

Forms a part of Policy No: PROP 13309619

Issued to: ALL ENVIRONMENTAL, INC.

By: CHARTIS SPECIALTY INSURANCE COMPANY

THIS ENDORSEMENT CHANGES THE POLICY. PLEASE READ IT CAREFULLY.

ADDITIONAL INSURED ENDORSEMENT COVERAGE A, B AND C

This endorsement modifies insurance provided under the following:

COMMERCIAL GENERAL LIABILITY AND PROFESSIONAL LIABILITY POLICY

SCHEDULE

Name of Person or Organization:
BLANKET AS REQUIRED BY WRITTEN CONTRACT OR AGREEMENT

(If no entry appears above, information required to complete this endorsement will be shown in the Declarations as applicable to this endorsement)

It is hereby agreed that Section II of the policy, WHO IS AN INSURED is amended to include as an insured the person or organization shown in the schedule above as respects Insuring Agreements A, B and C, but only with respect to liability arising out of your ongoing operations performed by you or on your behalf for that insured. Coverage is not afforded for the additional insured's own liability, which arises solely out of its acts or omissions.

The entities scheduled above are covered under this Policy only for limits of liability up to but not exceeding the amount required by the written contract with the insured and subject to the limits of liability of this Policy.

All other terms, conditions, and exclusions shall remain the same.

a. Angelone

JUN 0 / ZUII

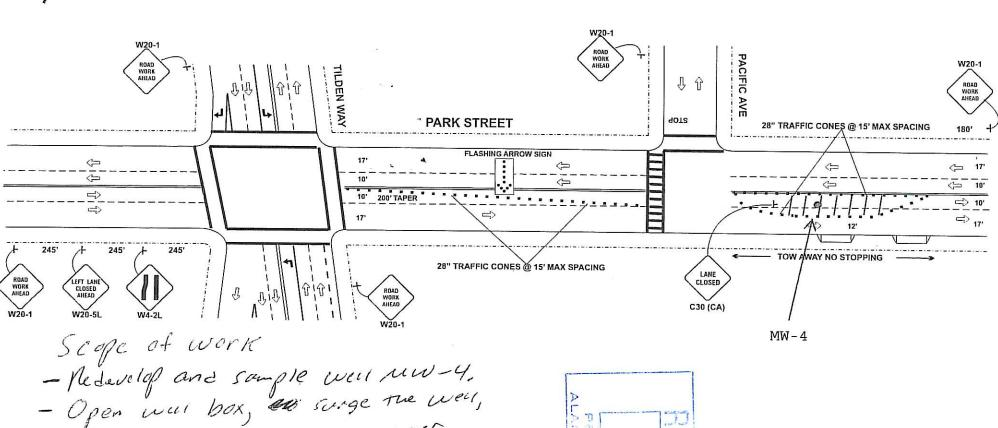
AUTHORIZED REPRESENTATIVE or countersignature (in states where applicable)

78025 (5/01) CI1456

PAGE 1 OF 1

TRAFFIC CONTROL PLAN - 1630 PARK STREET, ALAMEDA (MW-4)





Scape of work

- Nedevelop and sample well new-4.

- Open wal box, ex surge the well,

and sample the ground water
- Close and both the well box.



PREPARED BY: ROBERT SCULLY HIGHWAY TECHNOLOGIES, INC. 1277 OLD BAYSHORE HWY. SAN JOSE CA. 95112 (408) 295-8210 (408) 998-5939 FAX C-31 C-32 CONTRACTORS LIC. 796782

APPENDIX C DRUM REMOVAL DOCUMENTATION



A&S Environmental Services P.O. Box 186 LaGrange, CA 95329 (209) 538-0886 / Fax (209) 538-2498 EPA# CAR000176537

For Service 800-760-0019

Bill of Lading/Invoice

23861

Data 8-14-14

							L	ate_()	
JOB LOCATION			BILLING INFORMAT	ION				4544150	
NAME AEI			NAME						CHECK D
ADDRESS 1630	Park of		ADDRESS			E		CONTACT	
CITY Alamei	STATE ZIP	СО	CITY	STAT	TE :	ZIP C	O	PO# 6	41511
PHONE NO. (925 746-600	, , ,		PHONE NO.	PRO	FILE NO.			CUSTOM	ER EPA ID NO.
									2
PRODUCT		CODE	MANIFEST NUMBER	QUAN	NTITY	UNITS		RICE For Time O	AMOUNT f Service Only)
Used oil, Non-RCRA Haz	ardous Waste, Liquid	CA 221				Gal			150
Used Automotive Antifree Waste, Liquid	ze, Non-RCRA Hazardous	CA 134				Gal	200100100100		4
Non-RCRA Hazardous Wa Used Oil & Water	aste Liquid	CA 221				Gal			
Oil & Water, Non-RCRA	Hazardous Waste Liquid	CA 223				Gal			
Empty Drum Delivery						Drum			
Empty Drum Pick Up				0	W-200-200-0-0-0-0-0-0-0-0-0-0-0-0-0-0-0-	Drum			TI TI
Drained Used Oil Filters						Drum			
Labor						Hours			
Waste Flammable Liquid	Gas	CA 133				Gal			
Non-RCRA Hazardous Wa	aste Solid	CA 352			10-04				327
Waste Tires						Each			
Waste Flammable Liquid I	Paint	CA 331				Gal			·
Other:	Soil				1	Dam	, '	80-	180-
Other:								~	7 00
Other:									
Other:									
Other:				1					
Tax									
TEST	PASS 🗆	E	AIL PPM		Test		W. 186- XV. 187	+1	1
☐ Collection Station ☐ Government Source ☐ Marine Source	☐ Agriculture Source ☐ Industrial Source	Hazard	Environmental Services as dous waste may use anothe our waste to a designated f	r licensed		to	TO] HAI	TAL RGES	\$180
DESIGNATED TSDF: □ EVERGREEN ENVIRONMENTAL • 80 Smith Avenue • Newmark, CA • CAD982413262 • (800) 972-5284 □ RAMOS ENVIRONMENTAL • 151S. River Road • W. Sacramento, CA 95691 • CAD044003556 • (916) 371-5747 □ RIVERBANK OIL TRANSFER • 5300 Claus Road • Riverbank, CA 95367 • CAL000190816 • (209) 863-8181 □ BEST ENVIRONMENTAL • 2430 Almond Drive • Silver Springs, NV 89429 • NVD982358483 • (775) 577-9001 □ ALTERNATE FACILITY □ ALTERNATE FACILITY									

This is to certify that the above named articles are properly classified, described, pack- A service charge of 1 1/2% per month shall be charged on all past due accounts. Collections aged, marked and labeled, and are in proper condition for transportation, according to the applicable regulations of the Department of Transportation.

costs, including attorney's fees, will be added to past due accounts placed for collections. I HEREBY CERTIFY THAT I HAVE NOT MIXED THIS WASTE WITH ANY OTHER I HEREBY CERTIFY THAT I HAVE NOT MIXED THIS WASTE WITH ANY OTHER WASTE, THAT THE TOTAL HALIDES ARE LESS THAN 1000 P.P.M.; AND THAT THE WASTE DOES NOT CONTAIN ANY PCB'S.

DRIVER SIGNATURE